

# ROCKWALL CITY COUNCIL REGULAR MEETING Monday, November 07, 2022 - 5:00 PM City Hall Council Chambers - 385 Goliad St., Rockwall, TX 75087

- I. Call Public Meeting to Order
- II. Executive Session.

The City of Rockwall City Council will Recess into Executive Session to discuss the following matter as authorized by Chapter 551 of the Texas Government Code:

- Discussion regarding appointments to city regulatory boards, commissions, and committees specifically the Rockwall Economic Development Corporation (REDC) - pursuant to Section 551.074 (Personnel Matters)
- 2. Discussion regarding Economic Development prospects, projects, and/or incentives pursuant to Section 551.087 (Economic Development)
- III. Adjourn Executive Session
- IV. Reconvene Public Meeting (6:00 P.M.)
- V. Invocation and Pledge of Allegiance Councilmember Macalik
- VI. Proclamations / Awards / Recognitions
  - 1. Rockwall's American Flag Dedication Celebration Day
- VII. Open Forum

This is a time for anyone to address the Council and public on any topic not already listed on the agenda or set for a public hearing. Per Council policy, public comments should be limited to three minutes out of respect for other citizens' time. If you have a topic that warrants longer time, please contact the City Secretary at kteague@rockwall.com to be placed on the Agenda during the "Appointment Items" portion of the meeting. This will allow your topic to be provided sufficient time for discussion and will permit proper notice to be given to the public. On topics raised during Open Forum, please know Council is not permitted to respond to your comments during the meeting since the topic has not been specifically listed on the agenda (the Texas Open Meetings Act requires that topics of discussion/deliberation be posted on an agenda not less than 72 hours in advance of the Council meeting). This, in part, is so that other citizens who may have the same concern may also be involved in the discussion.

- VIII. Take any Action as a Result of Executive Session
  - IX. Consent Agenda

These agenda items are routine/administrative in nature, have previously been discussed at a prior City Council meeting, and/or they do not warrant Council deliberation. If you would like to discuss one of these items, please let the City Secretary know before the meeting starts so that you may speak during "Open Forum."

- **1.** Consider approval of the minutes from the October 17, 2022 regular city council meeting, and take any action necessary.
- 2. **Z2022-044** Consider approval of an **ordinance** for a <u>Text Amendment</u> to Article 02, <u>Development Review Authority</u>, of the Unified Development Code (UDC) [Ordinance No. 20-02] and Article III, <u>Boards</u>, <u>Commissions</u>, <u>Committees</u>, of Chapter 2, <u>Administration</u>, of the Municipal Code of Ordinances, and take any action necessary (2nd Reading).
- **3. Z2022-046** Consider approval of an **ordinance** for a <u>Text Amendment</u> to Article 04, <u>Permissible Uses</u>, of the Unified Development Code (UDC) [Ordinance No. 20-02], and take any action necessary (2nd Reading).

- 4. P2022-051 Consider a request by Sam Carroll of Carroll Consulting Group, Inc. on behalf of Erick Cruz Mendoza for the approval of a *Einal Plat* for Lot 1, Block G, Lake Rockwall Estates East Addition being a 0.1652-acre parcel of land identified as Lot 873-A of Rockwall Lake Estates #2 Addition, City of Rockwall, Rockwall County, Texas, zoned Planned Development District 75 (PD-75) for Single-Family 7 (SF-7) District land uses, addressed as 481 Blanche Drive, and take any action necessary.
- 5. P2022-052 Consider a request by Keaton Mai of the Dimension Group on behalf of Justin Webb of Rockwall 205 Investors, LLC and Michael Hampton of 549 Crossing, LP for the approval of a Final Plat for Lots 1-14, Block A, Creekside Commons being a 34.484-acre tract of land identified as Tracts 17-5 of the W. W. Ford Survey, Abstract No. 80, City of Rockwall, Rockwall County, Texas, zoned Commercial (C) District, situated within the SH-205 Overlay (SH-205 OV) District, generally located at east of the intersection of S. Goliad Street [SH-205] and S. FM-549, and take any action necessary.
- 6. P2022-053 Consider a request by Humberto Johnson, Jr. of the Skorburg Company on behalf of Larry Hance of R & R Investments for the approval of a <u>Master Plat</u> for the Quail Hollow Subdivision consisting of 250 single-family residential lots on a 85.63-acre tract of land identified as Tracts 2-01, 2-04, 2-05 & 2-06 of the P. B. Harrison Survey, Abstract No. 97, City of Rockwall, Rockwall County, Texas, zoned Planned Development District 96 (PD-96) for Single-Family 10 (SF-10) District land uses, situated within the SH-205 By-Pass Overlay (SH-205 BY OV) District, generally located at the southeast corner of the intersection of Hays Road and John King Boulevard, and take any action necessary.
- 7. P2022-054 Consider a request by Bowen Hendrix of DuWest Realty, LLC for the approval of a *Einal Plat* for Lots 1-3, Block A, DuWest Addition being an 8.684-acre tract of land identified as Tract 3-10 of the S. King Survey, Abstract No. 131, City of Rockwall, Rockwall County, Texas, zoned Planned Development District 70 (PD-70) for limited General Retail (GR) District land uses, situated within the North SH-205 Overlay (N. SH-205 OV) District, located on the eastside of N. Goliad Street [SH-205] north of the intersection of Quail Run Road and N. Goliad Street [SH-205], and take any action necessary.
- **8.** Consider approving and authorizing the City Manager to execute a contract with B&B Concrete Sawing for emergency culvert repairs at Emerald Bay Park in the amount of \$27,500 to be funded by General Fund Reserves, and take an action necessary.
- **9.** Consider authorizing the City Manager to execute a professional engineering services contract and associated purchase orders with Parkhill to perform professional engineering services for a 4-acre park development over a closed TCEQ landfill at 219 Cornelius Rd, in an amount not to exceed \$37,000.00 to be funded by the Recreation Development Fund, and take any action necessary.
- 10. Consider awarding a contract to C and M Steel Services and authorize the City Manager to execute said contract for the design build of a new Parks Department Building at the city's Service Center in the amount of \$106,244.75 to be funded by the Parks Operations Budget, and take any action necessary.
- **11.** Consider approval of joining multiple cooperative purchasing programs and authorizing the City Manager to execute associated agreements, and take any action necessary.
- 12. Consider approving contract renewals for concrete and asphalt pavement repairs and maintenance and authorizing the City Manager to execute associated purchase orders to multiple vendors for a total of \$2,067,000 to be funded by the Streets & Drainage Operating Budget, and take any action necessary.
- 13. Consider awarding a bid to Wilson Bauhaus Interiors and authorizing the City Manager to execute associated purchase orders in the amount of \$88,064.85 for new office furniture at Police Department South, Rockwall City Hall, and The Center to be funded by the Police Criminal Investigations Budget and the Internal Operations Department budget, and take any action necessary.

#### X. Public Hearing Items

If you would like to speak regarding an item listed below, please turn in a (yellow) "Request to Address City Council" form to the City Secretary either before the meeting or as you approach the podium. The Mayor or Mayor Pro Tem will call upon you to come forth at the proper time. Please limit your comments to no more than three minutes.

Hold a public hearing to receive public comments on a Texas Enterprise Zone Application pursuant
to the Texas Enterprise Zone Act, for the following project: Channell Commercial Corporation
located at 1700 Justin Road, Rockwall, TX 75087 as a Texas Enterprise Zone Project to the Office of
the Governor Economic Development and Tourism and to also receive public comment on
proposed ordinance.

#### XI. Action Items

If your comments are regarding an agenda item below, you are asked to come forth and do so during the 'Open Forum' portion of the meeting (please limit to 3 minutes or less). Please turn in a (yellow) 'Request to Address City Council' form to the City Secretary either before the meeting or as you approach the podium.

- 1. Z2022-045 Discuss and consider a request by Tony Trammel for the approval of an ordinance for a Specific Use Permit (SUP) allowing Solar Panels exceeding 1,000 SF of coverage on a residential home situated on a 0.1947-acre parcel of land identified as Lot 20, Block D, Lynden Park Estates Subdivision, Phase 3, City of Rockwall, Rockwall County, Texas, zoned Planned Development District 17 (PD-17) for Single Family 7 (SF-7) District land uses, addressed as 125 Lanshire Drive, and take any action necessary (2nd Reading).
- 2. Discuss and consider an **ordinance** regarding City of Rockwall's participation in the Texas Enterprise Zone Program for the following project: Channell Commercial Corporation located at 1700 Justin Road, Rockwall, TX 75087 as a Texas Enterprise Zone Project to the Office of the Governor Economic Development and Tourism, and take any action necessary. (1st reading)
- **3.** Discuss and consider an **ordinance** amending Chapter 12, Article XII, Section 12 by amending Section 12-1250 through 12-1253 of the Code of Ordinances regarding regulation of non-emergency ambulance services in the City, and take any action necessary **(1st reading).**
- **4.** Discuss and consider an appointment to the city's ART Commission to fill a vacant seat, and take any action necessary.
- XII. City Manager's Report, Departmental Reports and related discussions pertaining to current city activities, upcoming meetings, future legislative activities, and other related matters.
  - 1. Building Inspections Department Monthly Report September 2022
  - 2. Police Department Monthly Report September 2022
  - 3. Parks & Rec. Department Monthly Report September 2022
  - 4. Sales Tax Historical Comparison
  - **5.** Water Consumption Historical Statistics

#### XIII. Executive Session.

The City of Rockwall City Council will Recess into Executive Session to discuss the following matter as authorized by Chapter 551 of the Texas Government Code:

- 1. Discussion regarding appointments to city regulatory boards, commissions, and committees specifically the Rockwall Economic Development Corporation (REDC) pursuant to Section 551.074 (Personnel Matters)
- 2. Discussion regarding Economic Development prospects, projects, and/or incentives pursuant to Section 551.087 (Economic Development)

#### XIV. Reconvene Public Meeting & Take Any Action as Result of Executive Session

#### XV. Adjournment

This facility is wheelchair accessible and accessible parking spaces are available. Request for accommodations or interpretive services must be made 48 hours prior to this meeting. Please contact the City Secretary's Office at (972) 771-7700 or FAX (972) 771-7727 for further information.

, , ,	nto executive session at any time to discuss any of the matters listed on $551.071$ (Consultation with Attorney) ¶ 551.072 (Deliberations about promic Development)
I, Kristy Teague, City Secretary for the City of Rockwall, Texas, do hereby certify that this Agenda was posted at City Hall, in a plate readily accessible to the general public at all times, on the 4th day of Nov., 2022 at 4:00 p.m. and remained so posted for at least continuous hours preceding the scheduled time of said meeting.	
Kristy Teague, City Secretary or Margaret Delaney, Asst. to the City Sect.	Date Removed



*Officeas*, in December 2016 Rockwall Councilmember Bennie Daniels and Rockwall resident, David Cutcomb, discussed the possibility of having a permanent United States flag displayed at a prominent location within our city; and

Officeras, in June 2017 discussions led to a presentation to the Rockwall City Council, and by the end of 2018 Councilman Daniels and Mr. Cutcomb had brought two additional community leaders to the planning committee, Mayor Pro Tem Trace Johannesen and Mr. John Adams; and

*Officeas*, in January 2020 the committee evaluated multiple sites and flagpole heights, ultimately selecting the location near IH-30 and Laguna Drive / Village Drive and a height of 190 feet; and

Officeras, the purpose of the flag is to demonstrate that Rockwall is a patriotic city whose citizens are proud to be Americans, and grateful for the freedom to live, work, gather and worship in the greatest Nation in the world; and

Whereas, the flag is dedicated to the past, present, and future citizens of Rockwall.

Now, Therefore, I, Kevin Fowler, Mayor of the City of Rockwall, Texas, do hereby proclaim November 12, 2022 as



## Rockwall's American Flag Dedication Celebration Day



in the City of Rockwall, and urge all citizens to join us in commemorating this momentous, patriotic occasion.

In Witness Whereof, I hereunto set my hand and official seal this 7<sup>th</sup> day of November, 2022.

Kevin Fowler, Mayor



## ROCKWALL CITY COUNCIL REGULAR MEETING Monday, October 17, 2022 - 5:00 PM City Hall Council Chambers - 385 Goliad St., Rockwall, TX 75087

#### I. CALL PUBLIC MEETING TO ORDER

Mayor Fowler called the public meeting to order at 5:00 p.m. Present were Mayor Kevin Fowler, Mayor Pro Tem Trace Johannesen, and Councilmembers Clarence Jorif, Anna Campbell, Bennie Daniels and Mark Moeller. Also present were City Manager Mary Smith and Assistant City Manager Joey Boyd. City Attorney, Frank Garza joined via telephone for Ex. Session only. Councilmember Dana Macalik joined Ex. Session at 5:04 p.m.

Mayor Fowler then read the items below into the record before recessing the public meeting to go into Executive Session at 5:01 p.m.

#### II. EXECUTIVE SESSION.

THE CITY OF ROCKWALL CITY COUNCIL WILL RECESS INTO EXECUTIVE SESSION TO DISCUSS THE FOLLOWING MATTER AS AUTHORIZED BY CHAPTER 551 OF THE TEXAS GOVERNMENT CODE:

- 1. Discussion regarding cellular lease agreement in the vicinity of North Goliad Street and North Lakeshore Drive, pursuant to Section §551.071 (Consultation with Attorney)
- 2. Discussion regarding fees assessed under the City Code of Ordinances and variance to those fees pursuant to Section §551.071 (Consultation with Attorney).
- 3. Discussion regarding possible purchase of real property in the vicinity of SH-205, generally located near Mims Road, pursuant to Section §551.072 (Real Property) and Section §551.071 (Consultation with Attorney)

#### III. ADJOURN EXECUTIVE SESSION

Council adjourned from Executive Session at 5:46 p.m.

IV. RECONVENE PUBLIC MEETING (6:00 P.M.)

Mayor Fowler reconvened the public meeting at 6:00 p.m. with all seven councilmembers being present.

V. INVOCATION AND PLEDGE OF ALLEGIANCE - COUNCILMEMBER JORIF

Councilmember Jorif delivered the invocation and led the Pledge of Allegiance.

Mayor Fowler explained how Open Forum is conducted, asking if anyone would like to come forth and speak at this time.

#### VI. OPEN FORUM

Mayor Fowler explained how Open Forum is conducted, asking if anyone would like to come forth and speak at this time.

Bob Wacker 390 Featherstone

#### Rockwall, TX

Mr. Bob Wacker addressed the Council to ask for clarification on the bond election coming up because he hopes some of that money can go towards widening North Goliad Street.

There being no one else wishing to come forth and speak, Mayor Fowler closed Open Forum.

Mayor Fowler read a proclamation for Chamber of Commerce Week. Darby Burkey from the Chamber of Commerce said a few words regarding the chamber and thanked the City for its support and recognition of the Chamber.

There being no one else wishing to come forth and speak, Mayor Fowler closed Open Forum.

#### VII. TAKE ANY ACTION AS A RESULT OF EXECUTIVE SESSION

The following actions were taken as result of Exec. Session:

Mayor Pro Tem Johannesen made a motion to authorize the City Manager to negotiate and execute a land lease agreement with American Tower Corporation. Councilmember Jorif seconded the motion. The motion passed unanimously by a vote of 7 ayes to 0 nays.

Mayor Pro Tem Johannesen made a motion to authorize the City Manager to negotiate and execute a contract with Rayburn Electric Cooperative for the purchase of land. Councilmember Macalik seconded the motion. The motion passed unanimously by a vote of 7 ayes to 0 nays.

Mayor Pro Tem Johannesen made a motion to authorize the City Manager to negotiate and execute a facilities agreement with the Rockwall Independent School District. Councilmember Moeller seconded the motion. The motion passed by a vote of 6 ayes with 1 recusal (Campbell).

#### VIII. CONSENT AGENDA

- 1. Consider approval of the minutes from the Oct. 3, 2022 regular city council meeting, and take any action necessary.
- 2. Consider authorizing the City Manager to execute a professional service agreement with Garver, LLC for Water Service Line Inventory in an amount of \$271,429.00 to be paid for out of the Water and Sewer Funds, and take any action necessary.
- 3. Consider awarding a bid to John Deere & Company for \$49,306.50 for the purchase of a new utility tractor out of the Water & Sewer fund and authorize the City Manager to execute a purchase order and take any action necessary.
- 4. Consider a bid award to MHC Kenworth for \$161,259 for a new 12-14 yard dump truck out of the Water & Sewer Fund and authorize the City Manager to execute a purchase order and take any action necessary.
- 5. Consider awarding a bid to Sunbelt Pools, Inc. and authorizing the City Manager to execute associated purchase order(s) for the demolition/removal of all plaster and replacing it with Diamond Brite Blue Quartz at the Harry Myers community swimming pool in the amount not to exceed \$137,438 as funded by the Recreational Development Fund budget, and take any action necessary.
- 6. Consider awarding a bid and authorizing the City Manager to execute associated purchase order(s) with Master System Courts for resurfacing of basketball courts and pickleball courts at The Park @ Stone Creek, The Park @ Fox Chase, and Hickory Ridge Park, in an amount not to exceed \$55,000 to be funded out of the Recreational Development Fund budget, and take any action necessary.

- 7. Consider awarding a bid to Child's Play, Inc. and authorizing the City Manager to execute associated purchase order(s) for the installation of shade canopies over swing bays at various city-owned parks in an amount not to exceed \$100,000 to be funded by the Recreational Development Fund Budget, and take any action necessary.
- 8. Consider awarding a bid to Tri-Tex Grass, Inc. and authorizing the City Manager to execute associated purchase order(s) for core aeration and installation of USGA golf course sand on the outfield turf grass at Leon Tuttle Athletic Complex in an amount not to exceed \$45,000 to be funded by the Recreation Development Fund budget, and take any action necessary.
- 9. Consider awarding a bid to DH Pace and authorizing the City Manager to execute associated purchase order(s) for new garage doors at Springer, N. Country Lane and Southside water towers in the amount of \$107,099.52 to be funded by the Water and Sewer Fund, and take any action necessary.
- **10. P2022-046** Consider a request by Robert Alexander for the approval of a *Final Plat* for Lots 1 & 2, Block A, Alexander Addition being a 5.0095-acre tract of land identified as Tract 39-01 of the McFadgin Survey, Abstract No. 142, Rockwall County, Texas, situated within the Extraterritorial Jurisdiction (ETJ) of the City of Rockwall, addressed as 2320 S. Munson Road, and take any action necessary.
- 11. P2022-047 Consider a request by Ryan Joyce on Michael Joyce Properties on behalf of Bill Bricker of Columbia Development Company for the approval of a <u>Preliminary Plat</u> for the Park Hills Subdivision consisting of 144 single-family residential lots on a 65.309-acre tract of land identified as the Oak Creek Subdivision; Tract 6 of the G. W. Redlin Survey, Abstract No. 183; and being portions of Tracts 1 & 6-1 of the G. W. Redlin Survey, Abstract No. 183, City of Rockwall, Rockwall County, Texas, zoned Planned Development District 97 (PD-97) [Ordinance No. 22-46] for Single-Family 8.4 (SF-8.4) District land uses, situated within the SH-205 By-Pass Overlay (SH-205 BY-OV) District, generally bounded by John King Boulevard, E. Williams Street, E. Washington Street, and Harry Myers Park, and take any action necessary.
- 12. P2022-048 Consider a request by Ryan Joyce on Michael Joyce Properties on behalf of Bret Pedigo of TM Terraces, LCC for the approval of a *Master Plat* for the Terraces Subdivision consisting of 263 single-family residential lots on a 115.804-acre tract of land being identified as Tract 4-01 of the M. B. Jones Survey, Abstract No. 122 and Tracts 13 & 25 and a portion of Tracts 10-02, 10-03, 25-1 & 26 of the W. M. Dalton Survey, Abstract No. 72, City of Rockwall, Rockwall County, Texas, zoned Agricultural (AG) District and Planned Development District 93 (PD-93) for Single-Family 10 (SF-10) District land uses, situated within the SH-66 Overlay (SH-66 OV) District, located south of the intersection of Cornelius Road and FM-1141, and take any action necessary.
- 13. P2022-049 Consider a request by Ryan Joyce on Michael Joyce Properties on behalf of Bret Pedigo of TM Terraces, LCC for the approval of a <u>Preliminary Plat</u> for the Terraces Subdivision consisting of 263 single-family residential lots on a 115.804-acre tract of land being identified as Tract 4-01 of the M. B. Jones Survey, Abstract No. 122 and Tracts 13 & 25 and a portion of Tracts 10-02, 10-03, 25-1 & 26 of the W. M. Dalton Survey, Abstract No. 72, City of Rockwall, Rockwall County, Texas, zoned Agricultural (AG) District and Planned Development District 93 (PD-93) for Single-Family 10 (SF-10) District land uses, situated within the SH-66 Overlay (SH-66 OV) District, located south of the intersection of Cornelius Road and FM-1141, and take any action necessary.
- 14. Consider authorizing the City Manager to execute a contract with Birkhoff, Hendricks & Carter, LLP. for the Wastewater Flow Monitoring Study Phase 1 in an amount of \$300,000.00 to be paid for out of the Engineering Consulting Funds, and take any action necessary
- 15. Consider authorizing the City Manager to execute a contract with Pipeline Analysis, LLC for the Sanitary Sewer Condition Assessment in an amount of \$167,483.00 to be paid for out of the Water and Sewer Funds, and take any action necessary.

Councilmember Daniels moved to approve the entire Consent Agenda as presented (#s 1, 2, 3, 4, 5, 6, 7, 8, 9, 10, 11, 12, 13, 14, and 15). Councilmember Macalik seconded the motion. The motion to approve passed by a vote of 7 ayes to 0 nays.

#### IX. APPOINTMENT ITEMS

**1.** Appointment with Planning & Zoning Commission representative to discuss and answer any questions regarding planning-related cases on the agenda.

Sedric Thomas, Chairman of the city's P&Z Commission came forth and briefed the Council on recommendations of the Commission regarding planning-related items on tonight's agenda. The Council took no action following Mr. Thomas' comments.

2. Appointment with representatives of the Rockwall Breakfast Rotary Club to make a brief presentation concerning a financial donation related to the purchase of an American Flag for the 190' flagpole, generally located at between Laguna Drive and Horizon Rd./Village Rd. near IH-30.

Mayor Fowler made brief comments regarding this agenda item. They City has established a fund for the flag project where citizens, organizations, or businesses can donate to the upkeep of the flags that are on the 190' flagpole that was recently installed. These flags are very expensive. The City has of course budgeted for these expenses, but it would be nice to get to the point where they there are enough funds in that account to where it is self-generating. These funds are only going towards the maintenance/replacement of the American flag only.

Mr. Herman Hudson, President of the Rockwall Breakfast Rotary Club, and Bill Bricker the club's Treasurer came forth and gave a brief presentation concerning their \$7,500 financial donation to the City of Rockwall. Again, this donation is for the maintenance of an American Flag for the 190' flagpole, located at between Laguna Drive and Horizon Rd./Village Rd. near IH-30. Council took no formal action related to this agenda item and thanked the Rotary Club for its generous donation.

#### X. PUBLIC HEARING ITEMS

1. Z2022-044 - Hold a public hearing to discuss and consider approval of an ordinance for a <u>Text Amendment</u> to Article 02, <u>Development Review Authority</u>, of the Unified Development Code (UDC) [<u>Ordinance No. 20-02</u>] and Article III, <u>Boards</u>, <u>Commissions</u>, <u>Committees</u>, of Chapter 2, <u>Administration</u>, of the Municipal Code of Ordinances, and take any action necessary (1st Reading).

Planning Director, Ryan Miller provided background information related to this agenda item. On September 6, 2022, the City Council directed staff to make changes to the qualification requirements for appointments to the Historic Preservation Advisory Board (HPAB). In response to this direction, staff has prepared an amendment that will remove the requirement that the HPAB's membership consist of: [1] an architect, planner or representative of a design profession, [2] a member of the Rockwall County Historical Foundation, [3] a general contractor, [4] an owner of property within a historic district, and [5] three citizens of Rockwall interested in historic preservation. In addition, staff has removed the HPAB and Architectural Review Board's (ARB) organizational requirements from Article 02, Development Review Authority, of the Unified Development Code (UDC) and placed them into Article III, Boards, Commissions, Committees, of Chapter 2, Administration, of the Municipal Code of Ordinances. A redlined copy of the proposed changes along with a draft ordinance has been provided in tonight's informational meeting packet. In accordance with Section 02.04(B) of Article 11 "Development Applications and Review Procedures" of the Unified Development Code (UDC), staff brought the proposed text amendment to the Planning and Zoning Commission for a recommendation to the City Council, and on October 11, 2022 the P&Z Commission approved a motion to recommend approval by a vote of 5-0 (with Commissioners Womble and Deckard having been

absent). In addition, staff sent out a 15-day notice to the Rockwall Herald Banner in accordance with all applicable state laws and Section 02.03(A)(3) of Article 11, Development Applications and Review Procedures, of the Unified Development Code (UDC).

2. Z2022-045 - Hold a public hearing to discuss and consider a request by Tony Trammel for the approval of an ordinance for a <u>Specific Use Permit (SUP)</u> allowing <u>Solar Panels</u> exceeding 1,000 SF of coverage on a residential home situated on a 0.1947-acre parcel of land identified as Lot 20, Block D, Lynden Park Estates Subdivision, Phase 3, City of Rockwall, Rockwall County, Texas, zoned Planned Development District 17 (PD-17) for Single Family 7 (SF-7) District land uses, addressed as 125 Lanshire Drive, and take any action necessary (1st Reading).

Planning Director, Ryan Miller provided background information related to this agenda item. Mr. Miller stated the following: The subject property is located at 125 Lanshire Drive. It's in the Lynden Park subdivision currently zoned single-family 7 district. The applicant is requesting an SUP for the purpose of allowing solar panels in excess of 1000 square feet on the roof of the existing single-family home. Specifically, the applicant is proposing to install 1,150 square feet of solar panels on the roof. According to the city's Unified Development Code, there are a certain set of rules with regards to solar panels that allow them by right, and one of the requirements is that they must not exceed 1000 square feet. But the code does go on to give the City Council the ability to review these on a case-by-case basis through a specific use permit process. In this case, the applicant's request does meet all of the criteria with the exception of it exceeding the maximum limit by 150 square feet. The Planning & Zoning department did look at the subdivision, and there are multiple houses with solar panels. One of these houses does have solar panels in excess of 1000 square feet, and those were actually installed in 2018. Staff sent 162 notices out to property owners and residents located within 500' of the subject property on September 28. Also notified was the Lyden Park Homeowners Association. This case was brought to the P&Z Commission on October 11, and they voted five to zero to recommend approval to the City Council with Commissioners Womble and Deckard being absent. As a note, the Planning and Zoning Commission did ask staff to review the solar ordinance compared to other cities and bring back recommendations to the Planning and Zoning Commission. Staff is currently working to review Rockwall's regulations against other cities.

The applicant, Mr. Trammel came up to the podium to answer any questions the City Council might have.

Councilmember Moeller stated the solar panels are fine. He doesn't have a problem with them, except for the appearance of them on the front of a house. He asked the applicant if he would consider just removing those panels in the front of the home. The applicant stated he would, but the reason for the panels on the front of the house is they are 150 square feet over because they are trying to obtain 100% offset. They usually don't try to put them on the front of a house, but rather they try to keep them as hidden as possible. Sometimes, however, keeping them off the front of a home is just not possible when the main goal is attaining 100% offset, which means no electricity bill and no solar bill. If they are removed from the front of the home, he would probably only get a 65% offset, so he explained that he'd still be paying two bills. Councilmember Moeller generally gave indication that he cannot support this request.

Mayor Fowler asked Mr. Miller if there is anything in the ordinance that prevents or dictates where solar panels are located. Mr. Miller stated there's nothing that specifically addresses that issue. It deals mostly with the glare and how far they can protrude from the roof's surface. With that being said, though, staff believes the purpose of the 1,000 square foot limitation is likely

to allow for only the sides and the back of a home to have solar panels placed on it, but the ordinance, as written, doesn't explicitly state that. Mayor Fowler then commented it'll be interesting to see what other cities are doing regarding solar panels.

Councilmember Campbell stated that it does saturate the roof of the house. He asked the applicant if there is any way that take off 100 sq. ft. of the panels. He wonders what effect this would have. Mr. Trammel indicated they typically try to get about 120% offset, but this one is right at 100%. He explained that if one panel is omitted, then he's already decreasing the desired offset.

Councilmember Daniels asked Mr. Miller to explain how it came to be that our ordinance limits solar panels to 1000 feet. He wonders if it matters what size the house is. Mr. Miller indicated the belief that the 1,000 square foot limitation was probably derived at in an attempt to regulate placement to only the sides and back of a home. He clarified that the ordinance does not make any allotments regarding the size of the home. It's 1000 square feet for residential structures, across the board, regardless of the size of the home.

Councilmember Macalik commented that she is in the real estate business. She indicated that during any future resale of the home, depending on how the solar panels are funded (i.e. a lease perhaps), it can sometimes pose problems when trying to sell the house.

Regarding the anticipated 100% offset of the electric bill(s), Councilmember Jorif asked if they are they going to be selling back any electricity. The applicant stated yes – they will be selling back one-to-one. So as solar panels produce electricity, they monitor the 100% offset, and there is essentially a buyback program.

Councilmember Macalik moved to approve Z2022-045. Councilmember Joriff seconded the motion. The ordinance caption was then read as follows:

#### CITY OF ROCKWALL ORDINANCE NO. <u>22-XX</u> SPECIFIC USE PERMIT NO. <u>S-XXX</u>

AN ORDINANCE OF THE CITY COUNCIL OF THE CITY OF ROCKWALL, TEXAS, AMENDING THE UNIFIED DEVELOPMENT CODE (UDC) [ORDINANCE NO. 20-02] OF THE CITY OF ROCKWALL, ROCKWALL COUNTY, TEXAS, AS PREVIOUSLY AMENDED, SO AS TO GRANT A SPECIFIC USE PERMIT (SUP) TO ALLOW SOLAR PANELS ON A 0.1947-ACRE PARCEL OF LAND IDENTIFIED AS LOT 20, BLOCK D, LYNDEN PARK ESTATES ADDITION, CITY OF ROCKWALL COUNTY, ROCKWALL. TEXAS: AND SPECIFICALLY DEPICTED AND DESCRIBED AND DEPICTED IN EXHIBIT 'A' OF THIS ORDINANCE; PROVIDING FOR SPECIAL CONDITIONS; PROVIDING FOR A PENALTY OF FINE NOT TO EXCEED THE SUM OF TWO THOUSAND DOLLARS (\$2,000.00) FOR EACH OFFENSE; PROVIDING FOR A SEVERABILITY CLAUSE; PROVIDING FOR A REPEALER CLAUSE; PROVIDING FOR AN **EFFECTIVE DATE.** 

The motion to approve passed by a vote of 5 ayes to 2 nays (Moeller, Daniels)

3. **Z2022-046** - Hold a public hearing to discuss and consider approval of an **ordinance** for a <u>Text Amendment</u> to Article 04, *Permissible Uses*, of the Unified Development Code (UDC) [*Ordinance No. 20-02*], and take any action necessary **(1st Reading)**.

Planning Director, Ryan Miller provided background information related to this agenda item. On September 19, 2022, the City Council directed staff to make minor changes to Article 04, Permissible Uses, of the Unified Development Code (UDC) to correct a procedural requirement associated with the Conditional Land Use Standards for the Mini-Warehouse land use. Specifically, the Conditional Land Use Standards state, "(o)nly single-story units are allowed; however, no multistory buildings will be permitted unless an exception is approved by the Planning and Zoning Commission and City Council." Staff has changed this to only require approval by the Planning and Zoning Commission, as this is a technical requirement. In addition, the Conditional Land Use Standards also state, "(n)o direct access from FM-740, SH-205, SH-66, SH-276, FM-3097, FM-552, FM-549 and John King Boulevard. The City Council may consider granting direct access from the above-mentioned roadways after review and determination of the availability to the specific property." This has also been changed to be an approval of the P&Z Commission. Staff noted that in 2019 the City Council directed staff to remove the City Council as the approving body for variances and exceptions relating to the technical standards associated with site plans. This was done in favor of allowing the P&Z Commission to be the approving body, with the City Council acting as an appeals board. These two (2) references were overlooked when staff made the changes to the Unified Development Code (UDC) under Case No. Z2019-016. In addition, staff has identified a conflict between Subsection 04.02, Dumping, Excavating or Filling Floodplain, of Article 04, Permissible Uses, of the Unified Development Code (UDC) and the Engineering Standards of Design and Construction. Specifically, Subsection 04.02 states: Any dump, excavation, storage or filling operation within that portion of a district having a floodplain designation shall require a permit, which must be approved by the City Council, before such operation has is begun. However, if those operations in the floodplain were specifically approved as part of a site plan approval by the City Council, then a permit may be issued by the City Engineer. Staff is suggesting that Council consider rewording this section as follows: Any dumping, excavation, storage or filling operation on any property within any district having a floodplain designation or that is within a creek or drain way shall require a permit from the City Engineer prior to the commencement of such activity.

If the changes to Subsection 04.02 are approved, this would bring the two (2) documents (i.e. the Engineering Standards of Design and Construction Manual and the UDC) into agreement. A redlined copy of the proposed changes along with a draft ordinance have been provided to council in tonight's meeting packet. In accordance with Section 02.04(B) of Article 11, Development Applications and Review Procedures, of the Unified Development Code (UDC), staff brought the proposed text amendment to the P&Z Commission for a recommendation to the City Council, and on October 11, 2022 the P&Z Commission approved a motion to recommend approval by a vote of 5-0 (with Commissioners Womble and Deckard being absent). In addition, staff sent out a 15-day notice to the Rockwall Herald Banner in accordance with all applicable state laws and Section 02.03(A)(3) of Article 11, Development Applications and Review Procedures, of the Unified Development Code (UDC).

Councilmember Daniels moved to approve Z2022-046. Mayor Pro Tem Johannesen seconded the motion. The ordinance caption was then read as follows:

### CITY OF ROCKWALL ORDINANCE NO. 22-XX

AN ORDINANCE OF THE CITY COUNCIL OF THE CITY OF ROCKWALL, TEXAS, AMENDING THE UNIFIED DEVELOPMENT CODE [ORDINANCE NO. 20-02] OF THE CITY OF ROCKWALL, AS HERETOFORE AMENDED, BY AMENDING ARTICLE 04, PERMISSIBLE USES, AS DEPCITED IN EXHIBIT 'A' OF THIS ORDINANCE; PROVIDING FOR A PENALTY OF FINE NOT TO EXCEED THE SUM OF TWO THOUSAND DOLLARS (\$2,000.00) FOR EACH OFFENSE; PROVIDING FOR A SEVERABILITY CLAUSE; PROVIDING FOR A REPEALER CLAUSE; PROVIDING FOR AN EFFECTIVE DATE.

The motion to approve passed by a vote of 7 ayes to 0 nays.

#### XI. ACTION ITEMS

1. Discuss and consider adoption of a resolution directing publication of notice of intention to issue combination tax and revenue certificates of obligation, and take any action necessary.

City Manager Mary Smith briefed Council on this item, indicating this is the first step in issuing the REDC debt and a portion of water and sewer debt. For those debts, there is no election held, so the city issues the debt through certificates of obligation ("COs"). The City has to publish notice of intent to issue the COs 46 days in advance of the actual action. So tonight's needed action by Council is to simply decide on instructing her to publish the notice. Tonight's action by Council will not actually result in issuing anything. It just puts an ad in the paper. The \$85 million authorization will come at a later time. At this point, nothing in the past bond election was associated with the widening of North Goliad. The City continues to work with the state and the county to try to move that project along. Mayor Fowler restated that the bond that was voted on in 2018 was for residential streets only. It was a City bond. Mrs. Smith generally indicated that the city continues to work with the County and the State regarding N. Goliad.

Mayor Pro Tem Johannesen made a motion to adopt the resolution and direct the publication of a notice of intent to issue combination tax and revenue certificates of obligation. Councilmember Joriff seconded the motion. The motion to approve passed unanimously by a vote of 7 ayes to 0 nays.

#### XII. EXECUTIVE SESSION.

THE CITY OF ROCKWALL CITY COUNCIL WILL RECESS INTO EXECUTIVE SESSION TO DISCUSS THE FOLLOWING MATTER AS AUTHORIZED BY CHAPTER 551 OF THE TEXAS GOVERNMENT CODE:

- 1. Discussion regarding possible purchase of real property in the vicinity of SH-205, generally located near Mims Road, pursuant to Section §551.072 (Real Property) and Section §551.071 (Consultation with Attorney)
- 2. Discussion regarding cellular lease agreement in the vicinity of North Goliad Street and North Lakeshore Drive, pursuant to Section §551.071 (Consultation with Attorney)
- 3. Discussion regarding fees assessed under the City Code of Ordinances and variance to those fees pursuant to Section §551.071 (Consultation with Attorney).

#### XIII. RECONVENE PUBLIC MEETING & TAKE ANY ACTION AS RESULT OF EXECUTIVE SESSION

after the start of the 6:00 p.m. mtg. above as a re	sult of the first Executive Session held.
XIV. ADJOURNMENT	
Mayor Fowler adjourned the meeting at 6:40 p.n	n.
PASSED AND APPROVED BY THE CITY COUNCIL OF NOVEMBER, 2022.	OF THE CITY OF ROCKWALL, TEXAS ON THIS 7 <sup>th</sup> DAY
ATTEST:	KEVIN FOWLER, MAYOR

KRISTY TEAGUE, CITY SECRETARY

Council did not reconvene in Ex. Session follow the close of the public meeting agenda. See action taken

#### CITY OF ROCKWALL

#### **ORDINANCE NO. 22-55**

AN ORDINANCE OF THE CITY COUNCIL OF THE CITY OF ROCKWALL, TEXAS, AMENDING THE CODE OF ORDINANCES AND UNIFIED DEVELOPMENT CODE [ORDINANCE NO. 20-02] OF THE CITY OF ROCKWALL, AS HERETOFORE AMENDED, BY AMENDING ARTICLE III, BOARDS, COMMISSIONS, COMMITTEES, OF CHAPTER 2, ADMINISTRATION, OF THE MUNICIPAL CODE OF ORDINANCES AND ARTICLE 02, DEVELOPMENT REVIEW AUTHORITY, OF THE UNIFIED DEVELOPMENT CODE (UDC) AS DEPCITED IN EXHIBITS 'A' & 'B' OF THIS ORDINANCE; PROVIDING FOR A PENALTY OF FINE NOT TO EXCEED THE SUM OF TWO THOUSAND DOLLARS (\$2,000.00) FOR EACH OFFENSE; PROVIDING FOR A SEVERABILITY CLAUSE; PROVIDING FOR A REPEALER CLAUSE; PROVIDING FOR AN EFFECTIVE DATE.

**WHEREAS**, an amendment to the City of Rockwall's Municipal Code of Ordinances and the Unified Development Code [Ordinance No. 20-02] has been initiated by the City Council of the City of Rockwall to amend Article III, Boards, Commissions, Committees, of Chapter 2, Administration, of the Municipal Code of Ordinances and Article 02, Development Review Authority, of the Unified Development Code [Ordinance No. 20-02]; and,

**WHEREAS**, the Planning and Zoning Commission of the City of Rockwall and the governing body of the City of Rockwall in compliance with the laws of the State of Texas and the ordinances of the City of Rockwall have given the requisite notices by publication and otherwise, and have held public hearings and afforded a full and fair hearing to all property owners generally and to all persons interested in and situated in the city's corporate boundaries, and the governing body in the exercise of its legislative discretion, has concluded that the Municipal Code of Ordinances and the Unified Development Code [*Ordinance No. 20-02*] should be amended as follows:

#### NOW, THEREFORE, BE IT ORDAINED BY THE CITY COUNCIL OF THE CITY OF ROCKWALL, TEXAS:

- **SECTION 1.** That Article III, *Boards, Commissions, Committees*, of Chapter 2, *Administration*, of the Municipal Code of Ordinances of the City of Rockwall, as heretofore amended, be and the same is hereby amended as specifically described in *Exhibit 'A'* of this ordinance;
- **SECTION 2.** That Article 02, *Development Review Authority*, of the Unified Development Code [*Ordinance No. 20-02*] of the City of Rockwall, as heretofore amended, be and the same is hereby amended as specifically described in *Exhibit 'B'* of this ordinance;
- **SECTION 3.** That any person, firm, or corporation violating any of the provisions of this ordinance shall be deemed guilty of a misdemeanor and upon conviction shall be punished by a penalty of fine not to exceed the sum of *Two Thousand Dollars* (\$2,000.00) for each offense and each and every day such offense shall continue shall be deemed to constitute a separate offense;
- **SECTION 4.** That if any section, paragraph, or provision of this ordinance or the application of that section, paragraph, or provision to any person, firm, corporation or situation is for any reason judged invalid, the adjudication shall not affect any other section, paragraph, or provision of this ordinance or the application of any other section, paragraph or provision to any other person, firm, corporation or situation, nor shall adjudication affect any other section, paragraph, or provision of the Municipal Code of Ordinances and/or Unified Development Code [Ordinance No. 20-02], and the City Council declares that it would have adopted the valid portions and applications of the ordinance without the invalid parts and to this end the provisions for this ordinance are declared to be severable;
- **SECTION 5.** That this ordinance shall take effect immediately from and after its passage.

## PASSED AND APPROVED BY THE CITY COUNCIL OF THE CITY OF ROCKWALL, TEXAS, THIS THE $7^{\text{TH}}$ DAY OF NOVEMBER, 2022.

		Kevin Fowler, Mayor	
ATTEST:			
Kristy Teague	e, City Secretary		
APPROVED	AS TO FORM:		
Frank J. Garz	za, City Attorney		
1 <sup>st</sup> Reading:	October 17, 2022		
2 <sup>nd</sup> Reading:	November 7, 2022		

Article III, Boards, Commissions, Committees, of Chapter 2, Administration, of the Municipal Code of Ordinances

#### DIVISION 3. HISTORIC PRESERVATION ADVISORY BOARD

#### SECTION 2-79. MEMBERSHIP

There is hereby created a Historic Preservation Advisory Board (HPAB) which shall serve as an advisory body to the City Council. Such board shall consist of seven (7) members to be appointed by the City Council.

#### SECTION 2-80. TERM OF OFFICE; QUALIFICATIONS.

- (1) <u>Term of Office</u>. The members shall be appointed for a term of two (2) years with staggered terms and shall be removable by the City Council. Their terms of office shall expire on the last day of July or when their successor has been appointed. In the event that a vacancy occurs prior to the expiration of a full term, the City Council shall appoint a new member to complete the unexpired term. Any member may be reappointed by the City Council upon completion of a term to which he has been appointed.
- (2) <u>Qualification</u>. All board members, regardless of background, shall have a known and demonstrated interest, competence of knowledge of historic preservation within the City. All members must be residents of the City of Rockwall.

#### SECTION 2-81. DUTIES.

The duties of the Historic Preservation Advisory Board (HPAB) are as follows:

- (1) Provide professional recommendations to the City Council and Planning and Zoning Commission as required, regarding site plans, building alternatives, and building plans proposed within the City Historic Overlay (HOV) District. The Historic Preservation Advisory Board (HPAB) shall review site plans and building elevations placed before them within the time frame allowed for processing applications prior to submission to the Planning and Zoning Commission or City Council. The Historic Preservation Advisory Board (HPAB) shall prepare a written assessment of the proposed project regarding compliance with approved guidelines for development within the district, and its applicability in preserving and enhancing the history and culture of the district.
- (2) Research, document and maintain in the official files of the City detailed information regarding the original construction and architecture of the district.
- (3) Develop and maintain guidelines regarding development and redevelopment within the district including architectural design, materials selections, building styles and other pertinent design considerations. The proposed guidelines shall be submitted to the Planning and Zoning Commission and City Council for approval.
- (4) Adopt rules and procedures as necessary to provide for the orderly conduct of board meetings.
- (5) Recommend the boundaries of historic districts.
- (6) Increase public awareness of the value of historic, cultural, and architectural preservation by encouraging and participating in public education programs developed by the Historic Preservation Office.
- (7) Provide recommendations to the Planning and Zoning Commission and City Council concerning the historic preservation impact of proposed, announced or commenced actions by federal, state or local authorities that affect streets, alleys, publicly-maintained utilities and any other public spaces, areas, improvements, other features or zoning within, around or through any district.

Article III, Boards, Commissions, Committees, of Chapter 2, Administration, of the Municipal Code of Ordinances

- (8) Make recommendations to the City for the employment of staff and professional consultants as necessary to carry out the duties of the HPAB.
- (9) Review and act on the designation of landmarks and the delineation of districts, which shall be ratified by the City Council.
- (10) Recommend and confer recognition upon the owners of landmarks or properties within districts by means of certificates, plaques, or markers.
- (11) Review and recommend to City Council and other applicable City Boards and Commissions all proposed changes to the Unified Development Code (UDC), building code, general plan or other adopted policies of the City that may affect the purpose of the Article.
- (12) Conduct public hearings and provide comment on buildings, objects, sites, structures, and districts for nomination to the National Register of Historic Places to the Texas Historic Commission. Such recommendations shall be guided by the criteria established in the National Historic Preservation Act of 1966, as amended.
- (13) Implement and maintain a system of survey or inventory of significant historic, architectural, and cultural landmarks and all properties located within designated districts located in the City. Such information shall be maintained securely, made accessible to the public and should be updated at least every ten (10) years.
- (14) Monitor and report to the Texas Historical Commission all actions affecting any recorded Texas historic landmark, state archaeological landmark, national register property and any locally designated landmark, as deemed necessary.
- (15) Create sub-committees from among its membership and delegate to these committees' responsibilities to carry out the purposes of this Article.
- (16) Maintain written meeting minutes which are recorded by staff and demonstrate all actions taken by the HPAB and the reasons for taking such actions.
- (17) Increase public awareness of the value of historic, cultural, and architectural preservation by developing and participating in public education programs.
- (18) Review and act on all Certificates of Appropriateness (COA) applications for compliance with adopted design guidelines pursuant to this Article.
- (19) Review and act on all appeals on action taken by the Historic Preservation Officer (HPO) regarding the administrative review of Certificates of Appropriateness (COA) applications for compliance with adopted design guidelines pursuant to this Article.
- (20) Develop, prepare and adopt specific design guidelines which shall be ratified by the City Council, for use in the review of all Certificates of Appropriateness (COA) applications.
- (21) Prepare and submit annually to the City Council a report summarizing budget costs, goals and objectives and work completed during the previous year, as well as anticipated budgetary requests.
- (22) Provide recommendations to the City concerning the utilization of state, federal, or private funds to promote the preservation of landmarks and districts within the City.
- (23) Recommend to City Council the acquisition of endangered landmarks by demolition where its preservation is essential to the purpose of this Article and where private preservation is not feasible.

Article III, Boards, Commissions, Committees, of Chapter 2, Administration, of the Municipal Code of Ordinances

- (24) Propose incentive program(s) to City Council for local property owners of historic landmarks or within local districts.
- (25) Review and act on all city preservation-related incentive program applications involving work on landmarks and districts for compliance with adopted design guidelines pursuant to this Article.
- (26) Accept on behalf of the City government donations of preservation easements and development rights as well as any other gift of value for the purpose of historic preservation, subject to the approval of City Council.

#### SECTION 2-82. OFFICERS.

The Historic Preservation Advisory Board (HPAB) shall elect a chairman and vice-chairman at the first meeting in August or at the first meeting thereafter for a term of one (1) year. The Historic Preservation Officer (HPO) shall be secretary of the Historic Preservation Advisory Board (HPAB) and an ex-officio member.

#### SECTION 2-83. VOTING.

Each member in attendance shall have a vote on plans submitted to the Historic Preservation Advisory Board (HPAB) with that vote reported to the Planning and Zoning Commission. Any member professionally or financially involved in matters pending before the Historic Preservation Advisory Board (HPAB) shall abstain from any discussion, consideration or vote on that item and shall leave the room during such discussion and consideration. Meetings of the Historic Preservation Advisory Board (HPAB) shall be called as needed by the Historic Preservation Officer.

#### SECTION 2-84. ATTENDANCE.

If a member has three (3) consecutive absences that are not excused by the Historic Preservation Advisory Board (HPAB), or is absent from more than 25% of the meetings, he or she may be removed from the Historic Preservation Advisory Board (HPAB); however, if absent from 50% of the meetings in any calendar year, the member will automatically be removed from the Historic Preservation Advisory Board (HPAB).

#### **DIVISION 4. ARCHITECTURAL REVIEW BOARD**

#### SECTION 2-85. MEMBERSHIP.

There is hereby created an Architectural Review Board (ARB) which shall serve as an advisory body to the Planning and Zoning Commission. Such board shall consist of seven (7) members to be appointed by the City Council after recommendation of the Planning and Zoning Commission.

#### SECTION 2-86. TERM OF OFFICE; QUALIFICATIONS.

- (1) <u>Term of Office</u>. The members shall be appointed for a term of two (2) years with staggered terms and shall be removable for cause by the City Council. Their terms of office shall expire on the last day of July or when their successor has been appointed. In the event that a vacancy occurs prior to the expiration of a full term the City Council shall appoint a new member to complete the unexpired term. Any member may be reappointed by the City Council upon completion of a term to which he has been appointed.
- (2) <u>Qualification</u>. At least one (1) member shall be a registered architect in the State of Texas. Other members are chosen for qualifications and training in related fields such as landscape architecture, interior or exterior design, municipal planning, municipal government and other professions with related disciplines or civic interest.

Article III, Boards, Commissions, Committees, of Chapter 2, Administration, of the Municipal Code of Ordinances

#### SECTION 2-87. DUTIES.

The purpose of the Architectural Review Board (ARB) is to provide professional recommendations to the Planning and Zoning Commission and the Director of Planning and Zoning regarding site plans and building elevations submitted within any zoning district as may be required. Meetings of the Architectural Review Board (ARB) shall be called as needed. The Architectural Review Board (ARB) shall review site plans and building elevations placed before them within the time frame allowed for processing applications prior to submission to the Planning and Zoning Commission. The review shall evaluate compatibility with existing topography, scenic corridors and landscaping, and with the goals and objectives established in the applicable Overlay District and/or Planned Development (PD) District, the Comprehensive Plan and applicable provisions of the urban design guidelines. The Architectural Review Board (ARB) shall make recommendations on design changes based on its professional experience and knowledge. The Planning and Zoning Commission shall consider the Architectural Review Board's (ARB's) recommendations in its deliberation of the proposed development. The Planning and Zoning Commission may include recommended changes in the proposed building elevations and site plan based upon the recommendations of the Architectural Review Board (ARB) in its recommendation to the City Council, if applicable.

#### SECTION 2-88. OFFICERS.

The Architectural Review Board (ARB) shall elect a chairman and vice-chairman at the first meeting in August or at the first meeting thereafter for a term of one (1) year. The Director of Planning and Zoning shall be secretary of the Architectural Review Board (ARB) and an ex-officio member.

#### SECTION 2-89. VOTING.

Each member in attendance shall have a vote on plans submitted to the Architectural Review Board (ARB) with that vote being reported to the Planning and Zoning Commission. Any member professionally or financially involved in matters pending before the Architectural Review Board (ARB) shall abstain from any discussion, consideration or vote on that item and shall leave the room during such discussion and consideration.

#### SECTION 2-90. ATTENDANCE.

If a member has three (3) consecutive absences that are not excused by the Architectural Review Board (ARB), or is absent from more than 25% of the meetings, he may be removed from the Architectural Review Board (ARB); however, if absent from 50% of the meetings in any calendar year, the member will automatically be removed from the Architectural Review Board (ARB).

SECTION 2-91 - 2-99. RESERVED.

Article 02, Development Review Authority, of the Unified Development Code (UDC)

See Next Page ...

Page | 7



#### SECTION 05 | HISTORIC PRESERVATION ADVISORY BOARD

#### SUBSECTION 05.01: ORGANIZATION

For requirements concerning the Historic Preservation Advisory Board see <u>Division 3</u>, <u>Historic Preservation Advisory Board</u>, <u>of Article III</u>, <u>Boards</u>, <u>Commissions</u>, <u>Committees</u>, of Chapter 2, <u>Administration</u>, of the Municipal Code of Ordinances.

- (A) <u>Membership.</u> There is hereby created a Historic Preservation Advisory Board (HPAB) which shall serve as an advisory body to the City Council. Such board shall consist of seven (7) members to be appointed by the City Council.
- (B) <u>Term of Office; Qualifications.</u> The members shall be appointed for a term of two (2) years with staggered terms and shall be removable by the City Council. Their terms of office shall expire on the last day of July or when their successor has been appointed. In the event that a vacancy occurs prior to the expiration of a full term, the City Council shall appoint a new member to complete the unexpired term. Any member may be reappointed by the City Council upon completion of a term to which he has been appointed. The membership shall include:
  - (1) An architect, planner or representative of a design profession;
  - (2) A member of the Rockwall County Historical Foundation;
  - (3) A general contractor;
  - (4) An owner of property within a historic district;
  - (5) Three (3) citizens of Rockwall interested in historic preservation.
- (C) All board members, regardless of background, shall have a known and demonstrated interest, competence of knowledge of historic preservation within the City. All members must be residents of Rockwall County.
- (D) <u>Duties.</u> The duties of the Historic Preservation Advisory Board (HPAB) are as follows:
  - (1) Provide professional recommendations to the City Council and Planning and Zoning Commission as required, regarding site plans, building alternatives, and building plans proposed within the City Historic Overlay (HOV) District. The Historic Preservation Advisory Board (HPAB) shall review site plans and building elevations placed before them within the time frame allowed for processing applications prior to submission to the Planning and Zoning Commission or City Council. The Historic Preservation Advisory Board (HPAB) shall prepare a written assessment of the proposed project regarding compliance with approved guidelines for development within the district, and its applicability in preserving and enhancing the history and culture of the district.
  - (2) Research, document and maintain in the official files of the City detailed information regarding the original construction and architecture of the district.
  - (3) Develop and maintain guidelines regarding development and redevelopment within the district including architectural design, materials selections, building styles and other pertinent design considerations. The proposed guidelines shall be submitted to

- the Planning and Zoning Commission and City Council for approval.
- (4) Adopt rules and procedures as necessary to provide for the orderly conduct of board meetings.
- (5) Recommend the boundaries of historic districts.
- (6) Increase public awareness of the value of historic, cultural, and architectural preservation by encouraging and participating in public education programs developed by the historic preservation office.
- (7) Provide recommendations to the Planning and Zoning Commission and City Council concerning the historic preservation impact of proposed, announced or commenced actions by federal, state or local authorities that affect streets, alleys, publicly maintained utilities and any other public spaces, areas, improvements, other features or zoning within, around or through any district.
- (8) Make recommendations to the City for the employment of staff and professional consultants as necessary to carry out the duties of the HPAB.
- (9) Review and act on the designation of landmarks and the delineation of districts, which shall be ratified by the City Council.
- (10) Recommend and confer recognition upon the owners of landmarks or properties within districts by means of certificates, plaques, or markers.
- (11) Review and recommend to City Council and other applicable City Boards and Commissions all proposed changes to the Unified Development Code (UDC), building code, general plan or other adopted policies of the City that may affect the purpose of the Article.
- (12) Conduct public hearings and provide comment on buildings, objects, sites, structures, and districts for nomination to the National Register of Historic Places to the Texas Historic Commission. Such recommendations shall be guided by the criteria established in the National Historic Preservation Act of 1966, as amended.
- (13) Implement and maintain a system of survey or inventory of significant historic, architectural, and cultural landmarks and all properties located within designated districts located in the City. Such information shall be maintained securely, made accessible to the public and should be updated at least every ten (10) years.
- (14) Monitor and report to the Texas Historical Commission all actions affecting any recorded Texas historic landmark, state archaeological landmark, national register property and any locally designated landmark, as deemed necessary.
- (15) Create sub-committees from among its membership and delegate to these committees' responsibilities to carry out the purposes of this Article.
- (16) Maintain written meeting minutes which are recorded by staff and demonstrate all actions taken by the HPAB and the reasons for taking such actions.



- (17) Increase public awareness of the value of historic, cultural, and architectural preservation by developing and participating in public education programs.
- (18) Review and act on all Certificates of Appropriateness (COA) applications for compliance with adopted design guidelines pursuant to this Article.
- (19) Review and act on all appeals on action taken by the Historic Preservation Officer (HPO) regarding the administrative review of Certificates of Appropriateness (COA) applications for compliance with adopted design guidelines pursuant to this Article.
- (20) Develop, prepare and adopt specific design guidelines which shall be ratified by the City Council, for use in the review of all Certificates of Appropriateness (COA) applications.
- (21) Prepare and submit annually to the City Council a report summarizing budget costs, goals and objectives and work completed during the previous year, as well as anticipated budgetary requests.
- (22) Provide recommendations to the City concerning the utilization of state, federal, or private funds to promote the preservation of landmarks and districts within the City.
- (23) Recommend to City Council the acquisition of endangered landmarks by demolition where its preservation is essential to the purpose of this Article and where private preservation is not feasible.
- (24) Propose incentive program(s) to City Council for local property owners of historic landmarks or within local districts.
- (25) Review and act on all city preservation related incentive program applications involving work on landmarks and districts for compliance with adopted design guidelines pursuant to this Article.
- (26) Accept on behalf of the City government donations of preservation easements and development rights as well as any other gift of value for the purpose of historic preservation, subject to the approval of City Council.
- (E) Officers. The Historic Preservation Advisory Board (HPAB) shall elect a chairman and vice chairman at the first meeting in August or at the first meeting thereafter for a term of one (1) year. The Historic Preservation Officer (HPO) shall be secretary of the Historic Preservation Advisory Board (HPAB) and an ex-officio member.
- (F) <u>Voting: Meetings.</u> Each member in attendance shall have a vote on plans submitted to the Historic Preservation Advisory Board (HPAB) with that vote reported to the Planning and Zoning Commission. Any member professionally or financially involved in matters pending before the Historic Preservation Advisory Board (HPAB) shall abstain from any discussion, consideration or vote on that item and shall leave the room during such discussion and consideration. Meetings of the Historic Preservation Advisory Board (HPAB) shall be called as needed by the Historic Preservation Officer.
- (G) <u>Attendance.</u> If a member has three (3) consecutive absences that are not excused by the Historic Preservation Advisory Board (HPAB), or is absent from more than 25% of the meetings, he or she may be removed from the Historic Preservation Advisory Board

(HPAB); however, if absent from 50% of the meetings in any calendar year, the member will automatically be removed from the Historic Preservation Advisory Board (HPAB).

#### SUBSECTION 05.02: DESIGNATION OF LANDMARKS IN THE CITY

(A) The Historic Preservation Advisory Board (HPAB) may recommend to the Planning and Zoning Commission and the City Council that certain properties be *landmark districts* and that specific areas be designated as *historic districts* as provided for in <u>Subsection 06.03</u>, <u>Historic Overlay (HO) District</u>, of Article 05, <u>District Development</u> <u>Standards</u>.

### SUBSECTION 05.03: CERTIFICATES OF APPROPRIATENESS (COA)

For requirements concerning Certificates of Appropriateness (COA) see Section 06, Certificates of Appropriateness (COA), of Article 11, Development Applications and Review Procedures.

#### SECTION 06 | ARCHITECTURAL REVIEW BOARD

#### SUBSECTION 06.01: ORGANIZATION

For requirements concerning the Architectural Review Board see <u>Division 4</u>, <u>Architectural Review Board</u>, <u>of Article III</u>, <u>Boards</u>, <u>Commissions</u>, <u>Committees</u>, <u>of Chapter 2</u>, <u>Administration</u>, <u>of the Municipal Code of Ordinances</u>.

SUBSECTION 06.01: CREATED

There is hereby created an Architectural Review Board (ARB) which shall serve as an advisory body to the Planning and Zoning Commission. Such board shall consist of seven (7) members to be appointed by the City Council after recommendation of the Planning and Zoning Commission.

#### SUBSECTION 06.02: TERMS OF OFFICE; QUALIFICATIONS

- (A) <u>Term.</u> The members shall be appointed for a term of two (2) years with staggered terms and shall be removable for cause by the City Council. Their terms of office shall expire on the last day of July or when their successor has been appointed. In the event that a vacancy occurs prior to the expiration of a full term the City Council shall appoint a new member to complete the unexpired term. Any member may be reappointed by the City Council upon completion of a term to which he has been appointed.
- (B) Qualifications. At least one (1) member shall be a registered architect in the State of Texas. Other members are chosen for qualifications and training in related fields such as landscape architecture, interior or exterior design, municipal planning, municipal government and other professions with related disciplines or civic interest.
- (C) <u>Attendance.</u> If a member has three (3) consecutive absences that are not excused by the Architectural Review Board (ARB), or is absent from more than 25% of the meetings, he may be removed from the Architectural Review Board (ARB); however, if absent from 50% of the meetings in any calendar year, the member will automatically be removed from the Architectural Review Board (ARB).

SUBSECTION 06.03: DUTIES



The purpose of the Architectural Review Board (ARB) is to provide professional recommendations to the Planning and Zoning Commission and the Director of Planning and Zoning regarding site plans and building elevations submitted within any zoning district as may be required. Meetings of the Architectural Review Board (ARB) shall be called as needed. The Architectural Review Board (ARB) shall review site plans and building elevations placed before them within the time frame allowed for processing applications prior to submission to the Planning and Zoning Commission. The review shall evaluate compatibility with existing topography, scenic corridors and landscaping, and with the goals and objectives established in the applicable Overlay District and/or Planned Development (PD) District, the Comprehensive Plan and applicable provisions of the urban design guidelines. The Architectural Review Board (ARB) shall make recommendations on design changes based on its professional experience and knowledge. The Planning and Zoning Commission shall consider the Architectural Review Board's (ARB's) recommendations in its deliberation of the proposed development. The Planning and Zoning Commission may include recommended changes in the proposed building elevations and site plan based upon the recommendations of the Architectural Review Board (ARB) in its recommendation to the City Council, if applicable.

#### SUBSECTION 06.04: OFFICERS

The Architectural Review Board (ARB) shall elect a chairman and vice-chairman at the first meeting in August or at the first meeting thereafter for a term of one (1) year. The Director of Planning and Zoning shall be secretary of the Architectural Review Board (ARB) and an ex-officio member.

#### SUBSECTION 06.05: VOTING

Each member in attendance shall have a vote on plans submitted to the Architectural Review Board (ARB) with that vote being reported to the Planning and Zoning Commission. Any member professionally or financially involved in matters pending before the Architectural Review Board (ARB) shall abstain from any discussion, consideration or vote on that item and shall leave the room during such discussion and consideration.

#### SECTION 07 | DIRECTOR OF PLANNING AND ZONING

#### SUBSECTION 07.01: QUALIFICATIONS

- (A) The Director of Planning and Zoning must be a member in good standing of AICP, AIA or PE.
- (B) The Director of Planning and Zoning or his/her designee shall serve as the Zoning Administrator.

#### SUBSECTION 07.02: POWERS AND DUTIES

- (A) The Director of Planning and Zoning shall have the following powers and duties:
  - To make recommendations and provide assistance to the City Council and Planning and Zoning Commission concerning exercise of their responsibilities under the Unified Development Code (UDC);
  - (2) To develop and recommend to the Planning and Zoning Commission, and the City Council, a Comprehensive Plan for

- the City or any amendments to the plan and to propose actions to implement the plan;
- (3) To coordinate all planning relating to the City's Comprehensive Plan:
- (4) To submit recommendations to the Planning and Zoning Commission and City Council on request for zoning changes, variances and exceptions;
- (5) To render such administrative decisions as are required of the Director of Planning and Zoning by the Unified Development Code (UDC);
- (6) To perform such other duties as may be prescribed by ordinance or directed by the City Council or Planning and Zoning Commission.

#### SECTION 08 | HISTORIC PRESERVATION OFFICER

#### SUBSECTION 08.01: APPOINTMENT

The City Manager shall appoint a qualified staff person, to serve as Historic Preservation Officer (HPO). This officer shall administer the historic preservation provisions of the Unified Development Code (UDC) and advise the Historic Preservation Advisory Board (HPAB) on matters submitted to it.

#### SUBSECTION 08.02: POWER AND DUTIES

In addition to serving as a representative to the Historic Preservation Advisory Board (HPAB), the Historic Preservation Officer (HPO) shall:

- (A) Coordinate the City's preservation activities with those of state and federal agencies and with local, state, and national non-profit preservation organizations.
- (B) Administer the Unified Development Code (UDC) and advise the HPAB on matters submitted to it.
- (C) To maintain and hold open for public inspection all documents and records pertaining to the provisions of this Article.
- (D) Receive and review all applications pursuant to this Article to ensure their completeness.
- (E) Review and act on all Certificates of Appropriateness (COA) applications subject to administrative review pursuant to this Article.
- (F) Review and forward with any recommendations for all applications for a Certificate of Appropriateness (COA) subject to review by the Historic Preservation Advisory Board (HPAB) pursuant to this Article.
- (G) Ensure proper posting and noticing of all Historic Preservation Advisory Board (HPAB) meetings, schedule applications for Historic Preservation Advisory Board (HPAB) review, provide packets to its members prior to the meetings, record meeting minutes and facilitate all Historic Preservation Advisory Board (HPAB) meetings.
- (H) Review and help coordinate the City's preservation and urban design activities with those of local, state and federal agencies and with local, state, and national preservation organizations in the private sector.

#### CITY OF ROCKWALL

#### **ORDINANCE NO. 22-57**

AN ORDINANCE OF THE CITY COUNCIL OF THE CITY OF ROCKWALL, TEXAS, AMENDING THE UNIFIED DEVELOPMENT CODE [ORDINANCE NO. 20-02] OF THE CITY OF ROCKWALL, AS HERETOFORE AMENDED, BY AMENDING ARTICLE 04, PERMISSIBLE USES, AS DEPCITED IN EXHIBIT 'A' OF THIS ORDINANCE; PROVIDING FOR A PENALTY OF FINE NOT TO EXCEED THE SUM OF TWO THOUSAND DOLLARS (\$2,000.00) FOR EACH OFFENSE; PROVIDING FOR A SEVERABILITY CLAUSE; PROVIDING FOR A REPEALER CLAUSE; PROVIDING FOR AN EFFECTIVE DATE.

**WHEREAS**, an amendment to the City of Rockwall's Unified Development Code [Ordinance No. 20-02] has been initiated by the City Council of the City of Rockwall to amend Article 04, Permissible Uses, of the Unified Development Code [Ordinance No. 20-02]; and,

**WHEREAS**, the Planning and Zoning Commission of the City of Rockwall and the governing body of the City of Rockwall in compliance with the laws of the State of Texas and the ordinances of the City of Rockwall have given the requisite notices by publication and otherwise, and have held public hearings and afforded a full and fair hearing to all property owners generally and to all persons interested in and situated in the city's corporate boundaries, and the governing body in the exercise of its legislative discretion, has concluded that the Unified Development Code [Ordinance No. 20-02] should be amended as follows:

#### NOW, THEREFORE, BE IT ORDAINED BY THE CITY COUNCIL OF THE CITY OF ROCKWALL, TEXAS:

**SECTION 1.** That Article 04, *Permissible Uses*, of the Unified Development Code [*Ordinance No. 20-02*] of the City of Rockwall, as heretofore amended, be and the same is hereby amended as specifically described in *Exhibit 'A'* of this ordinance;

**SECTION 2.** That any person, firm, or corporation violating any of the provisions of this ordinance shall be deemed guilty of a misdemeanor and upon conviction shall be punished by a penalty of fine not to exceed the sum of *Two Thousand Dollars* (\$2,000.00) for each offense and each and every day such offense shall continue shall be deemed to constitute a separate offense;

**SECTION 3.** That if any section, paragraph, or provision of this ordinance or the application of that section, paragraph, or provision to any person, firm, corporation or situation is for any reason judged invalid, the adjudication shall not affect any other section, paragraph, or provision of this ordinance or the application of any other section, paragraph or provision to any other person, firm, corporation or situation, nor shall adjudication affect any other section, paragraph, or provision of the Unified Development Code [Ordinance No. 20-02], and the City Council declares that it would have adopted the valid portions and applications of the ordinance without the invalid parts and to this end the provisions for this ordinance are declared to be severable;

**SECTION 4.** That this ordinance shall take effect immediately from and after its passage.

PASSED AND APPROVED BY THE CITY COUNCIL OF THE CITY OF ROCKWALL, TEXAS, THIS THE  $7^{\text{TH}}$  DAY OF NOVEMBER, 2022.

Kevin Fowler, Mayor	

#### ATTEST:

Kristy Teague, City Secretary

APPROVED AS TO FORM:

Frank J. Garza, City Attorney

1<sup>st</sup> Reading: October 17, 2022

2<sup>nd</sup> Reading: November 7, 2022

Article 04, Permissible Uses, of the Unified Development Code (UDC)

See Next Page ...



- is approved by the Planning and Zoning Commission and City Council. If necessary, the office/caretaker residenceunit may exceed one (1) story, but shall not be greater than 36-feet in height.
- (c) A minimum of two (2) parking spaces shall be required for the on-site manager (i.e. caretaker, resident or otherwise).
- (d) No direct access from FM-740, SH-205, SH-66, SH-276, FM-3097, FM-552, FM-549 and John King Boulevard. The City Council Planning and Zoning Commission may consider granting direct access from the abovementioned roadways after review and determination of the availability of access to the specific property.
- (e) Perimeter walls shall be provided which face the front, rear and side property lines. Overhead doors shall not face adjacent streets. Perimeter walls facing the front yard shall incorporate architectural features to break up the long repetitive nature of self-storage buildings (e.g. offsets in buildings, variation of materials, and/or variation of heights, etc.). No gutters and downspouts shall be incorporated in the perimeter walls facing the front property line.
- (f) The front, side and rear building set back areas shall be landscaped. Landscaping should be clustered, creating interesting relief from the long repetitive nature of selfstorage buildings.
- (g) The facilities shall incorporate the use of perimeter gates that limit access to the storage areas to customers only. Special access for fire and police personnel shall be provided as required.
- (h) All screening fences shall be wrought iron with landscaping/living screen or masonry walls in accordance with the screening requirements contained in <u>Subsection</u> 05.02, <u>Landscape Screening</u>, of <u>Article 08</u>, <u>Landscape</u> <u>and Fence Standards</u>. See-through fencing should be wrought iron, or similar. Chain-link fencing of any kind shall be prohibited.
- (i) Buildings and see-through fencing should be oriented in a manner to restrict the visibility of interior overhead doors and drives from public right-of-way. The color(s) of the garage doors, as well as other doors within the facility, shall compliment the exterior colors of the main building(s).
- (j) The commercial operation of rental trucks and trailers shall be prohibited.
- (k) Businesses shall not be allowed to operate in the individual storage units.
- (l) No outside storage of any kind shall be allowed (including the outside storage of boats, recreational vehicles, and motor or self-propelled vehicles).
- (m) Concrete shall be used for all paving.
- (n) Roofs shall have a minimum pitch of 1:3 and be constructed with a metal standing seam. Mechanical

- equipment shall be screened with the roof structure or parapet walls.
- (o) Lighting standards shall be limited to a maximum of 20-feet in height.
- (p) The residential unit as an accessory to the permitted use shall not exceed 1,600 SF.

#### (2) Outside Storage and/or Outside Display.

- (a) Outside Storage and/or Outside Display shall adhere to the requirements of <u>Subsection 01.05</u>, <u>Screening</u> <u>Standards</u>, of Article 05, <u>District Development Standards</u>.
- (b) No outside storage shall be allowed in any zoning district adjacent to IH-30. However, on property that is zoned Light Industrial (LI) District and adjacent to IH-30, a Specific Use Permit (SUP) may be considered on a caseby-case basis to allow for Outside Storage and/or Outside Display in conjunction with a use that is permitted under <u>Land Use Schedule</u>. A Specific Use Permit (SUP) approved for this use may be subject to time limitations, site/landscaping or building enhancements, or other restrictions deemed appropriate by the Planning and Zoning Commission and City Council.
- (c) Incidental Display, as defined in <u>Subsection 02.02(F)(4)</u>, shall not be considered Outside Storage and/or Outside Display, and shall be subject to the requirements of <u>Subsection 02.02(F)(4)</u>.

#### (K) Utilities, Communications and Transportation Land Uses

#### (1) Antenna as an Accessory.

- (a) The antenna installation shall comply with the height and area regulations of the applicable zoning district.
- (b) Administrative approval of the antenna installation shall be required.
- (c) The antenna will meet all applicable requirements of Subsection 03.06, *Antennas*.

#### (2) Commercial Antenna.

- (a) Located entirely within a non-residential structure as allowed under the applicable zoning district regulations:
  - (1) Any necessary equipment building shall be of a material allowed by the applicable zoning district, similar in color and character to the principal building on the site; or the necessary equipment shall be contained entirely within the principal building on the property or in an underground vault.
  - (2) Any necessary equipment building shall be enclosed by a decorative iron fence surrounded by a screening hedge which will achieve a height of at least six (6) feet at maturity or a masonry screening wall at least eight (8) feet in height, compatible in color with the principal building and the equipment building.
  - (3) At least one (1) paved parking space with paved access thereto shall be provided at the antenna location; said parking space need not be reserved exclusively for use in conjunction with the antenna



#### **MEMORANDUM**

TO: Mary Smith, City Manager

CC: Honorable Mayor and City Council

FROM: Ryan Miller, Director of Planning and Zoning

DATE: November 7, 2022

SUBJECT: P2022-051; FINAL PLAT FOR LOT 1, BLOCK G, LAKE ROCKWALL

**ESTATES EAST ADDITION** 

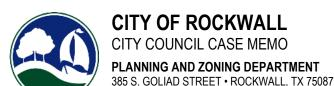
Attachments
Case Memo
Development Application
Location Map
Final Plat

#### Summary/Background Information

Consider a request by Sam Carroll of Carroll Consulting Group, Inc. on behalf of Erick Cruz Mendoza for the approval of a *Final Plat* for Lot 1, Block G, Lake Rockwall Estates East Addition being a 0.1652-acre parcel of land identified as Lot 873-A of Rockwall Lake Estates #2 Addition, City of Rockwall, Rockwall County, Texas, zoned Planned Development District 75 (PD-75) for Single-Family 7 (SF-7) District land uses, addressed as 481 Blanche Drive, and take any action necessary.

#### **Action Needed**

The City Council is being asked to approve, approve with conditions, or deny the proposed *Final Plat*.



PHONE: (972) 771-7745 • EMAIL: PLANNING@ROCKWALL.COM

TO: Mayor and City Council

DATE: November 7, 2022

**APPLICANT:** Sam Carroll; Carroll Consulting Group, Inc.

CASE NUMBER: P2022-051; Final Plat for Lot 1, Block G, Lake Rockwall Estates East Addition

#### **SUMMARY**

Consider a request by Sam Carroll of Carroll Consulting Group, Inc. on behalf of Erick Cruz Mendoza for the approval of a <u>Final Plat</u> for Lot 1, Block G, Lake Rockwall Estates East Addition being a 0.1652-acre parcel of land identified as Lot 873-A of Rockwall Lake Estates #2 Addition, City of Rockwall, Rockwall County, Texas, zoned Planned Development District 75 (PD-75) for Single-Family 7 (SF-7) District land uses, addressed as 481 Blanche Drive, and take any action necessary.

#### PLAT INFORMATION

- ☑ The applicant is requesting the approval of a <u>Final Plat</u> for a 0.1652-acre parcel of land (i.e. Lot 873A, Rockwall Lake Properties Development No. 2 Addition) for the purpose of adding easements to the existing platted lot to allow for the construction of a single-family home.
- The subject property was originally platted as Lot 873-A of the Rockwall Lake Properties Development No. 2 Addition, which was filed with Rockwall County on April 23, 1968. On February 17, 2009, the subject property -- along with the rest of the Lake Rockwall Estates Subdivision -- was annexed into the City of Rockwall by Ordinance No. 09-07. At the time of annexation, two (2) manufactured homes were situated on the subject property. On September 21, 2009, the City Council rezoned the Lake Rockwall Estates Subdivision from an Agricultural (AG) District to Planned Development District 75 (PD-75) [Ordinance No. 09-37] for Single-Family 7 (SF-7) District land uses. On January 4, 2016, the City Council amended Planned Development District 75 (PD-75) with Ordinance No. 16-01, which made minor changes to the Consideration of a Special Request section of the ordinance. Based on aerial imagery, at some point between March 31, 2011 and April 4, 2012, the two (2) manufactured homes situated on the subject property were demolished. The subject property has remained vacant since this demolition. On September 8, 2020, the City Council approved a Specific Use Permit (SUP) under Ordinance No. 20-36 [i.e. Case No. Z2020-032] for the purpose of allowing the construction of a single-family home on the subject property.
- ☑ The surveyor has completed the majority of the technical revisions requested by staff, and this <u>Final Plat</u>-- conforming to the requirements for plats as stipulated by the Subdivision Ordinance in the Municipal Code of Ordinances -- is recommended for conditional approval pending the completion of final technical modifications and submittal requirements.
- ☑ Conditional approval of this *Final Plat* by the City Council shall constitute approval subject to the conditions stipulated in the *Conditions of Approval* section below.
- ☑ With the exception of the items listed in the *Conditions of Approval* section of this case memo, this plat is in substantial compliance with the requirements of the *Subdivision Ordinance* in the Municipal Code of Ordinances.

#### **CONDITIONS OF APPROVAL**

If City Council chooses to approve of a *Final Plat* for the *Lot 1, Block G, Lake Rockwall Estates East Addition*, staff would propose the following conditions of approval:

- (1) All technical comments from City Staff (*i.e. Engineering, Planning and Fire Department*) shall be addressed prior to submittal of civil engineering plans;
- (2) Any construction resulting from the approval of this <u>Final Plat</u> shall conform to the requirements set forth by the Unified Development Code (UDC), the International Building Code (IBC), the Rockwall Municipal Code of Ordinances, city adopted engineering and fire codes and with all other applicable regulatory requirements administered and/or enforced by the state and federal government.

#### PLANNING AND ZONING COMMISSION

On October 25, 2022, the Planning and Zoning Commission approved a motion to recommend approval of the *Final Plat* by a vote of 7-0.



NOTARY PUBLIC IN AND FOR THE STATE OF TEXAS

### **DEVELOPMENT APPLICATION**

City of Rockwall Planning and Zoning Department 385 S. Goliad Street Rockwall, Texas 75087

STA	FF	USE	ONLY	
-----	----	-----	------	--

PLANNING & ZONING CASE NO.

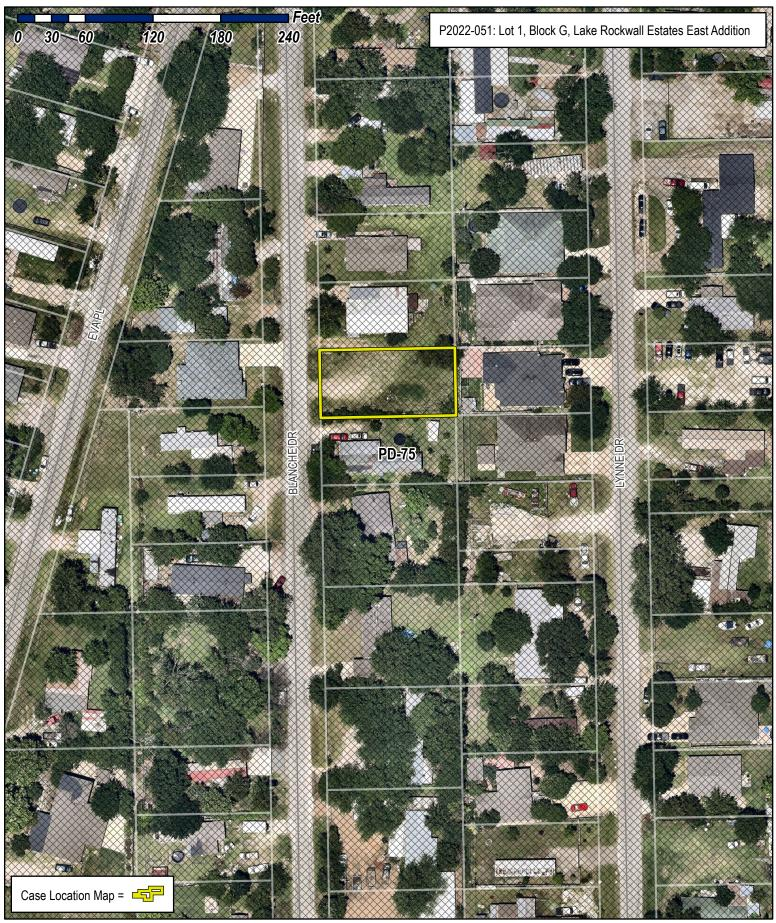
NOTE: THE APPLICATION IS NOT CONSIDERED ACCEPTED BY THE CITY UNTIL THE PLANNING DIRECTOR AND CITY ENGINEER HAVE SIGNED BELOW.

DIRECTOR OF PLANNING:

CITY ENGINEER:

PLEASE CHECK THE APPRO	PRIATE BOX BELOW TO INDICATE THE TYPE	OF DEVELOPMENT RE	EQUEST ISELECT ONLY ONE BOX1		
PLATTING APPLICATION FEES:  ☐ MASTER PLAT (\$100.00 + \$15.00 ACRE) ¹ ☐ PRELIMINARY PLAT (\$200.00 + \$15.00 ACRE) ¹ ☐ FINAL PLAT (\$300.00 + \$20.00 ACRE) ¹ ☐ AMENDING OR MINOR PLAT (\$150.00) ☐ PLAT REINSTATEMENT REQUEST (\$100.00)  SITE PLAN APPLICATION FEES: ☐ SITE PLAN (\$250.00 + \$20.00 ACRE) ¹ ☐ AMENDED SITE PLAN/ELEVATIONS/LANDSCAPING PLAN (\$100.00)		ZONING APPLI  ZONING CH  SPECIFIC U  PD DEVELO  OTHER APPLIO  TREE REMO  VARIANCE I  NOTES: IN DETERMINING PER ACRE AMOUNT  A \$1,000.00 FEE	ZONING APPLICATION FEES:  ZONING CHANGE (\$200.00 + \$15.00 ACRE) 1  SPECIFIC USE PERMIT (\$200.00 + \$15.00 ACRE) 1  DD DEVELOPMENT PLANS (\$200.00 + \$15.00 ACRE) 1  OTHER APPLICATION FEES:  TREE REMOVAL (\$75.00)  VARIANCE REQUEST/SPECIAL EXCEPTIONS (\$100.00) 2  NOTES:  IN DETERMINING THE FEE, PLEASE USE THE EXACT ACREAGE WHEN MULTIPLYING BY THE PER ACRE AMOUNT. FOR REQUESTS ON LESS THAN ONE ACRE, ROUND UP TO ONE (1) ACRE.  A \$1,000.00 FEE WILL BE ADDED TO THE APPLICATION FEE FOR ANY REQUEST THAT INVOLVES CONSTRUCTION WITHOUT OR NOT IN COMPLIANCE TO AN APPROVED BUILDING		
PROPERTY INFORMA	TION [PLEASE PRINT]				
ADDRESS 48	81 Blanche Drive, Rockwall, TX				
SUBDIVISION RO	ockwall Lake Properties Developm	ent No. 2	LOT 873-A BLOCK		
GENERAL LOCATION Ea	ast side of Blanche Drive, south of	Evans Drive			
ZONING, SITE PLAN	AND PLATTING INFORMATION [PLEAS	SE PRINT]			
	D-075	CURRENT USE	VACANT		
PROPOSED ZONING PE	D-075	PROPOSED USE	RESIDENTIAL		
ACREAGE 0.	1652 LOTS [CURRENT	n 1	LOTS [PROPOSED] 1		
REGARD TO ITS APPROV RESULT IN THE DENIAL C	/AL PROCESS, AND FAILURE TO ADDRESS ANY OF OF YOUR CASE.	STAFF'S COMMENTS BY	SAGE OF <u>HB3167</u> THE CITY NO LONGER HAS FLEXIBILITY WITH Y THE DATE PROVIDED ON THE DEVELOPMENT CALENDAR WILL		
OWNER/APPLICANT/A	AGENT INFORMATION [PLEASE PRINT/CH				
	K CRUZ MENDOZA		CARROLL CONSULTING GROUP, INC		
CONTACT PERSON	ANDVC LANE		SAM CARROLL		
ADDRESS 4100	O ANDYS LANE	ADDRESS	P.O. BOX 11		
CITY, STATE & ZIP PARK	KER, TX 75002	CITY, STATE & ZIP	LAVON, TX 75166		
PHONE 469-	781-6380		469-600-2571		
E-MAIL SHAF	RKCONSTRUCT@YAHOO.COM	E-MAIL	ORDERS@LANDSURVEYTX.COM		
STATED THE INFORMATION ON THE STATE OF THE S	D AUTHORITY, ON THIS DAY PERSONALLY APPEARE THIS APPLICATION TO BE TRUE AND CERTIFIED THE  E OWNER FOR THE PURPOSE OF THIS APPLICATION; AI  TO COVER THE COST OF THIS APPLICATION, HA  20 22 BY SIGNING THIS APPLICATION. I	D <u>Erick Cru</u> : FOLLOWING:  LL INFORMATION SUBMIT. SE BEEN PAID TO THE CITY SEE THAT THE CITY OF PO	2 Mendo2A [OWNER] THE UNDERSIGNED, WHO TED HEREIN IS TRUE AND CORRECT; AND THE APPLICATION FEE OF YOF ROCKWALL ON THIS THE DAY OF		
SUBMITTED IN CONJUNCTION WITH	N THIS APPLICATION TO THE PUBLIC. THE CITY IS H THIS APPLICATION, IF SUCH REPRODUCTION IS ASSO	: ALSO AUTHORIZED AND DCIATED OR IN RESPONSE	D PERMITTED TO REPRODUCE ANY COPYRIGHTED INFORMATION TO A REQUEST FOR PUBLIC INFORMATION		
GIVEN UNDER MY HAND AND SE	AL OF OFFICE ON THIS THE $\frac{5^{th}}{}$ DAY OF $\frac{0c}{}$	tober 202	CHRISTI PHILLIPS Notary Public, State of Texas		

Notary ID 1201277





## City of Rockwall Planning & Zoning Department 385 S. Goliad Street

Planning & Zoning Department 385 S. Goliad Street Rockwall, Texas 75032 (P): (972) 771-7745 (W): www.rockwall.com The City of Rockwall GIS maps are continually under development and therefore subject to change without notice. While we endeavor to provide timely and accurate information, we make no guarantees. The City of Rockwall makes no warranty, express or implied, including warranties of merchantability and fitness for a particular purpose. Use of the information is the sole responsibility of the user.



- 1. Located in the City of Rockwall, Texas
- 2. It shall be the policy of the City of Rockwall to withhold issuing building permits until all streets, water, sewer and storm drainage systems have been accepted by the City. The approval of a plat by the City does not constitute any representation, assurance or guarantee that any building within such plat shall be approved, authorized or permit therefore issued, as required under Ordinance 83-54.
- 3. Property owner shall be responsible for maintaining, repairing, and replacing all systems within the drainage and detention easements.
- 4. Bearings based on the east line of Rockwall Lake Properties, Cabinet A. Slide 79 (S00'30'00"W)
- 5. State plain coordinates based on NAD 83. Texas North Central 4202. US Survey Feet.

Notice: Selling a portion of this addition by metes and bounds is a violation of City ordinance and State law, and is subject to fines and withholding of utilities and building permits.

#### FLOOD NOTE:

According to my interpretations of Community Panel No. 48397C0040L, dated September 26, 2008, of the National Flood Insurance Rate Maps for Rockwall County, Texas, all of the subject property lies within Zone "X" and is not shown to be within a special flood hazard area. This statement does not imply that the property and/or structures thereon will be free from flooding or flood damage. On rare occasions, greater floods can and will occur and flood heights may be increased by man-made or natural causes. This flood statement shall not create liability on the part of the surveyor.

#### SURVEYOR CERTIFICATE

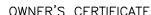
#### KNOW ALL MEN BY THESE PRESENTS:

That I, James Bart Carroll, do hereby certify that I prepared this plat from an actual and accurate survey of the land, and that the corner monuments shown thereon as set were properly placed under my personal supervision.

Preliminary, this document shall not be recorded for any purpose and shall not be used or viewed or relied upon as a final survey document.

James Bart Carroll

Texas Registered Professional Land Surveyor No. 5129



STATE OF TEXAS COUNTY OF ROCKWALL

Whereas, Erick Cruz Mendoza, is the owner of a tract of land situated in the Glover Wells Survey, Abstract No. 219, City of Rockwall, Rockwall County, Texas, and being all of Lot 873A of Rockwall Lake Properties Development No. 2, an addition to the City of Rockwall, Texas, according to the plat thereof recorded in Cabinet A, Slide 79, Plat Records, Rockwall County, Texas and as conveyed to Erick Cruz Mendoza by deed recorded in Instrument No. 20220000000474, Official Public Records, Rockwall County, Texas, and being shown on this plat for the purposes stated and for the mutual use and more particularly described as follows:

Beginning at a 1/2" iron pin found with yellow cap stamped "RHODES SURVEYING" on the east right-of-way line of Blanche Drive (50' R.O.W.) and for the southeast corner of said Lot 873A and the northwest corner of Lot 874A;

Thence, North 00.30'00" East, along the east right-of-way line of Blanche Drive (50' R.O.W.) and the west line of said Lot 873A, a distance of 60.00 feet to a 1/2" iron pin found with red cap stamped "RPLS 4888" for the northwest corner of said Lot 873A and the southwest corner of Lot 872A:

Thence, South 89'30'00" East, along the north line of said Lot 873A and the south line of said Lot 872A, a distance of 120.00 feet to a 1/2" iron pin found with red cap stamped "RPLS 4888" for the northeast corner of said Lot 873A, the southeast corner of said Lot 872A, the southwest corner of Lot 937A and the northwest corner of Lot 936A;

Thence, South 00.30'00" West, along the eats line of said Lot 873A and the west line of said Lot 936A, a distance of 60.00 feet to a 1/2" iron pin found with red cap stamped "RPLS 4888" for the southeast corner of said Lot 873A, the southwest corner of said Lot 936A, the northwest corner of Lot 935A and the northeast corner of said Lot 874A;

Thence, North 89'30'00" West, along the south line of said Lot 873A and the north line of said Lot 874A, a distance of 120.00 feet to the Point of Beginning and containing 7.200 square feet or 0.1652 acres of land.

WITNESS, my hand, this the \_\_\_\_ day of \_\_\_\_\_\_, 2022.

Frick Cruz Mendoza, Owner

STATE OF TEXAS COUNTY OF COLLIN

BEFORE ME, the undersigned authority, a Notary Public in and for the State of Texas on this date personally appeared Erick Cruz Mendoza, known to me to be the person whose name is subscribed to the foregoing instrument and acknowledged to me that he executed the same for purpose and considerations therein stated.

GIVEN UNDER MY HAND AND SEAL OF OFFICE, THIS \_\_\_\_ DAY OF \_\_\_\_\_, 2022.

Notary Public for the State of Texas My Commission expires \_\_\_\_\_\_

APPROVED

Planning and Zoning Commission Chairman

I hereby certify that the above and foregoing plat of an addition to the City of Rockwall, Texas, was approved by the City Council of the City of Rockwall on the \_\_\_\_\_ day of

This approval shall be invalid unless the approved plat for such addition is recorded in the office of the County Clerk of Rockwall, County, Texas, within one hundred eighty (180) days from said date of final approval.

WITNESS OUR HANDS, this \_\_\_\_ day of \_\_\_\_\_\_, 20\_\_\_\_.

Mayor, City of Rockwall City Secretary

City Engineer

GRAPHIC SCALE ( IN FEET ) 1 inch = 30 ft.

THE PURPOSE OF THIS PLAT IS TO ADD BUILDING LINES AND EASEMENTS TO THE EXISTING PLATTED LOT.

**OWNER:** ERICK CRUZ MENDOZA 4100 ANDYS LANE PARKER, TEXAS 75002 NOW, THEREFORE, KNOW ALL MEN BY THESE PRESENTS:

I, the undersigned owner of the land shown on this plat, and designated herein as ROCKWALL LAKE PROPERTIES DEVELOPMENT NO. 2 LOT 873A-R, a subdivision to the City of Rockwall, Texas, and whose name is subscribed hereto, hereby dedicate to the use of the public forever all streets, alleys, parks, water courses, drains, easements and public places thereon shown on the purpose and consideration therein expressed. further certify that all other parties who have a mortagae or lien interest in the ROCKWALL LAKE PROPERTIES DEVELOPMENT NO. 2 LOT 873A-R subdivision have been notified and signed this plat. I understand and do hereby reserve the easement strips accommodation of all utilities desiring to use or using same. I also understand the

- (1) No buildings shall be constructed or placed upon, over, or across the utility easements as described herein.
- (2) Any public utility shall have the right to remove and keep removed all or part of any buildings, fences, trees, shrubs, or other growths or improvements which in any way endanger or interfere with construction, maintenance or efficiency of their respective system on any of these easement strips; and any public utility shall at all times have the right of ingress or egress to, from and upon the said easement strips for purpose of construction, reconstruction, inspecting, patrolling, maintaining, and either adding to or removing all or part of their respective system without the necessity of, at any time, procuring the permission of anyone.
- (3) The City and County of Rockwall will not be responsible for any claims of any nature resulting from or occasioned by the establishment of grade of streets in the
- (4) The developer and subdivision engineer shall bear total responsibility for storm drain improvements.
- (5) The developer shall be responsible for the necessary facilities to provide drainage patterns and drainage controls such that properties within the drainage area are not adversely affected by storm drainage from the development.
- (6) No house dwelling unit, or other structure shall be constructed on any lot in this addition by the owner or any other person until the developer and/or owner has complied with all requirements of the Subdivision Rules and Regulations of the City of Rockwall regarding improvements with respect to the entire block on the street or streets on which property abuts, including the actual installation of streets with the required base and paving, curb and gutter, water and sewer, drainage structures, storm structures, storm sewers, and alleys, all according to the specifications required by the Interlocal Cooperation Agreement for Subdivision Regulation in the Extraterritorial Jurisdiction of a Municipality entered into by the City and County of Rockwall; or

Until an escrow deposit, sufficient to pay for the cost of such improvements, as determined by the County's chosen engineer and/or County Administrator, computed on a private commercial rate basis, has been made with the County, accompanied by an agreement signed by the developer and/or owner, authoring the City and County to make such improvements at prevailing private commercial rates, or have the same made by a contractor and pay for the same out of the escrow deposit, should the developer and/or owner fail or refuse to install the required improvements with the time stated in such written agreement, but in no case shall the City of County by obligated to make such improvements itself. Such deposit may be used by the owner and/or developer as progress payments as the work progresses in making such improvements by making certified requisitions to the City and County, supported by evidence of work done: or

Until the developer and/or owner files a corporate surety bond with the County in a sum equal to the cost of such improvements for the designated area, guaranteeing the installation thereof within the time stated in the bond, which time shall be fixed by the Commissioner's Court of Rockwall County.

I further acknowledge that the dedications and/or exaction's made herein are proportional to the impact of the Subdivision upon the public services required in order that the development will comport with the present and future growth needs of the County: I. my successors and assigns hereby waive any claim, damage, or cause of action that I may have as a result of the dedication of exactions made herein.

## <u>REPLAT</u>

LOT 873A-R

### ROCKWALL LAKE PROPERTIES DEVELOPMENT NO. 2

Being a replat of Lot 873A Rockwall Lake Properties Development No. 2 Being a 0.1652 Acres (7,200 S.F.) Cabinet A, Slide 79, P.R.R.C.T.

Situated within the Glover Wells Survey, Abstract No. 219 City of Rockwall, Rockwall County, Texas

Case No.:

		JLTING GROUP, I	
P.O. BOX 11 LAVON, TEXAS	972-742-4 75166	411 TBPELS REGISTRATIO TEXAS FIRM REGISTRATIO	
JOB No.	SCALE:	DATE PREPARED:	DRAWN BY:
3214-22	1"=30'	SEPTEMBER 20, 2022	<b>℃</b> 34



#### **MEMORANDUM**

TO: Mary Smith, City Manager

CC: Honorable Mayor and City Council

FROM: Ryan Miller, Director of Planning and Zoning

DATE: November 7, 2022

SUBJECT: P2022-052; FINAL PLAT FOR LOTS 1-14, BLOCK A, CREEKSIDE

**COMMONS ADDITION** 

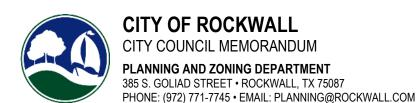
Attachments
Case Memo
Development Application
Location Map
Final Plat
Treescape Plan
Closure Report

#### Summary/Background Information

Consider a request by Keaton Mai of the Dimension Group on behalf of Justin Webb of Rockwall 205 Investors, LLC and Michael Hampton of 549 Crossing, LP for the approval of a *Final Plat* for Lots 1-14, Block A, Creekside Commons being a 34.484-acre tract of land identified as Tracts 17-5 of the W. W. Ford Survey, Abstract No. 80, City of Rockwall, Rockwall County, Texas, zoned Commercial (C) District, situated within the SH-205 Overlay (SH-205 OV) District, generally located at east of the intersection of S. Goliad Street [SH-205] and S. FM-549, and take any action necessary.

#### **Action Needed**

The City Council is being asked to approve, approve with conditions, or deny the proposed *Final Plat*.



TO: Mayor and City Council

DATE: November 7, 2022

**APPLICANT:** Keaton Mai; *Dimension Group* 

CASE NUMBER: P2022-052; Final Plat for Lots 1-14, Block A, Creekside Commons Addition

#### **SUMMARY**

Consider a request by Keaton Mai of the Dimension Group on behalf of Russell Phillips of Rockwall 205 Investors, LLC for the approval of a <u>Final Plat</u> for Lots 1-14, Block A, Creekside Commons being a 34.484-acre tract of land identified as Tracts 17-5 of the W. W. Ford Survey, Abstract No. 80, City of Rockwall, Rockwall County, Texas, zoned Commercial (C) District, situated within the SH-205 Overlay (SH-205 OV) District, generally located at east of the intersection of S. Goliad Street [SH-205] and S. FM-549, and take any action necessary.

#### **PLAT INFORMATION**

- ☑ The applicant is requesting the approval of a <u>Final Plat</u> for a 34.484-acre tract of land (*i.e. Tracts 17-5 & 17-8 of the W. W. Ford Survey, Abstract No. 80*) for the purpose of creating fourteen (14) non-residential lots (*i.e. Lots 1-14, Block A, Creekside Commons Addition*) to facilitate the future development of the property. The proposed <u>Final Plat</u> conforms to the preliminary plat [Case No. P2022-030] approved by the City Council on July 5, 2022.
- ☑ The subject property was annexed on May 19, 1986 by *Ordinance No. 86-37* [A1986-005]. On March 4, 2013, the City Council approved a zoning case [Case No. Z2013-002] rezoning the subject property from an Agricultural (AG) District to a Commercial (C) District. A preliminary plat [Case No. P2021-027] was approved by the City Council on June 7, 2021. This preliminary plat was amended by the City Council through Case No. P2022-030 on July 5, 2022.
- ☑ The surveyor has completed the majority of the technical revisions requested by staff, and this plat -- conforming to the requirements for plats as stipulated by the Chapter 38, Subdivisions, of the Municipal Code of Ordinances -- is recommended for conditional approval pending the completion of final technical modifications and submittal requirements.
- ☑ Conditional approval of this *Final Plat* by the City Council shall constitute approval subject to the conditions stipulated in the *Conditions of Approval* section below.
- ☑ With the exception of the items listed in the *Conditions of Approval* section of this case memo, this plat is in substantial compliance with the requirements of Chapter 38, *Subdivisions*, of the Municipal Code of Ordinances.

#### **CONDITIONS OF APPROVAL**

If the City Council chooses to approve the <u>Final Plat</u> for Lots 1-14, Block A, Creekside Commons Addition, staff would propose the following conditions of approval:

- (1) All technical comments from the Engineering, Planning and Fire Departments shall be addressed prior to the filing of this plat; and,
- (2) Any construction resulting from the approval of this <u>Final Plat</u> shall conform to the requirements set forth by the Unified Development Code (UDC), the International Building Code (IBC), the Rockwall Municipal Code of Ordinances, city adopted engineering and fire codes and with all other applicable regulatory requirements administered and/or enforced by the state and federal government.

# PLANNING AND ZONING COMMISSION On October 25, 2022, the Planning and Zoning Commission approved a motion to recommend approval of the final plat by a vote of 7-0.



### DEVELOPINIENT APPLICATION

City of Rockwall Planning and Zoning Department 385 S. Goliad Street Rockwall, Texas 75087

STAFF	USE	(

PLANNING & ZUNING CASE NO.

P2022-052

<u>NOTE:</u> THE APPLICATION IS NOT CONSIDERED ACCEPTED BY THE CITY UNTIL THE PLANNING DIRECTOR AND CITY ENGINEER HAVE SIGNED BELOW

DIRECTOR OF PLANNING:

CITY ENGINEER:

PLEASE CHECK THE	APPROPRIATE BOX BELOW TO INDI	CATE THE TYPE O	F DEVELOPMENT RE	QUEST [SELEC	T ONLY ONE BOX	<i>]</i> :	
☐ PRELIMINARY ☑ FINAL PLAT (\$3 ☐ REPLAT (\$300.) ☐ AMENDING OR ☐ PLAT REINSTA  SITE PLAN APPLI ☐ SITE PLAN (\$25	(\$100.00 + \$15.00 ACRE) 1 PLAT (\$200.00 + \$15.00 ACRE) 1 300.00 + \$20.00 ACRE) 1 00 + \$20.00 ACRE) 1 R MINOR PLAT (\$150.00) TEMENT REQUEST (\$100.00)	PLAN (\$100.00)	☐ ZONING CH ☐ SPECIFIC L ☐ PD DEVELC OTHER APPLII ☐ TREE REMO ☐ VARIANCE NOTES: ☐ IN DETERMINING PER ACRE AMOUNT ? A \$1,000.00 FEE	JSE PERMIT (\$20 DPMENT PLANS CATION FEES: DVAL (\$75.00) REQUEST/SPEC THE FEE, PLEASE US FOR REQUESTS ON WILL BE ADDED TO	+ \$15.00 ACRE) 1 10.00 + \$15.00 ACR (\$200.00 + \$15.00 EXCEPTIONS E THE EXACT ACREAG LESS THAN ONE ACRE, THE APPLICATION F R NOT IN COMPLIANCE	ACRE) 1  (\$100.00) 2  E WHEN MULTIPL ROUND UP TO E	NE (1) ACRE.
PROPERTY INFO	ORMATION [PLEASE PRINT]						
ADDRES	s <b>TBD</b>						
SUBDIVISION	N Creekside Commons			LOT	1-14	BLOCK	Α
GENERAL LOCATION	NEC of FM 549 and H	WY 205, Ro	ckwall, TX 75	032			
ZONING, SITE PI	LAN AND PLATTING INFORI	WATION (PLEASE	PRINTI				
CURRENT ZONING			CURRENT USE	Undeve	loped		
PROPOSED ZONING			PROPOSED USE				
ACREAGE	0.4.40.4	LOTS [CURRENT]	1		rs [proposed]	14	
REGARD TO ITS	D. PLATS: BY CHECKING THIS BOX YOU APPROVAL PROCESS, AND FAILURE TO DENIAL OF YOUR CASE.	ACKNOWLEDGE TH ADDRESS ANY OF S	NAT DUE TO THE PASS TAFF'S COMMENTS B	SAGE OF <u>HB3167</u> Y THE DATE PRO	THE CITY NO LON /IDED ON THE DEV	IGER HAS FLE 'ELOPMENT C	EXIBILITY WITH ALENDAR WILL
OWNER/APPLIC	ANT/AGENT INFORMATION	[PLEASE PRINT/CHE	CK THE PRIMARY COI	NTACT/ORIGINAL	SIGNATURES ARE I	REQUIRED1	
☐ OWNER	549 Crossing LP		☑ APPLICANT	The Dimer	nsion Group	)	
CONTACT PERSON	Michael Hampton		CONTACT PERSON		ANGENY MAN CONTRACTOR STATE MAY NOT		
ADDRESS	10755 Sandhill Rd		ADDRESS	10755 Sa	ndhill Rd		
CITY, STATE & ZIP	Dallas, TX 75238		CITY, STATE & ZIP	Dallas, T	K 75238		
PHONE	214-271-4630		PHONE	214-600-			
E-MAIL	mhampton@prudentdev	elopment.co	m E-MAIL	kmai@dir	mensiongro	up.com	
			1000 (100 (100 (100 (100 (100 (100 (100			mp.00111	

NOTARY VERIFICATION [REQUIRED]

BEFORE ME, THE UNDERSIGNED AUTHORITY, ON THIS DAY PERSONALLY APPEARED MICHAEL COMPTON [OWNER] THE UNDERSIGNED, WHO STATED THE INFORMATION ON THIS APPLICATION TO BE TRUE AND CERTIFIED THE FOLLOWING:

GIVEN UNDER MY HAND AND SEAL OF OFFICE ON THIS THE

OWNER'S SIGNATURE

NOTARY PUBLIC IN AND FOR THE STATE OF TEXAS

\*\*

KATHY BOWEN
My Notary ID # 10331063
Expires October 23, 2023

MY COMMISSION EXPIRES

10 23 23



#### **DEVELOPMENT APPLICATION**

PLEASE CHECK THE APPROPRIATE BOX BELOW TO INDICATE THE TYPE OF DEVELOPMENT REQUEST [SELECT ONLY ONE BOX]

City of Rockwall Planning and Zoning Department 385 S. Goliad Street Rockwall, Texas 75087

STAFF USE ONLY -

PLANNING & ZONING CASE NO.

p2022-052

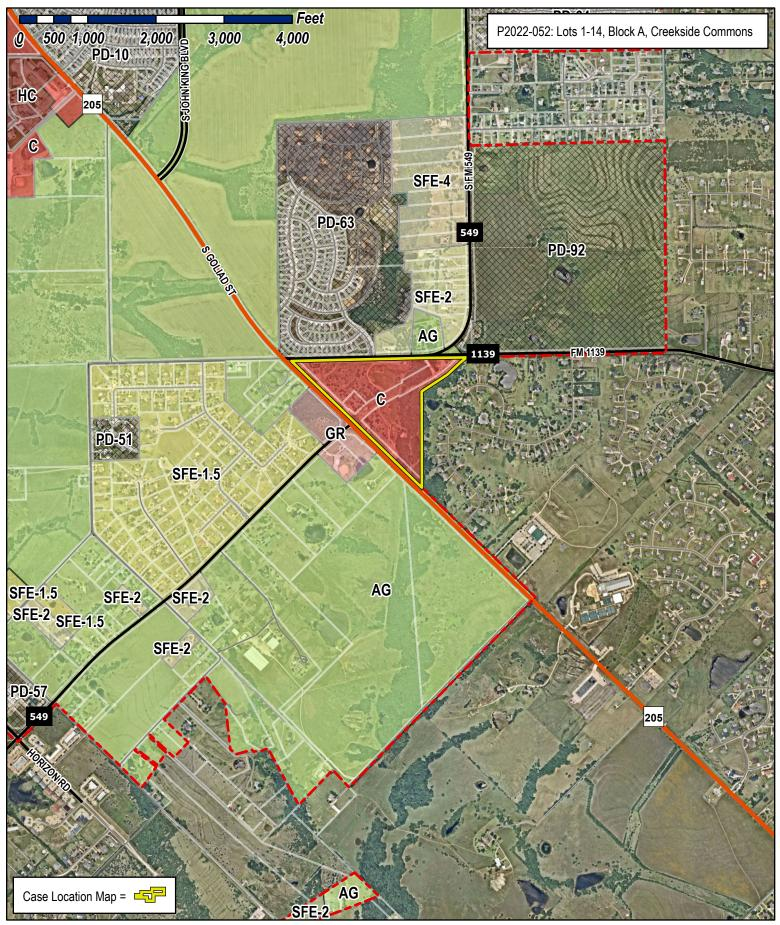
<u>NOTE:</u> THE APPLICATION IS NOT CONSIDERED ACCEPTED BY THE CITY UNTIL THE PLANNING DIRECTOR AND CITY ENGINEER HAVE SIGNED BELOW.

DIRECTOR OF PLANNING:

CITY ENGINEER:

ZONING APPLICATION FEES:

	☐ PRELIMINARY    IXI FINAL PLAT (\$3  ☐ REPLAT (\$300.)  ☐ AMENDING OR  ☐ PLAT REINSTA	(\$100.00 + \$15.00 ACRE) 1 PLAT (\$200.00 + \$15.00 ACRE) 1 800.00 + \$20.00 ACRE) 1 00 + \$20.00 ACRE) 1 MINOR PLAT (\$150.00) TEMENT REQUEST (\$100.00)		SPECIFIC US PD DEVELO OTHER APPLIC TREE REMO	ANGE (\$200.00 + SE PERMIT (\$200 PMENT PLANS (\$ CATION FEES:	0.00 + \$15.00 AC \$200.00 + \$15.00	CRE) 1 & 2 D ACRE) 1	
	SITE PLAN APPLI  SITE PLAN (\$25  AMENDED SITE	CATION FEES: 50.00 + \$20.00 ACRE) <sup>1</sup> E PLAN/ELEVATIONS/LANDSCAP	ing Plan (\$100.00)	1: IN DETERMINING 1 PER ACRE AMOUNT. 2: A \$1,000.00 FEE	THE FEE, PLEASE USE FOR REQUESTS ON L WILL BE ADDED TO UCTION WITHOUT OR	ESS THAN ONE ACR THE APPLICATION	E, ROUND UP TO C FEE FOR ANY RE	ONE (1) ACRE. QUEST THAT
PR	OPERTY INFO	ORMATION [PLEASE PRINT]						
	ADDRES	s TBD						
	SUBDIVISIO	N Creekside Commo	ons		LOT	1-14	BLOCK	Α
G	ENERAL LOCATIO	NEC of FM 549 an	d HWY 205, Roc	kwall, TX 75	032			
ZC	NING. SITE P	LAN AND PLATTING INF	ORMATION (PLEASE)	PRINT]				
	CURRENT ZONIN			CURRENT USE	Undevel	oped		
F	ROPOSED ZONIN	- 110		PROPOSED USE	Mixed u	se		
	ACREAG	04.404	LOTS [CURRENT]	1	LOT	S [PROPOSED]	14	
C	REGARD TO ITS	D PLATS: BY CHECKING THIS BOX APPROVAL PROCESS, AND FAILUR DENIAL OF YOUR CASE.	YOU ACKNOWLEDGE THA BE TO ADDRESS ANY OF ST	T DUE TO THE PASS AFF'S COMMENTS B	SAGE OF <u>HB3167</u> Y THE DATE PROV	THE CITY NO LO VIDED ON THE DE	ONGER HAS FL EVELOPMENT (	EXIBILITY WITH CALENDAR WILL
O	WNER/APPLIC	ANT/AGENT INFORMAT	ION [PLEASE PRINT/CHEC					
	☐ OWNER	Rockwall 205 Investo			The Dimer		ıp	
CC	ONTACT PERSON	Justin Webb	С	ONTACT PERSON				
	ADDRESS	1 Candlelite Trail		ADDRESS	10755 Sa	ndhill Rd		
С	ITY, STATE & ZIP	Heath, TX 75032		CITY, STATE & ZIP	Dallas, TX	K 75238		
	PHONE	469-446-7734		PHONE	214-600-	1152		
	E-MAIL	justinw@alturahome	s.com	E-MAIL	kmai@dir	mensiongr	oup.com	
BE	FORE ME. THE UNDE	ICATION [REQUIRED] ERSIGNED AUTHORITY, ON THIS DA' TION ON THIS APPLICATION TO BE T	Y PERSONALLY APPEARED RUE AND CERTIFIED THE F	Justin OLLOWING:	webb	[OWNER	7] THE UNDER	RSIGNED, WHO
S_	A LL	T I AM THE OWNER FOR THE PURPOS  TO COVER THE COST  TO COVER THE COST  OF THE COST  TO COVER THE COST  TO COST  TO COVER THE COST  TO COVER THE COST  TO COVER THE COST  TO COVER THE COST  TO	TOF THIS APPLICATION, HAS: THIS APPLICATION, I AGREE THE PUBLIC. THE CITY IS A	BEEN PAID TO THE CIT THAT THE CITY OF R LLSO AUTHORIZED AN	TY OF ROCKWALL O OCKWALL (I.E. "CIT ID PERMITTED TO	N THIS THE Y') IS AUTHORIZE REPRODUCE AN	D AND PERMIT	TED TO PROVIDE
GΝ	/EN UNDER MY HAN	D AND SEAL OF OFFICE ON THIS TH	Justin A	iqust 20	22 50	ARYPU	B. I.	
NC	DTARY PUBLIC IN AN	D FOR THE STATE OF TEXAS	Sodi Juna	Lebbqu	. MY COL	MISSION EXPIR	3-9.	2025
		DEVELOPMENT APPLICATION • CIT	Y OF ROCKWALL • 385 SOU	TH GOLIAD STREET •	ROCKWALL	ES 03-09	ON BRANGES	30

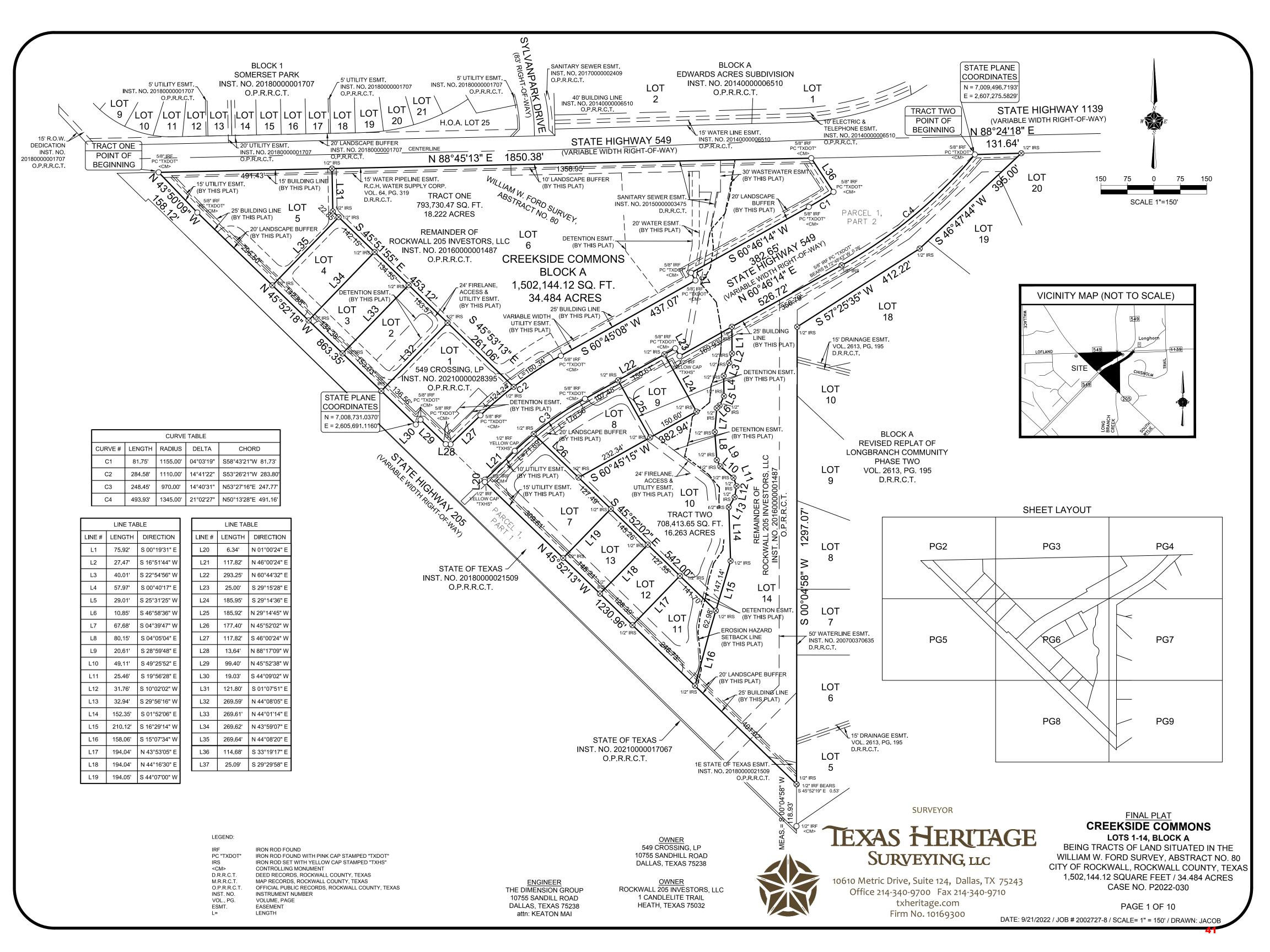


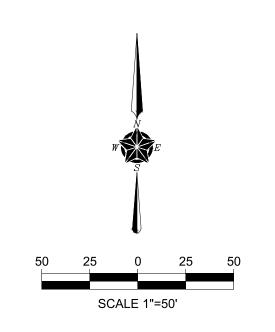


# City of Rockwall Planning & Zoning Department 385 S. Goliad Street

Planning & Zoning Department 385 S. Goliad Street Rockwall, Texas 75032 (P): (972) 771-7745 (W): www.rockwall.com The City of Rockwall GIS maps are continually under development and therefore subject to change without notice. While we endeavor to provide timely and accurate information, we make no guarantees. The City of Rockwall makes no warranty, express or implied, including warranties of merchantability and fitness for a particular purpose. Use of the information is the sole responsibility of the user.







LEGEND: IRF

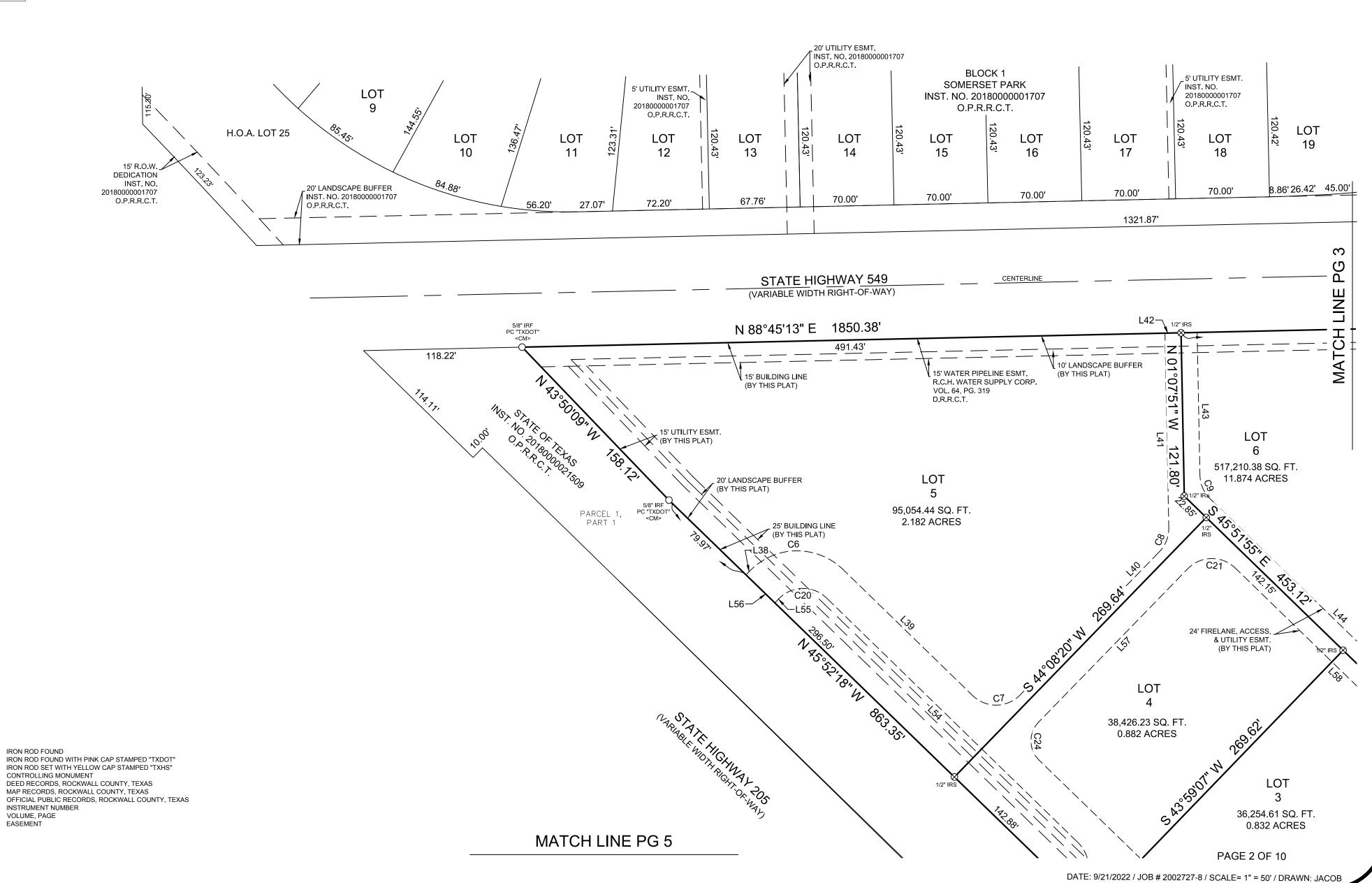
PC "TXDOT" IRS

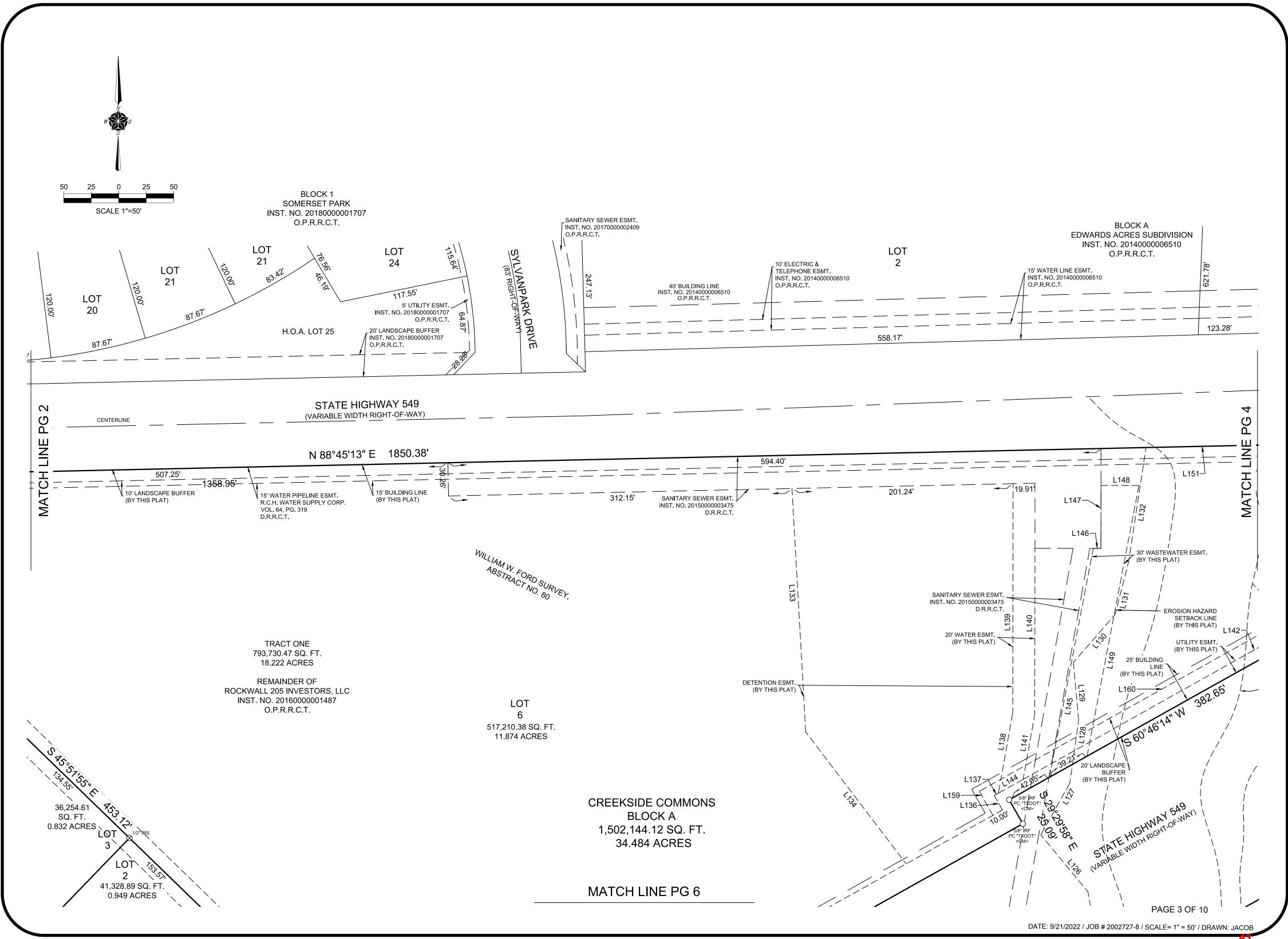
D.R.R.C.T.

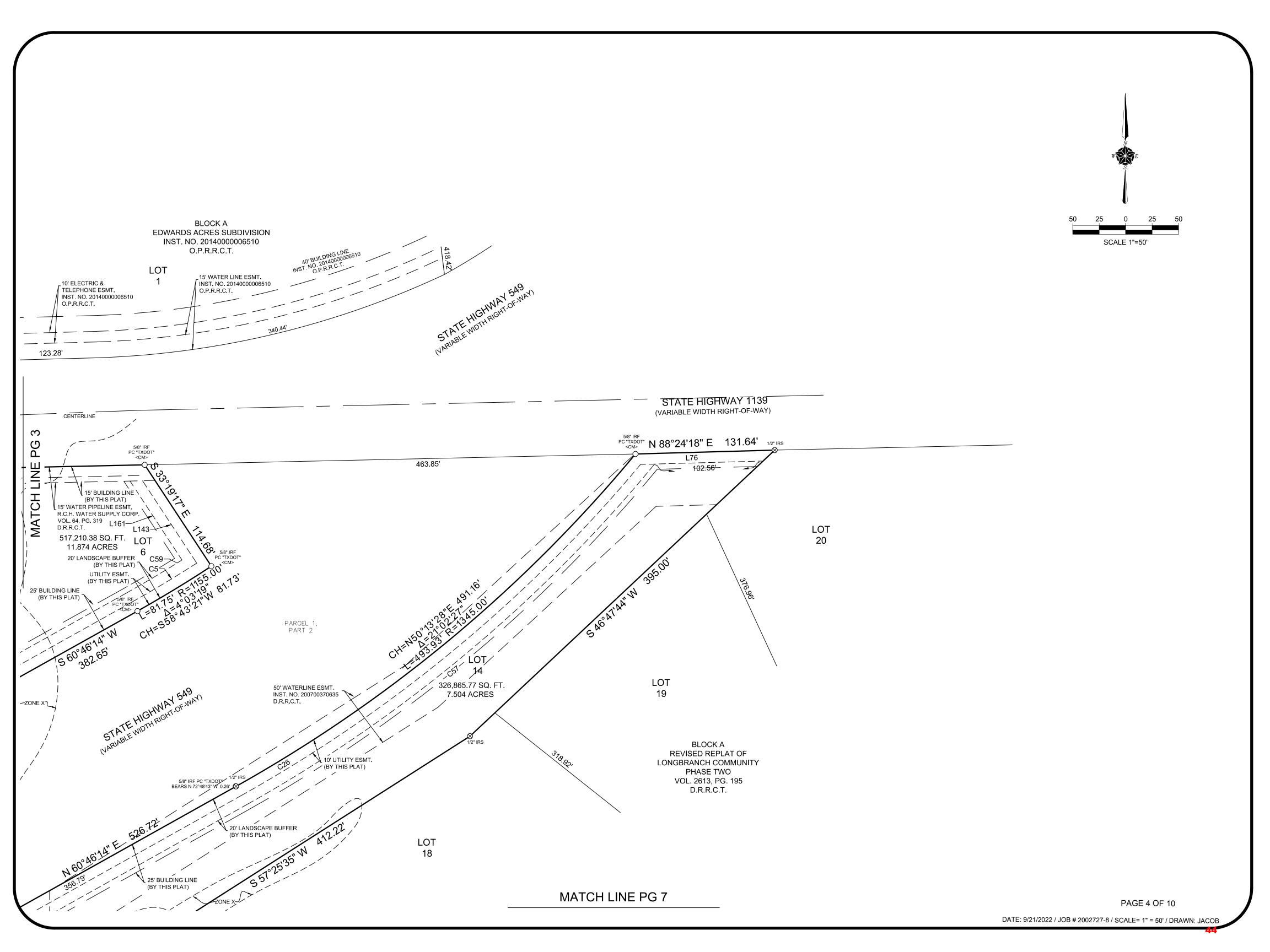
M.R.R.C.T.

O.P.R.R.C.T. INST. NO. VOL., PG. ESMT.

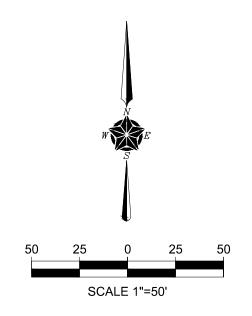
EASEMENT





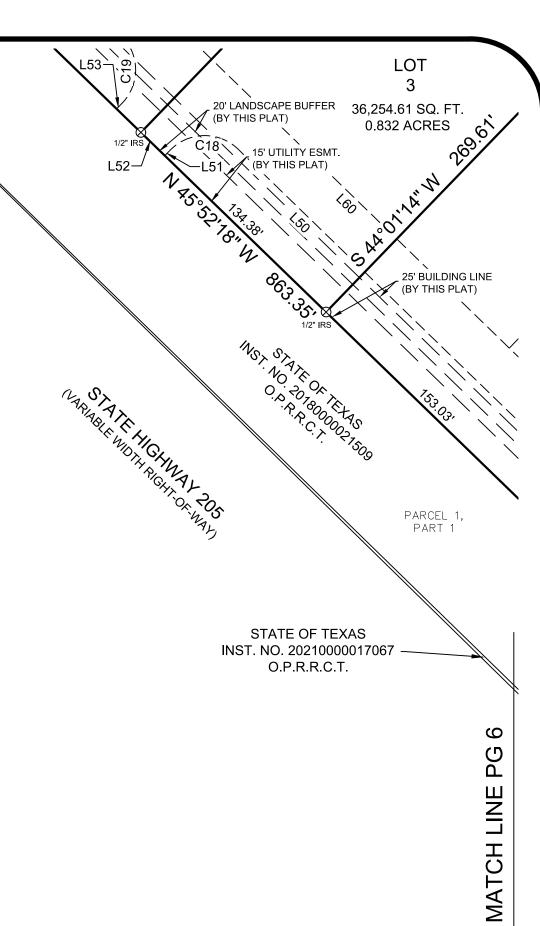


# MATCH LINE PG 2

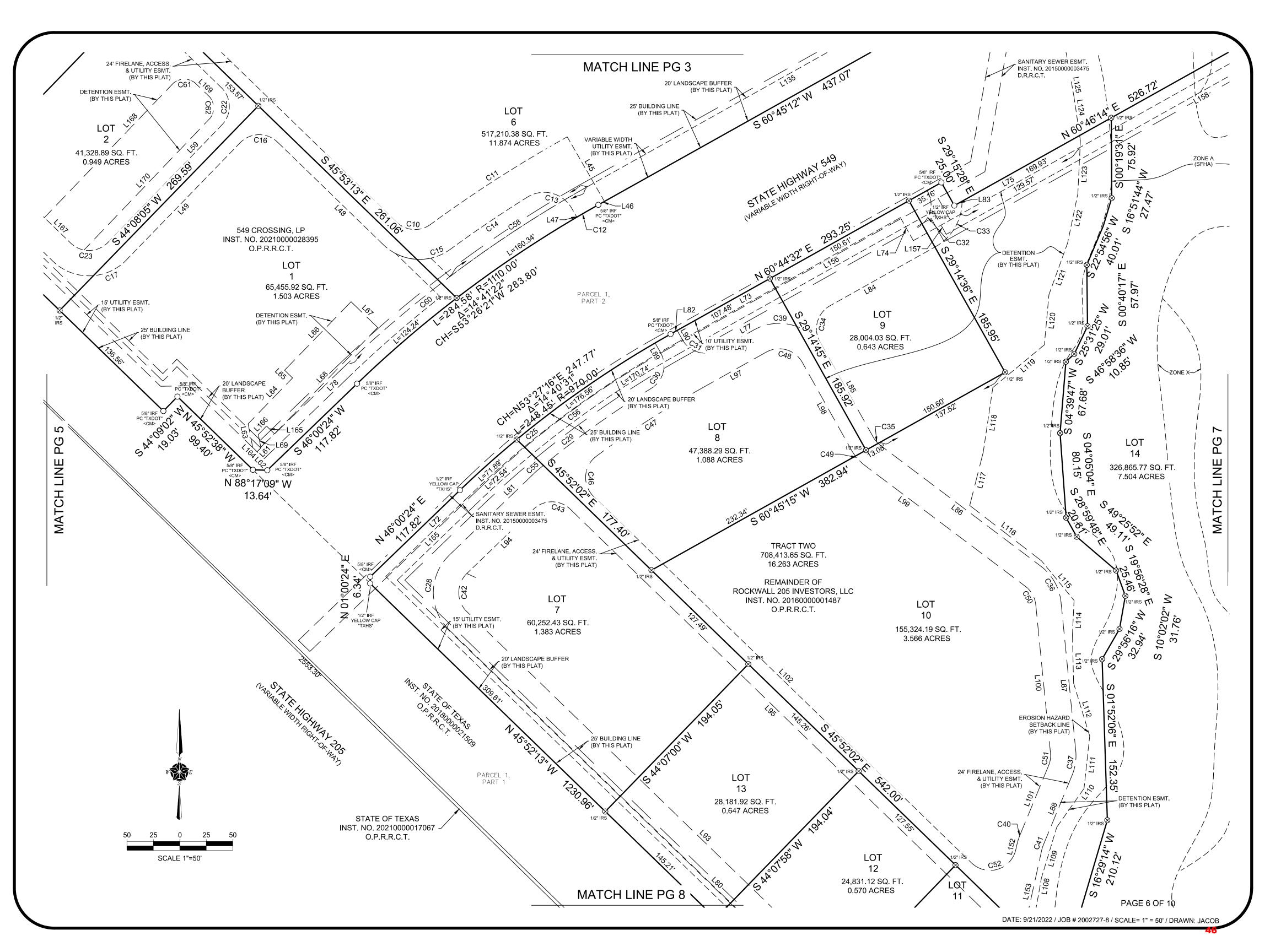


	EASEMENT CURVE TABLE			
CURVE#	LENGTH	RADIUS	DELTA	CHORD
C5	71.03'	1133.58'	3°35'25"	N58° 58' 31"E 71.02'
C6	76.97'	49.00'	90°00'00"	N89° 11' 59"E 69.30'
C7	39.27'	25.00'	90°00'00"	N89° 11' 59"E 35.36'
C8	19.78'	25.00'	45°19'50"	N21° 32' 04"E 19.27'
C9	19.52'	25.00'	44°44'04"	S23° 29' 53"E 19.03'
C10	35.08'	25.00'	80°24'27"	S86° 04' 08"E 32.28'
C11	153.50'	1217.83'	7°13'18"	N57° 20' 17"E 153.39'
C12	23.41'	1110.00'	1°12'29"	S60° 10' 48"W 23.41'
C13	48.20'	30.00'	92°03'14"	N75° 56' 55"W 43.18'
C14	88.11'	1187.83'	4°15'00"	S55° 53' 57"W 88.09'
C15	68.78'	49.00'	80°25'32"	S86° 00' 47"E 63.27'
C16	39.27'	25.00'	90°00'00"	S89° 08' 05"W 35.36'
C17	76.97'	49.00'	90°00'04"	S89° 08' 07"W 69.30'
C18	39.27'	25.00'	90°00'08"	S89° 08' 12"W 35.36'
C19	39.23'	25.00'	89°54'50"	N0° 50' 36"W 35.33'
C20	39.27'	25.00'	90°00'00"	S89° 11' 59"W 35.36'
C21	39.24'	25.00'	89°56'06"	S89° 10' 02"W 35.34'
C22	39.25'	25.00'	89°57'50"	N0° 53' 00"W 35.34'
C23	39.27'	25.00'	90°00'07"	N89° 07' 55"E 35.35'
C24	31.44'	20.00'	90°04'01"	S0° 50' 01"E 28.30'
C25	245.88'	945.72'	14°53'48"	N53° 27' 17"E 245.19'
C26	493.09'	1351.76'	20°54'00"	N50° 19' 14"E 490.36'
C27	60.45'	25.00'	138°32'33"	N64° 51' 30"E 46.76'
C28	78.58'	49.00'	91°53'04"	N0° 04' 19"E 70.43'
C29	133.03'	920.72'	8°16'42"	N54° 13' 42"E 132.91'
C30	38.37'	25.00'	87°56'32"	N14° 23' 47"E 34.71'
C31	39.13'	25.00'	89°40'59"	S74° 24' 58"E 35.26'
C32	39.26'	25.00'	89°59'07"	N15° 44' 59"E 35.35'
C33	52.14'	49.00'	60°57'43"	S30° 15' 41"W 49.71'

	EASEMENT CURVE TABLE			
CURVE#	LENGTH	RADIUS	DELTA	CHORD
C34	39.26'	25.00'	89°59'18"	S15° 44' 54"W 35.35'
C35	10.37'	25.00'	23°45'29"	S41° 07' 30"E 10.29'
C36	40.48'	49.00'	47°20'18"	S29° 20' 06"E 39.34'
C37	23.99'	49.00'	28°03'07"	S8° 21' 37"W 23.75'
C38	49.87'	49.00'	58°18'30"	N16° 42' 47"W 47.74'
C39	76.98'	49.00'	90°00'42"	N74° 15' 06"W 69.30'
C40	8.51'	49.00'	9°56'43"	N17° 24' 49"E 8.49'
C41	4.34'	25.00'	9°56'43"	S17° 24' 49"W 4.33'
C42	40.09'	25.00'	91°53'04"	S0° 04' 19"W 35.93'
C43	38.45'	25.00'	88°07'07"	N89° 55' 36"W 34.77'
C44	34.75'	25.00'	79°37'49"	N6° 03' 19"W 32.02'
C45	41.51'	49.00'	48°32'33"	N19° 51' 30"W 40.28'
C46	43.28'	25.00'	99°11'42"	S3° 43' 49"W 38.08'
C47	117.93'	896.72'	7°32'06"	S57° 08' 16"W 117.84
C48	39.28'	25.00'	90°00'42"	N74° 15' 06"W 35.36'
C49	20.32'	49.00'	23°45'29"	N41° 07' 30"W 20.17'
C50	20.66'	25.00'	47°20'18"	N29° 20' 06"W 20.07'
C51	12.24'	25.00'	28°03'07"	N8° 21' 37"E 12.12'
C52	53.10'	25.00'	121°41'30"	N73° 17' 13"E 43.67'
C53	14.41'	49.00'	16°51'15"	N4° 00' 51"E 14.36'
C54	7.35'	25.00'	16°51'14"	S4° 00' 51"W 7.33'
C55	3.48'	49.00'	4°04'30"	N48° 04' 06"E 3.48'
C56	243.28'	935.72'	14°53'48"	N53° 27' 17"E 242.60'
C57	505.55'	1361.76'	21°16'15"	N50° 08' 06"E 502.65'
C58	156.06'	1129.92'	7°54'49"	N56° 49' 37"E 155.94'
C59	60.32'	1123.58'	3°04'33"	N59° 13' 57"E 60.31'
C60	289.70'	1130.00'	14°41'20"	N53° 26' 20"E 288.91'
C61	21.28'	16.40'	74°21'51"	N88° 44' 26"E 19.82'
C62	21.31'	16.29'	74°56'11"	S1° 15' 34"E 19.82'



PAGE 5 OF 10



## MATCH LINE PG 4

EASEMENT LINE TABLE				
LENGTH	DIRECTION			
4.30'	N44°38'07"E			
134.96'	S45°48'01"E			
148.85'	N44°11'59"E			
145.12'	N1°07'51"W			
24.00'	N88°45'13"E			
106.59'	S1°07'51"E			
608.11'	S45°51'55"E			
70.46'	S29°55'18"E			
6.59'	S60°50'37"W			
9.73'	N29°55'18"W			
139.25'	N45°51'55"W			
154.63'	S44°08'05"W			
208.04'	N45°51'50"W			
4.00'	S44°06'49"W			
35.00'	N45°53'11"W			
4.12'	N44°06'49"E			
261.74'	N45°48'01"W			
4.45'	S44°11'59"W			
30.03'	N45°52'18"W			
159.66'	S44°11'59"W			
	LENGTH  4.30'  134.96'  148.85'  145.12'  24.00'  106.59'  608.11'  70.46'  6.59'  9.73'  139.25'  154.63'  208.04'  4.00'  35.00'  4.12'  261.74'  4.45'  30.03'			

LOT 18

BLOCK A
REVISED REPLAT OF
LONGBRANCH COMMUNITY
PHASE TWO
VOL. 2613, PG. 195
D.R.R.C.T.

15' DRAINAGE ESMT. VOL. 2613, PG. 195 D.R.R.C.T.

LOT 10

LOT

9

LOT 8

350.00'

50' WATERLINE ESMT. INST. NO. 200700370635 D.R.R.C.T.

9

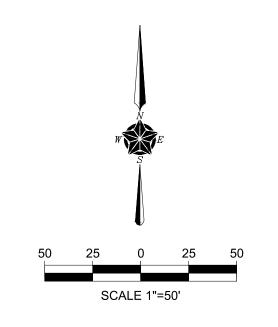
MATCH LINE PG

LOT

326,865.77 SQ. FT. 7.504 ACRES

EASEMENT LINE TABLE			
LINE#	LENGTH	DIRECTION	
L58	351.46'	N45°51'55"W	
L59	154.65'	N44°05'55"E	
L60	356.74'	S45°52'02"E	
L61	17.51'	S45°59'58"W	
L62	9.30'	N45°52'38"W	
L63	22.87'	N10°59'40"W	
L64	60.33'	N44°05'55"E	
L65	10.50'	N45°53'11"W	
L66	90.21'	N44°07'24"E	
L67	35.00'	S45°53'11"E	
L68	139.95'	S44°06'49"W	
L69	12.97'	S10°59'31"E	
L70	20.87'	N0°04'58"E	
L71	1210.44'	N45°52'13"W	
L72	107.11'	N46°00'24"E	
L73	243.27'	N60°44'32"E	
L74	24.98'	S29°15'28"E	
L75	576.72'	N60°46'14"E	
L76	115.86'	N88°24'18"E	
L77	38.33'	N60°44'32"E	

EASEMENT LINE TABLE			
LINE#	LENGTH	DIRECTION	
L78	107.70'	N 46°00'24" E	
L79	20.94'	S44°07'47"W	
L80	667.70'	N45°52'13"W	
L81	112.15'	N46°00'51"E	
L82	7.08'	N60°44'32"E	
L83	8.32'	N60°46'14"E	
L84	114.27'	S60°44'32"W	
L85	103.42'	S29°14'45"E	
L86	189.47'	S53°00'15"E	
L87	140.66'	S5°39'57"E	
L88	71.87'	S22°23'11"W	
L89	10.54'	N29°34'29"W	
L90	10.14'	S29°34'29"E	
L91	21.96'	N4°24'46"W	
L92	95.31'	S4°24'46"E	
L93	618.73'	S45°52'13"E	
L94	87.61'	S46°00'51"W	
L95	537.20'	N45°52'02"W	
L96	20.94'	S44°07'47"W	
L97	70.52'	S60°44'32"W	



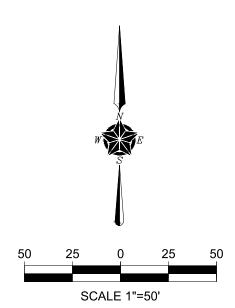
EASEMENT LINE TABLE				
LINE#	LENGTH	DIRECTION		
L98	94.64'	N29°14'45"W		
L99	189.47'	N53°00'15"W		
L100	140.66'	N5°39'57"W		
L101	71.87'	N22°23'11"E		
L102	497.50'	S45°52'02"E		
L103	52.29'	S13°32'54"W		
L104	53.58'	S3°57'56"E		
L105	53.41'	S5°53'02"E		
L106	51.52'	S7°48'14"W		
L107	50.33'	S16°43'19"W		
L108	48.99'	S10°05'04"W		
L109	49.98'	S16°46'36"W		
L110	44.78'	S35°07'49"W		
L111	49.90'	S6°11'07"W		
L112	52.17'	S16°56'45"E		
L113	45.99'	S1°24'22"E		
L114	32.33'	S2°47'42"W		
L115	48.32'	S39°25'12"E		
L116	85.80'	S52°19'37"E		
L117	51.84'	S14°13'56"W		

EASEMENT LINE TABLE				
LINE#	LENGTH	DIRECTION		
L118	61.86'	S8°26'16"W		
L119	63.29'	S50°19'42"W		
L120	47.58'	S5°11'50"W		
L121	51.87'	S19°51'38"W		
L122	47.73'	S11°41'54"W		
L123	50.26'	S2°46'22"W		
L124	42.15'	S8°20'29"E		
L125	50.04'	S10°07'11"E		
L126	67.17'	S39°36'35"E		
L127	53.86'	S29°22'22"W		
L128	58.09'	S7°53'35"W		
L129	52.52'	S5°12'37"E		
L130	57.86'	S41°00'19"W		
L131	50.06'	S14°21'43"W		
L132	104.55'	S8°38'06"W		
L133	222.01'	N3°13'21"W		
L134	150.91'	N37°17'56"W		
L135	427.07'	N60°45'08"E		
L136	15.09'	N29°13'46"W		
L137	4.21'	N60°46'14"E		

EASEMENT LINE TABLE			
LINE#	LENGTH	DIRECTION	
L138	74.46'	N10°06'25"E	
L139	208.50'	N0°05'08"E	
L140	151.54'	N0°05'08"E	
L141	59.83'	N10°06'25"E	
L142	362.47'	N60°46'14"E	
L143	93.20'	N33°19'17"W	
L144	25.86'	N60°46'14"E	
L145	211.93'	S10°51'32"W	
L146	6.95'	N89°50'07"E	
L147	57.32'	N0°03'08"E	
L148	34.53'	S89°53'17"E	
L149	250.76'	S10°51'32"W	
L150	7.65'	N45°52'13"W	
L151	216.36'	N88°45'13"E	
L152	5.02'	N12°26'28"E	
L153	158.27'	S12°26'28"W	
L154	52.90'	N12°26'28"E	
L155	106.78'	N46°00'24"E	
L156	273.27'	N60°44'32"E	
L157	24.99'	S29°15'28"E	

EASEMENT LINE TABLE				
L158	546.71'	N60°46'14"E		
L159	25.09'	N29°13'46"W		
L160	402.53'	N60°46'14"E		
L161	89.33'	N33°19'17"W		
L162	23.21'	N45°52'13"W		
L163	30.41'	N45°52'13"W		
L164	5.74'	N45°52'38"W		
L165	10.50'	N45°53'11"W		
L166	11.21'	S44°06'49"W		
L167	34.46'	N45°50'13"W		
L168	176.37'	N43°47'28"E		
L169	19.97'	S46°15'34"E		
L170	172.60'	S43°43'24"W		

MATCH LINE PG 9



#### **GENERAL NOTES:**

- 1) It shall be the policy of the City of Rockwall to withhold issuing building permits until all streets, water, sewer and storm drainage systems have been accepted by the City. The approval of a plat by the City does not constitute any representation, assurance or guarantee that any building within such plat shall be approved, authorized or permit therefore issued, nor shall such approval constitute any representation, assurance or guarantee by the City of the adequacy and availability for water for personal use and fire protection within such plat, as required under Ordinance 83-54.
- 2) Bearings are based upon the Texas State Plane Coordinate System, Texas North Central Zone, (4202) North American Datum of 1983, (2011).
- 3) The purpose of this plat is to create 14 lots.
- 4) Benchmarks:

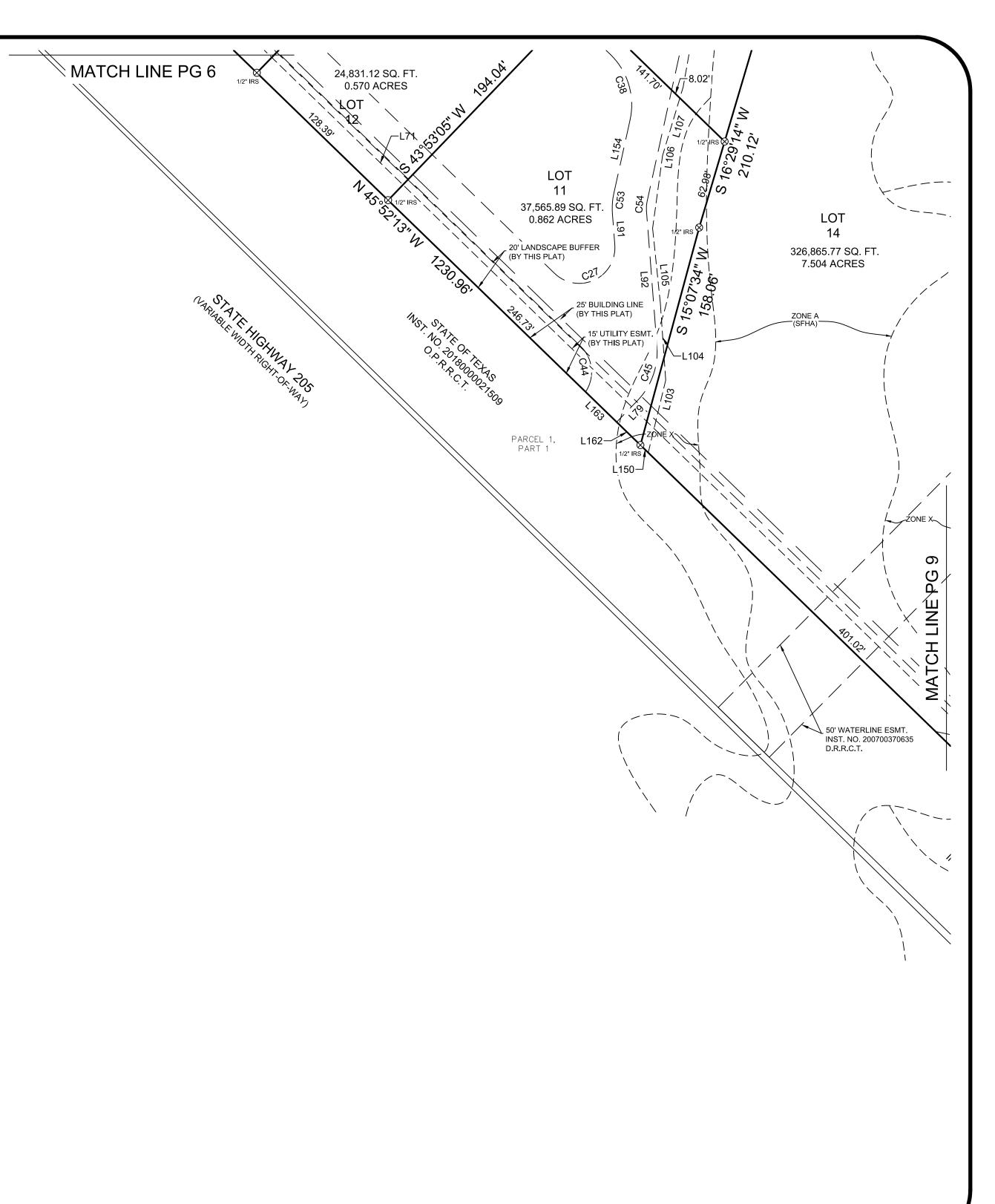
COR-8: Aluminum disk stamped "City of Rockwall Survey Monument" at the northerly intersection of Silver View Lane and Diamond Way Drive ± 1 foot north of curb line in center of curve.

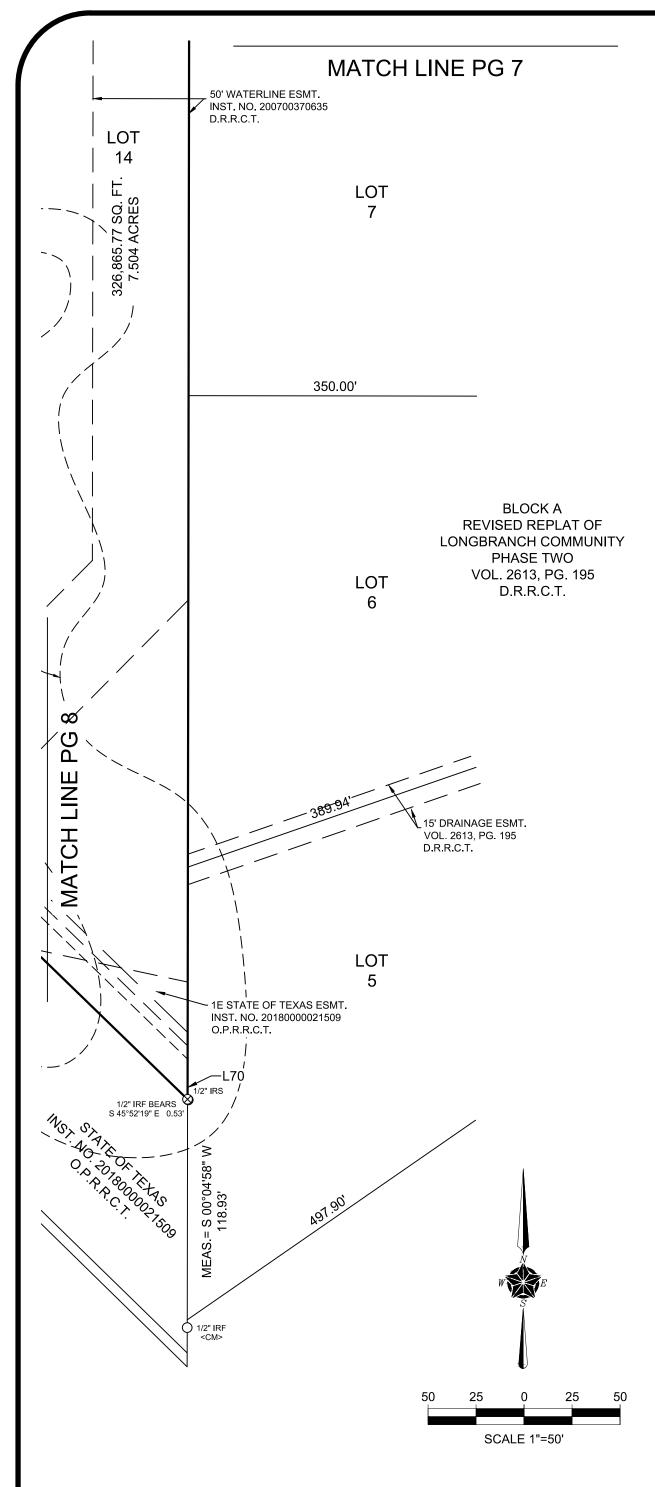
N= 7,018,063.113; E= 2,609533.682; Elevation= 600.48'

COR-9: Brass disk stamped "City of Rockwall Survey Monument" on the south side of Discovery Boulevard at the southeaster corner of curb inlet ± 180 feet east intersection of Discovery/Corporate.

N= 7,020,550.132; E= 2,607,463.893; Elevation= 595.63'

- 5) Zoning: Commercial (C) District
- 6) Property owner shall be responsible for maintenance, repairs, and reconstruction of drainage and detention easements.





OWNER'S CERTIFICATE:

STATE OF TEXAS
COUNTY OF ROCKWALL

TRACT ONE

WHEREAS, Rockwall 205 Investors, LLC and 549 CROSSING, LP are the owners of that tract of land situated in the William W. Ford Survey, Abstract No. 80, City of Rockwall, Rockwall County, Texas, being that same tract of land described in General Warranty Deed to Rockwall 205 Investors, LLC recorded in Instrument Number 20160000001487 of the Official Public Records of Rockwall County, Texas, together with that tract of land described in Special Warranty Deed to 549 CROSSING, LP recorded in Instrument Number 20210000028395 of the Official Public Records of Rockwall County, Texas, less that tract of land described as Parcel 1 Part 1 and Parcel 1 Part 2 in deed to the State of Texas recorded in Instrument Number 20180000021509 of the Official Public Records of Rockwall County, Texas, and the remaining being more particularly described by metes and bounds as follows:

Beginning at a 5/8 inch iron rod with pink plastic cap stamped "TXDOT" found for corner, said corner being in the northeast corner of said State of Texas Parcel 1 Part 1 tract, said corner also being in the south right-of-way line of existing State Highway 549 (variable width right-of-way);

Thence North 88 degrees 45 minutes 13 seconds East, along the south right-of-way line of said existing State Highway 549, a distance of 1,850.38 feet to a 5/8 inch iron rod with pink plastic cap stamped "TXDOT" found for corner, said corner being the northwest corner of said State of Texas Parcel 1 Part 2 tract, said corner also being in a northwest right-of-way line of new State Highway 549 (variable width right-of-way);

Thence, along the northwest line of said State of Texas Parcel 1 Part 2 tract and along the northwest line of said new State Highway 549, the following courses and distances:

Thence South 33 degrees 19 minutes 17 seconds East, a distance of 114.68 feet to a 5/8 inch iron rod with pink plastic cap stamped "TXDOT" found for corner, said corner being the beginning of a non-tangent curve to the right, having a delta of 04 degrees 03 minutes 19 seconds, a radius of 1,155.00 feet and a chord bearing and distance of South 58 degrees 43 minutes 21 seconds West, 81.73 feet;

Thence, in a southwesterly direction, along said curve to the right, an arc length of 81.75 feet to a 5/8 inch iron rod with pink plastic cap stamped "TXDOT" found for corner;

Thence South 60 degrees 46 minutes 14 seconds West, a distance of 382.65 feet to a 5/8 inch iron rod with pink plastic cap stamped "TXDOT" found for corner;

Thence South 29 degrees 29 minutes 58 seconds East, a distance of 25.09 feet to a 5/8 inch iron rod with pink plastic cap stamped "TXDOT" found for corner;

Thence South 60 degrees 46 minutes 08 seconds West, a distance of 437.07 feet to a 5/8 inch iron rod with pink plastic cap stamped "TXDOT" found for corner,said corner being the beginning of a non-tangent curve to the left, having a delta of 14 degrees 41 minutes 22 seconds, a radius of 1,110.00 feet and a chord bearing and distance of South 53 degrees 26 minutes 21 seconds West, 283.80 feet;

Thence, in a southwesterly direction, along said curve to the left, an arc length of 284.58 feet to a 5/8 inch iron rod with pink plastic cap stamped "TXDOT" found for corner;

Thence South 46 degrees 00 minutes 24 seconds West, a distance of 117.82 feet to a 5/8 inch iron rod with pink plastic cap stamped "TXDOT" found for corner:

Thence North 88 degrees 17 minutes 09 seconds West, a distance of 13.64 feet to a 5/8 inch iron rod with pink plastic cap stamped "TXDOT" found for corner, said corner being in a northeast line of said State of Texas Parcel 1 Part 1 tract;

Thence North 45 degrees 52 minutes 38 seconds West, along a northeast line of said State of Texas Parcel 1 Part 1 tract, a distance of 99.40 feet to a 5/8 inch iron rod with pink plastic cap stamped "TXDOT" found for corner;

Thence South 44 degrees 09 minutes 02 seconds West, along a northeast line of said State of Texas Parcel 1 Part 1 tract, a distance of 19.03 feet to a 5/8 inch iron rod with pink plastic cap stamped "TXDOT" found for corner;

Thence North 45 degrees 52 minutes 18 seconds West, along a northeast line of said State of Texas Parcel 1 Part 1 tract, a distance of 863.35 feet to a 5/8 inch iron rod with pink plastic cap stamped "TXDOT" found for corner;

Thence North 45 degrees 50 minutes 09 seconds West, along a northeast line of said State of Texas Parcel 1 Part 1 tract, a distance of 158.12 feet back to the POINT OF BEGINNING and containing 793,730.47 square feet or 18.222 acres of land.

#### TRACT TWO

WHEREAS, Rockwall 205 Investors, LLC is the owner of that tract of land situated in the William W. Ford Survey, Abstract No. 80, Rockwall County, Texas, being that same tract of land described in General Warranty Deed to Rockwall 205 Investors, LLC recorded in Instrument Number 20160000001487 of the Official Public Records of Rockwall County, Texas, less that tract of land described as Parcel 1 Part 1 and Parcel 1 Part 2 in deed to the State of Texas recorded in Instrument Number 20180000021509 of the Official Public Records of Rockwall County, Texas, and the remaining being more particularly described by metes and bounds as follows:

Beginning at a 5/8 inch iron rod with pink plastic cap stamped "TXDOT" found for corner, said corner being in the northeast corner of said State of Texas Parcel 1 Part 2 tract, said corner also being in the south right-of-way line of State Highway 1139 (variable width right-of-way);

Thence North 88 degrees 24 minutes 18 seconds East, along the south right-of-way line of State Highway 1139 (variable width right-of-way), a distance of 131.64 feet to a 1/2 inch iron rod with yellow plastic cap stamped "TXHS" set for corner, said corner being in the north line of Lot 20, Block A of Revised Replat of Longbranch Community Phase Two, an addition to the City of Rockwall, Rockwall County, Texas according to the plat thereof recorded in Volume 2613, Page 195 of the Deed Records of Rockwall County, Texas;

Thence South 46 degrees 47 minutes 44 seconds West, along the northwest line of Lots 20, 19 and 18, Block A of said Revised Replat of Longbranch Community Phase Two, a distance of 395.00 feet to a 1/2 inch iron rod with yellow plastic cap stamped "TXHS" set for corner, said corner being in a northwest line of said Lot 18;

Thence South 57 degrees 25 minutes 35 seconds West, along a northwest line of said Lot 18, a distance of 412.22 feet to a 1/2 inch iron rod with yellow plastic cap stamped "TXHS" set for corner, said corner being in the west line of said Lot 18;

Thence South 00 degrees 04 minutes 58 seconds West, along a west line of Lots 18, 10, 9, 8, 7, 6, and 5 of Block A of said Revised Replat of Longbranch Community Phase Two, a distance of 1,297.07 feet to a 1/2 inch iron rod with yellow plastic cap stamped "TXHS" set for corner, from which lies a 1/2 inch iron rod found which bears South 45 degrees 52 minutes 19 seconds East, 0.53 feet;

Thence North 45 degrees 52 minutes 13 seconds West, along the northeast line of said State of Texas Parcel 1 Part 1 tract, a distance of 1,230.96 feet to a 1/2 inch iron rod with yellow plastic cap stamped "TXHS" found for corner;

Thence North 01 degrees 00 minutes 24 seconds East, along a northeast line of said State of Texas Parcel 1 Part 1 tract, a distance of 6.34 feet to a 5/8 inch iron rod found for corner;

Thence, along the southeastern line of said State of Texas Parcel 1 Part 2 tract and along the southeast line of said new State Highway 549, the following courses and distances:

Thence North 46 degrees 00 minutes 24 seconds East, a distance of 117.82 feet to a 1/2 inch iron rod with yellow plastic cap stamped "TXHS" found for corner, said corner being the beginning of a non-tangent curve to the right, having a delta of 14 degrees 40 minutes 31 seconds, a radius of 970.00 feet and a chord bearing and distance of North 53 degrees 27 minutes 16 seconds East, 247.77 feet;

Thence, in a northeasterly direction, an arc length of 248.45 feet to a 5/8 inch iron rod with pink plastic cap stamped "TXDOT" found for corner;

Thence North 60 degrees 44 minutes 32 seconds East, a distance of 293.25 feet to a 5/8 inch iron rod with pink plastic cap stamped "TXDOT" found for corner;

Thence South 29 degrees 15 minutes 28 seconds East, a distance of 25.00 feet to a 1/2 inch iron rod with yellow plastic cap stamped "TXHS" found for corner;

Thence North 60 degrees 46 minutes 14 seconds East, a distance of 526.72 feet to a 1/2 inch iron rod with yellow plastic cap stamped "TXHS" set for corner, from which lies a 5/8 inch iron rod with pink plastic cap stamped "TXDOT" found which bears North 72 degrees 48 minutes 43 seconds West, 0.26 feet, said corner being the beginning of a non-tangent curve to the left, having a delta of 21 degrees 02 minutes 27 seconds, a radius of 1,345.00 feet and a chord bearing and distance of North 50 degrees 13 minutes 28 seconds East, 491.16 feet;

Thence, in a northeasterly direction, along the southeast line of said State of Texas Parcel 1 Part 2 tract, along said curve to the left, an arc length of 493.93 feet back to the POINT OF BEGINNING and containing 708,413.65 square feet or 16.263 acres of land.

SURVEYOR

# TEXAS HERITAGE SURVEYING, LLC

10610 Metric Drive, Suite 124, Dallas, TX 75243
Office 214-340-9700 Fax 214-340-9710
txheritage.com
Firm No. 10169300

CREEKSIDE COMMONS
LOTS 1-14, BLOCK A

BEING TRACTS OF LAND SITUATED IN THE WILLIAM W. FORD SURVEY, ABSTRACT NO. 80 CITY OF ROCKWALL, ROCKWALL COUNTY, TEXAS 1,502,144.12 SQUARE FEET / 34.484 ACRES CASE NO. P2022-030

PAGE 9 OF 10

DATE: 9/21/2022 / JOB # 2002727-8 / SCALE= 1" = 50' / DRAWN: JACOB

OWNER'S DEDICATION:

NOW THEREFORE. KNOW ALL MEN BY THESE PRESENTS:

STATE OF TEXAS **COUNTY OF ROCKWALL** 

I the undersigned owner of the land shown on this plat, and designated herein as the CREEKSIDE COMMONS subdivision to the City of Rockwall, Texas, and whose name is subscribed hereto, hereby dedicate to the use of the public forever all streets, alleys, parks, water courses, drains, easements and public places thereon shown on the purpose and consideration therein expressed. I further certify that all other parties who have a mortgage or lien interest in the CREEKSIDE COMMONS subdivision have been notified and signed this plat. I understand and do hereby reserve the easement strips shown on this plat for the purposes stated and for the mutual use and accommodation of all utilities desiring to use or using same. I also understand the following;

- 1. No buildings shall be constructed or placed upon, over, or across the utility easements as described herein.
- 2. Any public utility shall have the right to remove and keep removed all or part of any buildings, fences, trees, shrubs, or other growths or improvements which in any way endanger or interfere with construction, maintenance or efficiency of their respective system on any of these easement strips; and any public utility shall at all times have the right of ingress or egress to, from and upon the said easement strips for purposes of construction, reconstruction, inspecting, patrolling, maintaining, and either adding to or removing all or part of their respective system without the necessity of, at any time, procuring the permission of anyone.
- 3. The City of Rockwall will not be responsible for any claims of any nature resulting from or occasioned by the establishment of grade of streets in the subdivision.
- 4. The developer and subdivision engineer shall bear total responsibility for storm drain improvements.
- 5. The developer shall be responsible for the necessary facilities to provide drainage patterns and drainage controls such that properties within the drainage area are not adversely affected by storm drainage from the development.
- 6. No house dwelling unit, or other structure shall be constructed on any lot in this addition by the owner or any other person until the developer and/or owner has complied with all requirements of the Subdivision Regulations of the City of Rockwall regarding improvements with respect to the entire block on the street or streets on which property abuts, including the actual installation of streets with the required base and paving, curb and gutter, water and sewer, drainage structures, storm structures, storm sewers, and alleys, all according to the specifications of the City of Rockwall; or

Until an escrow deposit, sufficient to pay for the cost of such improvements, as determined by the city's engineer and/or city administrator, computed on a private commercial rate basis, has been made with the city secretary, accompanied by an agreement signed by the developer and/or owner, authorizing the city to make such improvements at prevailing private commercial rates, or have the same made by a contractor and pay for the same out of the escrow deposit, should the developer and/or owner fail or refuse to install the required improvements within the time stated in such written agreement, but in no case shall the City be obligated to make such improvements by making certified requisitions to the city secretary, supported by evidence of work done: or

Until the developer and/or owner files a corporate surety bond with the city secretary in a sum equal to the cost of such improvements for the designated area, guaranteeing the installation thereof within the time stated in the bond, which time shall be fixed by the city council of the City of Rockwall.

I further acknowledge that the dedications and/or exaction's made herein are proportional to the impact of the Subdivision upon the public services required in order that the development will comport with the present and future growth needs of the City; I, my successors and assigns hereby waive any claim, damage or cause of action that I may have as a result of the dedication of exactions made herein.

Rockwall 205 Investors, LLC	SURVEYORS CERTIFICATE:					
Local Co Marie Local Control C	I, Gary E. Johnson, do hereby certify that I prepared this placeurate survey of the land, and that the corner monument properly placed under my personal supervision.					
Justin Webb	property placed under my personal supervision.					
Manager  STATE OF TEXAS  COUNTY OF ROCKWALL	PRELIMINARY, THIS DOCUMENT SHALL NOT BE RECORDED FOR ANY PURPOSES AND SHALL NOT BE USED OR VIEWED OR RELIED UPON AS A FINAL SURVEY DOCUMENT. (9/21/2022)  Gary E. Johnson, R.P.L.S. No. 5299					
BEFORE ME, the undersigned authority, on this day personally appeared Justin Webb, a Texas limited liability company, known to me to be the person whose name is subscribed to the foregoing instrument, and acknowledged to me that he executed the same for the purposes and considerations therein stated.	Approved:  I hereby certify that the above and foregoing plat of an add					
GIVEN UNDER MY HAND AND SEAL OF OFFICE, this day of , 2022.	Rockwall, Texas, was approved by the City Council of the day of, 2022.	City of Rockwall on the				
	The approval shall be invalid unless the approved plat for sthe office of the County Clerk of Rockwall County, Texas, v (180) days from said date of final approval.					
Notary Signature						
	WITNESS OUR HANDS, this day of	, 2022.				
549 CROSSING, LP						
	Mayor, City of Rockwall					
XXXXX						
Title						
STATE OF TEXAS						
COUNTY OF ROCKWALL	City Secretary					
BEFORE ME, the undersigned authority, on this day personally appeared XXXXX, a Texas limited liability company, known to me to be the person whose name is subscribed to the foregoing instrument, and acknowledged to me that he executed the same for the purposes and considerations therein stated.	City Engineer					
the same for the purposes and considerations therein stated.						
GIVEN UNDER MY HAND AND SEAL OF OFFICE, this day of, 2022.						

**SURVEYOR** 

549 CROSSING, LP 10755 SANDHILL ROAD DALLAS, TEXAS 75238

**ENGINEER** THE DIMENSION GROUP 10755 SANDILL ROAD DALLAS, TEXAS 75238 attn: KEATON MAI

Notary Signature

OWNER ROCKWALL 205 INVESTORS, LLC 1 CANDLELITE TRAIL HEATH, TEXAS 75032



TEXAS HERITAGE SURVEYING, LLC

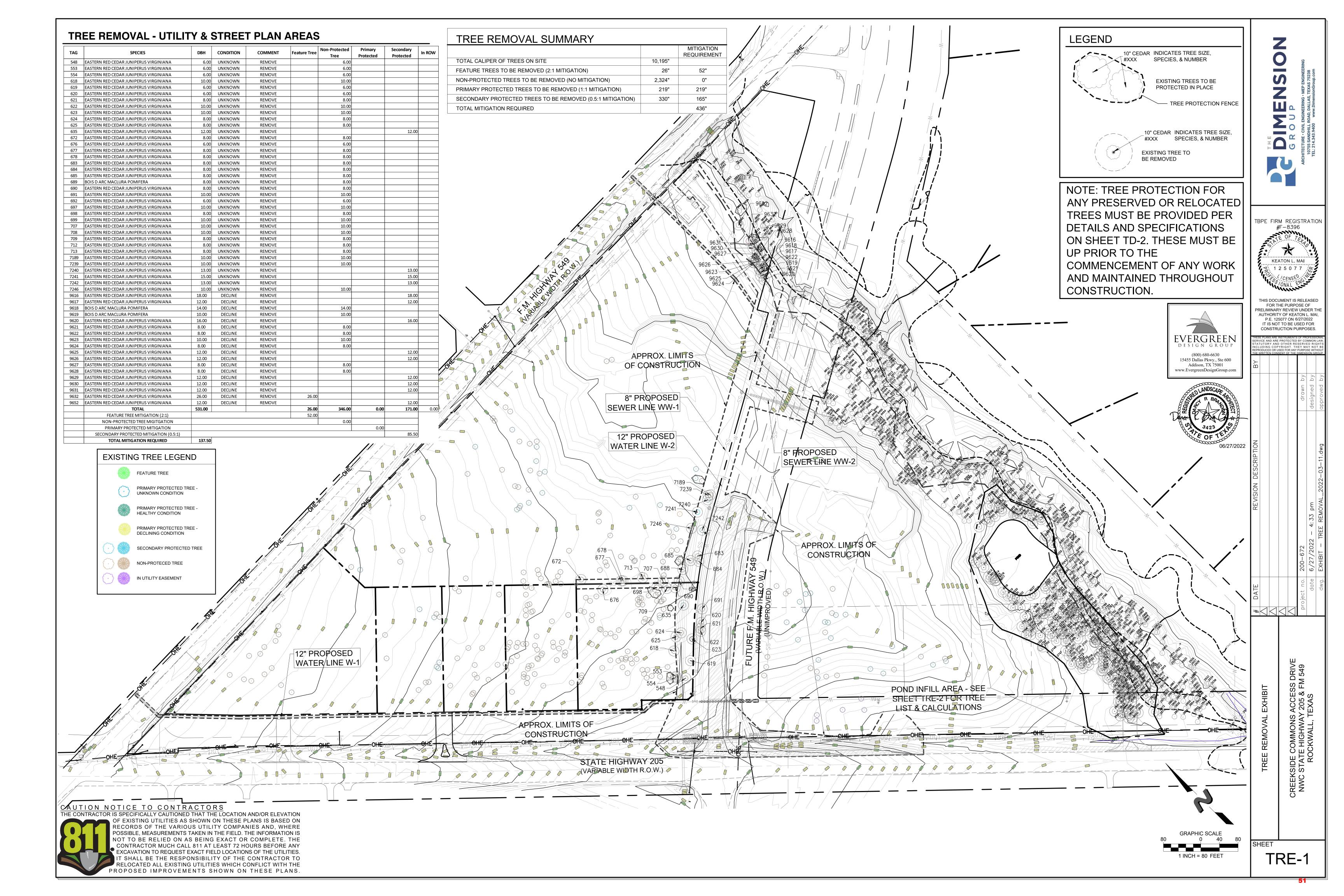
10610 Metric Drive, Suite 124, Dallas, TX 75243 Office 214-340-9700 Fax 214-340-9710 txheritage.com Firm No. 10169300

FINAL PLAT **CREEKSIDE COMMONS** LOTS 1-14, BLOCK A

BEING TRACTS OF LAND SITUATED IN THE WILLIAM W. FORD SURVEY, ABSTRACT NO. 80 CITY OF ROCKWALL, ROCKWALL COUNTY, TEXAS 1,502,144.12 SQUARE FEET / 34.484 ACRES CASE NO. P2022-030

PAGE 10 OF 10

DATE: 9/21/2022 / JOB # 2002727-8 / SCALE= 1" = 50' / DRAWN: JACOB




TAG	SPECIES	DBH	CONDITION	COMMENT	Feature Tree	Non- Protected	Primary Protected	Secondary Protected	In ROW
2666		8.00	FAIR	CROWDED, DECLINE	1166	8.00	וטופנופט	Totected	
2667 2668	EASTERN RED CEDAR JUNIPERUS VIRGINIANA EASTERN RED CEDAR JUNIPERUS VIRGINIANA	10.00 12.00	FAIR FAIR	CROWDED, DECLINE CROWDED, DECLINE		10.00		12.00	
2669	EASTERN RED CEDAR JUNIPERUS VIRGINIANA	12.00	FAIR	CROWDED, DECLINE				12.00	
2670 2671	EASTERN RED CEDAR JUNIPERUS VIRGINIANA EASTERN RED CEDAR JUNIPERUS VIRGINIANA	6.00 8.00	FAIR FAIR	CROWDED, DECLINE CROWDED, DECLINE		6.00 8.00			
2672	EASTERN RED CEDAR JUNIPERUS VIRGINIANA	8.00	FAIR	CROWDED, DECLINE		8.00			
2673	EASTERN RED CEDAR JUNIPERUS VIRGINIANA	8.00	FAIR	CROWDED, DECLINE		8.00			
2674 2675	EASTERN RED CEDAR JUNIPERUS VIRGINIANA EASTERN RED CEDAR JUNIPERUS VIRGINIANA	8.00 8.00	FAIR FAIR	CROWDED, DECLINE CROWDED, DECLINE		8.00 8.00			
2676		8.00	FAIR	CROWDED, DECLINE		8.00			
2677 2678	EASTERN RED CEDAR JUNIPERUS VIRGINIANA EASTERN RED CEDAR JUNIPERUS VIRGINIANA	8.00 8.00	FAIR FAIR	CROWDED, DECLINE CROWDED, DECLINE		8.00 8.00			
2679	EASTERN RED CEDAR JUNIPERUS VIRGINIANA	8.00	FAIR	CROWDED, DECLINE		8.00			
2680 2681	EASTERN RED CEDAR JUNIPERUS VIRGINIANA EASTERN RED CEDAR JUNIPERUS VIRGINIANA	8.00 9.00	FAIR FAIR	CROWDED, DECLINE CROWDED, DECLINE		8.00 9.00			
2682	EASTERN RED CEDAR JUNIPERUS VIRGINIANA	8.00	FAIR	CROWDED, DECLINE		8.00			
2683		8.00	FAIR	CROWDED, DECLINE		8.00		12.00	
2684 2685	EASTERN RED CEDAR JUNIPERUS VIRGINIANA EASTERN RED CEDAR JUNIPERUS VIRGINIANA	9.00	FAIR FAIR	CROWDED, DECLINE CROWDED, DECLINE		9.00		12.00	
2686		8.00	FAIR	CROWDED, DECLINE		8.00			
2687 2688	EASTERN RED CEDAR JUNIPERUS VIRGINIANA EASTERN RED CEDAR JUNIPERUS VIRGINIANA	8.00 8.00	FAIR FAIR	CROWDED, DECLINE CROWDED, DECLINE		8.00 8.00			
2689	EASTERN RED CEDAR JUNIPERUS VIRGINIANA	8.00	FAIR	CROWDED, DECLINE		8.00			
2690		7.00	FAIR	CROWDED, DECLINE		7.00			
2691 2692	EASTERN RED CEDAR JUNIPERUS VIRGINIANA EASTERN RED CEDAR JUNIPERUS VIRGINIANA	9.00 8.00	FAIR FAIR	CROWDED, DECLINE CROWDED, DECLINE		9.00 8.00			
2693	EASTERN RED CEDAR JUNIPERUS VIRGINIANA	8.00	FAIR	CROWDED, DECLINE		8.00			
2694 2695	EASTERN RED CEDAR JUNIPERUS VIRGINIANA EASTERN RED CEDAR JUNIPERUS VIRGINIANA	7.00 8.00	FAIR FAIR	CROWDED, DECLINE CROWDED, DECLINE		7.00 8.00			
2696		10.00	FAIR	CROWDED, DECLINE		10.00			
2697	BOIS D ARC MACLURA POMIFERA	12.00	FAIR	CROWDED, DECLINE		12.00			
2698 2699		10.00	FAIR FAIR	CROWDED, DECLINE CROWDED, DECLINE		10.00			
2700	BOIS D ARC MACLURA POMIFERA	10.00	FAIR	CROWDED, DECLINE		10.00			
2701 2702	EASTERN RED CEDAR JUNIPERUS VIRGINIANA HACKBERRY CELTIS LAEVEGATA	10.00 6.00	FAIR FAIR	CROWDED, DECLINE CROWDED, DECLINE		10.00 6.00			
2702		8.00	FAIR	CROWDED, DECLINE		8.00			
2704		8.00	FAIR	CROWDED, DECLINE		8.00			
2705 2706		8.00 7.00	FAIR FAIR	CROWDED, DECLINE CROWDED, DECLINE		8.00 7.00			
2707	BOIS D ARC MACLURA POMIFERA	10.00	FAIR	CROWDED, DECLINE		10.00			
2708 2709	CEDAR ELM ULMUS CRASSIFOLIA BOIS D ARC MACLURA POMIFERA	9.00 14.00	FAIR FAIR	CROWDED, DECLINE CROWDED, DECLINE		14.00	9.00		
2710		8.00	FAIR	CROWDED, DECLINE		8.00			
2711	CEDAR ELM ULMUS CRASSIFOLIA	8.00	FAIR	CROWDED, DECLINE		0.00	8.00		
2712 2713	EASTERN RED CEDAR JUNIPERUS VIRGINIANA EASTERN RED CEDAR JUNIPERUS VIRGINIANA	8.00 8.00	FAIR FAIR	CROWDED, DECLINE CROWDED, DECLINE		8.00 8.00			
2714		9.00	FAIR	CROWDED, DECLINE		9.00			
2715 2716		6.00 6.00	FAIR FAIR	CROWDED, DECLINE CROWDED, DECLINE		6.00 6.00			
2717	CEDAR ELM ULMUS CRASSIFOLIA	9.00	FAIR	CROWDED, DECLINE		0.00	9.00		
2718	BOIS D ARC MACLURA POMIFERA	12.00	FAIR	CROWDED, DECLINE		12.00			
2719 2720	EASTERN RED CEDAR JUNIPERUS VIRGINIANA EASTERN RED CEDAR JUNIPERUS VIRGINIANA	8.00 8.00	FAIR FAIR	CROWDED, DECLINE CROWDED, DECLINE		8.00 8.00			
2721	HACKBERRY CELTIS LAEVEGATA	7.00	FAIR	CROWDED, DECLINE		7.00			
2722 2723	HACKBERRY CELTIS LAEVEGATA BOIS D ARC MACLURA POMIFERA	9.00 10.00	FAIR FAIR	CROWDED, DECLINE CROWDED, DECLINE		9.00 10.00			
2724	HACKBERRY CELTIS LAEVEGATA	8.00	FAIR	CROWDED, DECLINE		8.00			
2725		8.00	FAIR	CROWDED, DECLINE		8.00			
2726 2727		7.00	FAIR FAIR	CROWDED, DECLINE CROWDED, DECLINE		7.00			
2728	EASTERN RED CEDAR JUNIPERUS VIRGINIANA	9.00	FAIR	CROWDED, DECLINE		9.00			
2729 2730	HACKBERRY CELTIS LAEVEGATA CEDAR ELM ULMUS CRASSIFOLIA	8.00 10.00	FAIR FAIR	CROWDED, DECLINE CROWDED, DECLINE		8.00	10.00		
2731	EASTERN RED CEDAR JUNIPERUS VIRGINIANA	6.00	FAIR	CROWDED, DECLINE		6.00	20.00		
2732	HACKBERRY CELTIS LAEVEGATA	10.00	FAIR	CROWDED, DECLINE		10.00			
2733 2734	HACKBERRY CELTIS LAEVEGATA HACKBERRY CELTIS LAEVEGATA	6.00 4.00	FAIR FAIR	CROWDED, DECLINE CROWDED, DECLINE		6.00 4.00			
2735	CEDAR ELM ULMUS CRASSIFOLIA	10.00	FAIR	CROWDED, DECLINE			10.00		
2736 2737	BOIS D ARC MACLURA POMIFERA  HACKBERRY CELTIS LAEVEGATA	10.00 8.00	FAIR FAIR	CROWDED, DECLINE CROWDED, DECLINE		10.00 8.00			
2738	CEDAR ELM ULMUS CRASSIFOLIA	8.00	FAIR	CROWDED, DECLINE			8.00		
2739 2740	EASTERN RED CEDAR JUNIPERUS VIRGINIANA HACKBERRY CELTIS LAEVEGATA	9.00	FAIR	CROWDED, DECLINE		9.00			
2740 2741	HACKBERRY CELTIS LAEVEGATA  HACKBERRY CELTIS LAEVEGATA	8.00 8.00	FAIR FAIR	CROWDED, DECLINE CROWDED, DECLINE		8.00 8.00			
2742	HACKBERRY CELTIS LAEVEGATA	6.00	FAIR	CROWDED, DECLINE		6.00			
2743 2744	HACKBERRY CELTIS LAEVEGATA BOIS D ARC MACLURA POMIFERA	6.00 14.00	FAIR FAIR	CROWDED, DECLINE CROWDED, DECLINE		6.00 14.00			
2745	EASTERN RED CEDAR JUNIPERUS VIRGINIANA	8.00	FAIR	CROWDED, DECLINE		8.00			
2746 2749	EASTERN RED CEDAR JUNIPERUS VIRGINIANA EASTERN RED CEDAR JUNIPERUS VIRGINIANA	8.00 11.00	FAIR FAIR	CROWDED, DECLINE CROWDED, DECLINE		8.00		11.00	
2749 2750		10.00	FAIR	CROWDED, DECLINE		10.00		11.00	
2751	EASTERN RED CEDAR JUNIPERUS VIRGINIANA	8.00	FAIR	CROWDED, DECLINE		8.00			
2752 2755		10.00 10.00	FAIR FAIR	CROWDED, DECLINE CROWDED, DECLINE		10.00			
2756	EASTERN RED CEDAR JUNIPERUS VIRGINIANA	8.00	FAIR	CROWDED, DECLINE		8.00			
2757 2758	EASTERN RED CEDAR JUNIPERUS VIRGINIANA EASTERN RED CEDAR JUNIPERUS VIRGINIANA	8.00 6.00	FAIR FAIR	CROWDED, DECLINE CROWDED, DECLINE		8.00 6.00			
2758 2759		8.00	FAIR	CROWDED, DECLINE		8.00			
2760		8.00	FAIR	CROWDED, DECLINE		8.00			
2761 2762	EASTERN RED CEDAR JUNIPERUS VIRGINIANA EASTERN RED CEDAR JUNIPERUS VIRGINIANA	4.00 8.00	FAIR FAIR	CROWDED, DECLINE CROWDED, DECLINE		4.00 8.00			
2763	EASTERN RED CEDAR JUNIPERUS VIRGINIANA	12.00	FAIR	CROWDED, DECLINE				12.00	
2764 2765		10.00 10.00	FAIR FAIR	CROWDED, DECLINE CROWDED, DECLINE		10.00 10.00			
2766		8.00	FAIR	CROWDED, DECLINE		8.00			
2767	HACKBERRY CELTIS LAEVEGATA	6.00	FAIR	CROWDED, DECLINE		6.00			
2768 2769		10.00 8.00	FAIR FAIR	CROWDED, DECLINE CROWDED, DECLINE		10.00 8.00			
2770	BOIS D ARC MACLURA POMIFERA	9.00	FAIR	CROWDED, DECLINE		9.00	_		
2771	CEDAR ELM ULMUS CRASSIFOLIA	7.00	FAIR	CROWDED, DECLINE	1	I	7.00	I	l

1			ı	T			I	Ι .		
	TAG	SPECIES	DBH	CONDITION	COMMENT	Feature Tree	Non- Protected	Primary Protected	Secondary Protected	In ROW
	2776	BOIS D ARC MACLURA POMIFERA	10.00	FAIR	CROWDED, DECLINE		10.00			
	2777 2778	EASTERN RED CEDAR JUNIPERUS VIRGINIANA BOIS D ARC MACLURA POMIFERA	8.00 10.00	FAIR FAIR	CROWDED, DECLINE CROWDED, DECLINE		8.00 10.00			
	2779	BOIS D'ARC MACLURA POMIFERA	6.00	FAIR	CROWDED, DECLINE		6.00			
	2780	BOIS D ARC MACLURA POMIFERA	8.00	FAIR	CROWDED, DECLINE		8.00			
	2785 2786	EASTERN RED CEDAR JUNIPERUS VIRGINIANA CEDAR ELM ULMUS CRASSIFOLIA	6.00 9.00	FAIR FAIR	CROWDED, DECLINE CROWDED, DECLINE		6.00	9.00		
	2787	CEDAR ELM ULMUS CRASSIFOLIA	6.00	FAIR	CROWDED, DECLINE			6.00		
	2789	BOIS D ARC MACLURA POMIFERA	14.00	FAIR	CROWDED, DECLINE		14.00			
	2790 2791	HACKBERRY CELTIS LAEVEGATA  EASTERN RED CEDAR JUNIPERUS VIRGINIANA	7.00 8.00	FAIR FAIR	CROWDED, DECLINE CROWDED, DECLINE		7.00 8.00			
	2791	EASTERN RED CEDAR JUNIPERUS VIRGINIANA	8.00	FAIR	CROWDED, DECLINE		8.00			
	2793	EASTERN RED CEDAR JUNIPERUS VIRGINIANA	10.00	FAIR	CROWDED, DECLINE		10.00			
	2794 2801	BOIS D ARC MACLURA POMIFERA  EASTERN RED CEDAR JUNIPERUS VIRGINIANA	12.00 14.00	FAIR FAIR	CROWDED, DECLINE CROWDED, DECLINE		12.00		14.00	
	2802	BOIS D ARC MACLURA POMIFERA	12.00	POOR	DECLINE		12.00		14.00	
	2803	HACKBERRY CELTIS LAEVEGATA	8.00	FAIR	CROWDED, DECLINE		8.00			
	2804 2805	BOIS D ARC MACLURA POMIFERA  HACKBERRY CELTIS LAEVEGATA	10.00 8.00	FAIR FAIR	CROWDED, DECLINE CROWDED, DECLINE		10.00 8.00			
	2806	HACKBERRY CELTIS LAEVEGATA	8.00	FAIR	CROWDED, DECLINE		8.00			
	2807	HACKBERRY CELTIS LAEVEGATA	8.00	FAIR	CROWDED, DECLINE		8.00			
	2808 2809	HACKBERRY CELTIS LAEVEGATA BOIS D ARC MACLURA POMIFERA	6.00 12.00	FAIR POOR	CROWDED, DECLINE  DECLINE		6.00 12.00			
	2810	BOIS D ARC MACLURA POMIFERA	12.00	POOR	DECLINE		12.00			
	2811	CEDAR ELM ULMUS CRASSIFOLIA	6.00	FAIR	CROWDED, DECLINE			6.00		
	2812 2813	CEDAR ELM ULMUS CRASSIFOLIA BOIS D ARC MACLURA POMIFERA	8.00 16.00	FAIR FAIR	CROWDED, DECLINE CROWDED, DECLINE		16.00	8.00		
	2814	HACKBERRY CELTIS LAEVEGATA	8.00	FAIR	CROWDED, DECLINE		8.00			
	2815	HACKBERRY CELTIS LAEVEGATA	8.00	FAIR	CROWDED, DECLINE		8.00			
	2816 2817	BOIS D ARC MACLURA POMIFERA  HACKBERRY CELTIS LAEVEGATA	7.00	FAIR FAIR	CROWDED, DECLINE CROWDED, DECLINE		7.00			
	2818	HACKBERRY CELTIS LAEVEGATA	8.00	FAIR	CROWDED, DECLINE		8.00			
	2819	HACKBERRY CELTIS LAEVEGATA	8.00	FAIR	CROWDED, DECLINE		8.00			<u> </u>
	2820 2821	HACKBERRY CELTIS LAEVEGATA HACKBERRY CELTIS LAEVEGATA	7.00 10.00	FAIR FAIR	CROWDED, DECLINE CROWDED, DECLINE		7.00 10.00			
	2822	HACKBERRY CELTIS LAEVEGATA	9.00	FAIR	CROWDED, DECLINE		9.00			
	2823	HACKBERRY CELTIS LAEVEGATA	6.00	FAIR	CROWDED, DECLINE		6.00			
	2824 2825	HACKBERRY CELTIS LAEVEGATA HACKBERRY CELTIS LAEVEGATA	6.00 8.00	FAIR FAIR	CROWDED, DECLINE CROWDED, DECLINE		6.00 8.00			
	2826	BOIS D ARC MACLURA POMIFERA	12.00	FAIR	CROWDED, DECLINE		12.00			
	2827 2828	BOIS D ARC MACLURA POMIFERA  EASTERN RED CEDAR JUNIPERUS VIRGINIANA	14.00	FAIR FAIR	CROWDED, DECLINE CROWDED, DECLINE		14.00 8.00			
	2828	BOIS D ARC MACLURA POMIFERA	8.00 14.00	FAIR	CROWDED, DECLINE		14.00			
	2830	BOIS D ARC MACLURA POMIFERA	12.00	FAIR	CROWDED, DECLINE		12.00			
	2831 2832	HACKBERRY CELTIS LAEVEGATA  HACKBERRY CELTIS LAEVEGATA	6.00 6.00	FAIR FAIR	CROWDED, DECLINE CROWDED, DECLINE		6.00 6.00			
	2833	HACKBERRY CELTIS LAEVEGATA  HACKBERRY CELTIS LAEVEGATA	4.00	FAIR	CROWDED, DECLINE		4.00			
	2834	BOIS D ARC MACLURA POMIFERA	10.00	FAIR	CROWDED, DECLINE		10.00			
	2835 2836	EASTERN RED CEDAR JUNIPERUS VIRGINIANA	8.00 16.00	FAIR FAIR	CROWDED, DECLINE CROWDED, DECLINE		8.00 16.00			
	2837	BOIS D ARC MACLURA POMIFERA  HACKBERRY CELTIS LAEVEGATA	6.00	FAIR	CROWDED, DECLINE		6.00			
	2838	HACKBERRY CELTIS LAEVEGATA	6.00	FAIR	CROWDED, DECLINE		6.00			
	2839 2874	HACKBERRY CELTIS LAEVEGATA BOIS D ARC MACLURA POMIFERA	4.00 16.00	FAIR FAIR	CROWDED, DECLINE CROWDED, DECLINE		4.00 16.00			
	2875	BOIS D'ARC MACLURA POMIFERA	10.00	FAIR	CROWDED, DECLINE		10.00			
	2876	HACKBERRY CELTIS LAEVEGATA	6.00	FAIR	CROWDED, DECLINE		6.00			
	2878 2879	EASTERN RED CEDAR JUNIPERUS VIRGINIANA EASTERN RED CEDAR JUNIPERUS VIRGINIANA	9.00 12.00	FAIR FAIR	CROWDED, DECLINE CROWDED, DECLINE		9.00		12.00	
	2880	EASTERN RED CEDAR JUNIPERUS VIRGINIANA	8.00	FAIR	CROWDED, DECLINE		8.00		12.00	
	2881	EASTERN RED CEDAR JUNIPERUS VIRGINIANA	10.00	FAIR	CROWDED, DECLINE		10.00			
	2882 2883	EASTERN RED CEDAR JUNIPERUS VIRGINIANA EASTERN RED CEDAR JUNIPERUS VIRGINIANA	8.00 6.00	FAIR FAIR	CROWDED, DECLINE CROWDED, DECLINE		8.00 6.00			
	2884	BOIS D ARC MACLURA POMIFERA	10.00	FAIR	CROWDED, DECLINE		10.00			
	2885	EASTERN RED CEDAR JUNIPERUS VIRGINIANA	6.00	FAIR	CROWDED, DECLINE		6.00			
	2886 2887	EASTERN RED CEDAR JUNIPERUS VIRGINIANA EASTERN RED CEDAR JUNIPERUS VIRGINIANA	10.00 6.00	FAIR FAIR	CROWDED, DECLINE CROWDED, DECLINE		10.00 6.00			
	2888	EASTERN RED CEDAR JUNIPERUS VIRGINIANA	8.00	FAIR	CROWDED, DECLINE		8.00			
	2889	EASTERN RED CEDAR JUNIPERUS VIRGINIANA	8.00	FAIR	CROWDED, DECLINE		8.00			
	2890 2891	EASTERN RED CEDAR JUNIPERUS VIRGINIANA EASTERN RED CEDAR JUNIPERUS VIRGINIANA	8.00 8.00	FAIR FAIR	CROWDED, DECLINE CROWDED, DECLINE		8.00 8.00			
	2892	EASTERN RED CEDAR JUNIPERUS VIRGINIANA	8.00	FAIR	CROWDED, DECLINE		8.00			
	2893	BOIS D ARC MACLURA POMIFERA	7.00	FAIR	CROWDED, DECLINE		7.00			
	2894 2895	BOIS D ARC MACLURA POMIFERA CEDAR ELM ULMUS CRASSIFOLIA	7.00 6.00	FAIR FAIR	CROWDED, DECLINE CROWDED, DECLINE		7.00	6.00		
	2896	CEDAR ELM ULMUS CRASSIFOLIA	10.00	FAIR	CROWDED, DECLINE			10.00		
	2897 2898	CEDAR ELM ULMUS CRASSIFOLIA CEDAR ELM ULMUS CRASSIFOLIA	8.00 7.00	FAIR FAIR	CROWDED, DECLINE CROWDED, DECLINE			8.00 7.00		<u> </u>
	2898	HACKBERRY CELTIS LAEVEGATA	6.00	FAIR	CROWDED, DECLINE		6.00	7.00		
	2900	HACKBERRY CELTIS LAEVEGATA	6.00	FAIR	CROWDED, DECLINE	· —	6.00			
	2901 2902	HACKBERRY CELTIS LAEVEGATA BOIS D ARC MACLURA POMIFERA	8.00 10.00	FAIR FAIR	CROWDED, DECLINE CROWDED, DECLINE		8.00 10.00			
	2902	BOIS D ARC MACLURA POMIFERA	18.00	FAIR	CROWDED, DECLINE		18.00			
	2904	HACKBERRY CELTIS LAEVEGATA	6.00	FAIR	CROWDED, DECLINE	_ <del>_</del> _	6.00			
	2905 2910	HACKBERRY CELTIS LAEVEGATA  HACKBERRY CELTIS LAEVEGATA	8.00 8.00	FAIR FAIR	CROWDED, DECLINE CROWDED, DECLINE		8.00 8.00			
	2913	HACKBERRY CELTIS LAEVEGATA	10.00	FAIR	CROWDED, DECLINE		10.00			
	2914	BOIS D ARC MACLURA POMIFERA	11.00	FAIR	CROWDED, DECLINE		11.00			
	2919 2950	HACKBERRY CELTIS LAEVEGATA  HACKBERRY CELTIS LAEVEGATA	6.00 8.00	FAIR FAIR	CROWDED, DECLINE CROWDED, DECLINE		6.00 8.00			
	2951	HACKBERRY CELTIS LAEVEGATA	8.00	FAIR	CROWDED, DECLINE		8.00			
	2952	HACKBERRY CELTIS LAEVEGATA	8.00	FAIR	CROWDED, DECLINE		8.00			
	2953 2954	BOIS D ARC MACLURA POMIFERA HACKBERRY CELTIS LAEVEGATA	9.00	FAIR FAIR	CROWDED, DECLINE CROWDED, DECLINE		9.00			
	2955	BOIS D ARC MACLURA POMIFERA	6.00	FAIR	CROWDED, DECLINE		6.00			
	2956	BOIS D ARC MACLURA POMIFERA	6.00	FAIR	CROWDED, DECLINE		6.00			
	2957 2990	BOIS D ARC MACLURA POMIFERA BOIS D ARC MACLURA POMIFERA	10.00	FAIR FAIR	CROWDED, DECLINE CROWDED, DECLINE		10.00			
	2991	CEDAR ELM ULMUS CRASSIFOLIA	9.00	FAIR	CROWDED, DECLINE			9.00		
	2992	CEDAR ELM ULMUS CRASSIFOLIA	7.00	FAIR	CROWDED, DECLINE			7.00		
	2993 2994	CEDAR ELM ULMUS CRASSIFOLIA CEDAR ELM ULMUS CRASSIFOLIA	6.00 6.00	FAIR FAIR	CROWDED, DECLINE CROWDED, DECLINE			6.00 6.00		
	2995	CEDAR ELM ULMUS CRASSIFOLIA	8.00	FAIR	CROWDED, DECLINE			8.00		
	2996 2997	CEDAR ELM ULMUS CRASSIFOLIA	8.00 8.00	FAIR	CROWDED, DECLINE			8.00 8.00		
	2997	CEDAR ELM ULMUS CRASSIFOLIA EASTERN RED CEDAR JUNIPERUS VIRGINIANA	10.00	FAIR FAIR	CROWDED, DECLINE CROWDED, DECLINE		10.00	3.00		
	2999	EASTERN RED CEDAR JUNIPERUS VIRGINIANA	10.00	FAIR	CROWDED, DECLINE		10.00			
	3000	BOIS D ARC MACLURA POMIFERA	11.00	FAIR	CROWDED, DECLINE		11.00			

## TREE REMOVAL - POND INFILL AREA





ASTERN RED CEDAR JUNIPERUS VIRGINIANA	13.00 6.00 8.00 8.00 13.00 10.00	FAIR FAIR FAIR FAIR FAIR	CROWDED, DECLINE CROWDED, DECLINE CROWDED, DECLINE CROWDED, DECLINE CROWDED, DECLINE		6.00 8.00 8.00		13.00	
ASTERN RED CEDAR JUNIPERUS VIRGINIANA	8.00 8.00 13.00	FAIR FAIR	CROWDED, DECLINE CROWDED, DECLINE		8.00			
ASTERN RED CEDAR JUNIPERUS VIRGINIANA	8.00 13.00	FAIR	CROWDED, DECLINE					
ASTERN RED CEDAR JUNIPERUS VIRGINIANA ASTERN RED CEDAR JUNIPERUS VIRGINIANA ASTERN RED CEDAR JUNIPERUS VIRGINIANA	13.00	<del> </del>	•		8.00			
ASTERN RED CEDAR JUNIPERUS VIRGINIANA ASTERN RED CEDAR JUNIPERUS VIRGINIANA		FAIR	CROWDED DECLINE					
ASTERN RED CEDAR JUNIPERUS VIRGINIANA	10.00		CNOVIDED, DECLINE				13.00	
		FAIR	CROWDED, DECLINE		10.00			
ASTERNI RED CEDAR HINIDEDIIC VIDCINIANIA	8.00	FAIR	CROWDED, DECLINE		8.00			
YOTEVIA VED CEDAK JONILEKOZ AKKRINIANA	8.00	FAIR	CROWDED, DECLINE		8.00			
ASTERN RED CEDAR JUNIPERUS VIRGINIANA	10.00	FAIR	CROWDED, DECLINE		10.00			
ASTERN RED CEDAR JUNIPERUS VIRGINIANA	6.00	FAIR	CROWDED, DECLINE		6.00			
ASTERN RED CEDAR JUNIPERUS VIRGINIANA	4.00	FAIR	CROWDED, DECLINE		4.00			
ASTERN RED CEDAR JUNIPERUS VIRGINIANA	10.00	FAIR	CROWDED, DECLINE		10.00			
TEXAS PERSIMMON DIOSPYROS TEXANA	9.00	FAIR	CROWDED, DECLINE			9.00		
BLACK WILLOW SALIX NIGRA	10.00	FAIR	CROWDED, DECLINE		10.00			
TEXAS PERSIMMON DIOSPYROS TEXANA	6.00	FAIR	CROWDED, DECLINE		10.00	6.00		
ASTERN RED CEDAR JUNIPERUS VIRGINIANA	8.00	FAIR	CROWDED, DECLINE		8.00	0.00		
ASTERN RED CEDAR JUNIPERUS VIRGINIANA		FAIR	•					
	8.00	<del>                                     </del>	CROWDED, DECLINE		8.00			
ASTERN RED CEDAR JUNIPERUS VIRGINIANA	8.00	FAIR	CROWDED, DECLINE		8.00			
ASTERN RED CEDAR JUNIPERUS VIRGINIANA	12.00	FAIR	CROWDED, DECLINE				12.00	
HACKBERRY CELTIS LAEVEGATA	9.00	FAIR	CROWDED, DECLINE		9.00			
BOIS D ARC MACLURA POMIFERA	10.00	FAIR	CROWDED, DECLINE		10.00			
HACKBERRY CELTIS LAEVEGATA	8.00	FAIR	CROWDED, DECLINE		8.00			
ASTERN RED CEDAR JUNIPERUS VIRGINIANA	10.00	FAIR	CROWDED, DECLINE		10.00			
HACKBERRY CELTIS LAEVEGATA	8.00	FAIR	CROWDED, DECLINE		8.00			
BOIS D ARC MACLURA POMIFERA	14.00	FAIR	CROWDED, DECLINE		14.00			
ASTERN RED CEDAR JUNIPERUS VIRGINIANA	12.00	FAIR	CROWDED, DECLINE				12.00	
HACKBERRY CELTIS LAEVEGATA	8.00	FAIR	CROWDED, DECLINE		8.00			
BOIS D ARC MACLURA POMIFERA	16.00	FAIR	CROWDED, DECLINE		16.00			
HACKBERRY CELTIS LAEVEGATA	6.00	FAIR	CROWDED, DECLINE		6.00			
HACKBERRY CELTIS LAEVEGATA	7.00	FAIR	CROWDED, DECLINE		7.00			
	1	<del>                                     </del>	· · · · · · · · · · · · · · · · · · ·					
BOIS D ARC MACLURA POMIFERA	14.00	FAIR	CROWDED, DECLINE		14.00	0.00		
HONEY LOCUST GLEDITSIA TRIOCANTHA	9.00	FAIR	CROWDED, DECLINE			9.00		
HACKBERRY CELTIS LAEVEGATA	6.00	FAIR	CROWDED, DECLINE		6.00			
	+		· · · · · · · · · · · · · · · · · · ·					
HACKBERRY CELTIS LAEVEGATA	8.00	FAIR	CROWDED, DECLINE		8.00			
AMERICAN ELM ULMUS AMERICANA	7.00	FAIR	CROWDED, DECLINE			7.00		
HACKBERRY CELTIS LAEVEGATA	4.00	FAIR	CROWDED, DECLINE		4.00			
HACKBERRY CELTIS LAEVEGATA	9.00	FAIR	CROWDED, DECLINE		9.00			
CEDAR ELM ULMUS CRASSIFOLIA	9.00	FAIR	CROWDED, DECLINE			9.00		
ASTERN RED CEDAR JUNIPERUS VIRGINIANA	12.00	FAIR	CROWDED, DECLINE				12.00	
ASTERN RED CEDAR JUNIPERUS VIRGINIANA	8.00	FAIR	•		8.00			
						6.00		
			·		6.00	0.00		
			•					
			· ·					
			•					
	1		•					
BOIS D ARC MACLURA POMIFERA	8.00	FAIR	CROWDED, DECLINE		8.00			
ASTERN RED CEDAR JUNIPERUS VIRGINIANA	8.00	FAIR	CROWDED, DECLINE		8.00			
HACKBERRY CELTIS LAEVEGATA	6.00	FAIR	CROWDED, DECLINE		6.00			
BOIS D ARC MACLURA POMIFERA	12.00	FAIR	CROWDED, DECLINE		12.00			
BOIS D ARC MACLURA POMIFERA	8.00	FAIR	CROWDED, DECLINE		8.00			
HACKBERRY CELTIS LAEVEGATA	6.00	FAIR	CROWDED, DECLINE		6.00			
HACKBERRY CELTIS LAEVEGATA	8.00	<del>                                     </del>	·		8.00			
	1	<u> </u>						
	<del> </del>	<b>—</b>	· · · · · · · · · · · · · · · · · · ·					
		<u> </u>						
	1	<u> </u>	· · · · · · · · · · · · · · · · · · ·					
			·					
WAS LEVIN VERY CERAY TOWILEKOS AIKOIMIANA			•		7.00		12.00	
ACTEDNI DED CEDAD HINUDEDHICA (IDCINIA ****	12.00	FAIK	· · · · · · · · · · · · · · · · · · ·				12.00	
ASTERN RED CEDAR JUNIPERUS VIRGINIANA		- · · - '			4 OO	İ		
HACKBERRY CELTIS LAEVEGATA	6.00	FAIR						
HACKBERRY CELTIS LAEVEGATA HACKBERRY CELTIS LAEVEGATA	6.00 7.00	FAIR FAIR	CROWDED, DECLINE		7.00			_
HACKBERRY CELTIS LAEVEGATA HACKBERRY CELTIS LAEVEGATA TOTAL	6.00	<del> </del>		0.00		219.00	159.00	0.00
HACKBERRY CELTIS LAEVEGATA HACKBERRY CELTIS LAEVEGATA TOTAL FEATURE TREE MITIGATION (2:1)	6.00 7.00	<del> </del>		<b>0.00</b> 0.00	7.00 <b>1986.00</b>		159.00	0.00
HACKBERRY CELTIS LAEVEGATA HACKBERRY CELTIS LAEVEGATA TOTAL	6.00 7.00	<del> </del>			7.00			0.00
A	HACKBERRY CELTIS LAEVEGATA  HACKBERRY CELTIS LAEVEGATA  AMERICAN ELM ULMUS AMERICANA  HACKBERRY CELTIS LAEVEGATA  HACKBERRY CELTIS LAEVEGATA  CEDAR ELM ULMUS CRASSIFOLIA  ASTERN RED CEDAR JUNIPERUS VIRGINIANA  ASTERN RED CEDAR JUNIPERUS VIRGINIANA  HONEY LOCUST GLEDITSIA TRIOCANTHA  HACKBERRY CELTIS LAEVEGATA  HACKBERRY CELTIS LAEVEGATA  HACKBERRY CELTIS LAEVEGATA  BOIS D ARC MACLURA POMIFERA  HACKBERRY CELTIS LAEVEGATA  ASTERN RED CEDAR JUNIPERUS VIRGINIANA  BOIS D ARC MACLURA POMIFERA  HACKBERRY CELTIS LAEVEGATA  ASTERN RED CEDAR JUNIPERUS VIRGINIANA  BOIS D ARC MACLURA POMIFERA  HACKBERRY CELTIS LAEVEGATA  STERN RED CEDAR JUNIPERUS VIRGINIANA	HACKBERRY CELTIS LAEVEGATA  HACKBERRY CELTIS LAEVEGATA  AMERICAN ELM ULMUS AMERICANA  HACKBERRY CELTIS LAEVEGATA  HACKBERRY CELTIS LAEVEGATA  HACKBERRY CELTIS LAEVEGATA  HACKBERRY CELTIS LAEVEGATA  CEDAR ELM ULMUS CRASSIFOLIA  STERN RED CEDAR JUNIPERUS VIRGINIANA  ASTERN RED CEDAR JUNIPERUS VIRGINIANA  HONEY LOCUST GLEDITSIA TRIOCANTHA  HACKBERRY CELTIS LAEVEGATA  HACKBERRY CELTIS LAEVEGATA  HACKBERRY CELTIS LAEVEGATA  HACKBERRY CELTIS LAEVEGATA  BOIS D ARC MACLURA POMIFERA   HACKBERRY CELTIS LAEVEGATA  HACKBERRY CELTIS LAEVEGATA  AMERICAN ELM ULMUS AMERICANA  HACKBERRY CELTIS LAEVEGATA  CEDAR ELM ULMUS CRASSIFOLIA  STERN RED CEDAR JUNIPERUS VIRGINIANA  STERN RED CEDAR JUNIPERUS VIRGINIANA  HONEY LOCUST GLEDITSIA TRIOCANTHA  HACKBERRY CELTIS LAEVEGATA  BOIS D ARC MACLURA POMIFERA  BOIS D ARC MACLURA  BOIS D ARC MACLURA  BOIS D ARC MACLURA  BOIS D AR	HACKBERRY CELTIS LAEVEGATA  8.00 FAIR CROWDED, DECLINE HACKBERRY CELTIS LAEVEGATA 8.00 FAIR CROWDED, DECLINE AMERICAN ELM ULMUS AMERICANA 7.00 FAIR CROWDED, DECLINE HACKBERRY CELTIS LAEVEGATA 4.00 FAIR CROWDED, DECLINE HACKBERRY CELTIS LAEVEGATA 9.00 FAIR CROWDED, DECLINE CEDAR ELM ULMUS CRASSIFOLIA 9.00 FAIR CROWDED, DECLINE USTERN RED CEDAR JUNIPERUS VIRGINIANA 12.00 FAIR CROWDED, DECLINE CROWDED, DECLINE USTERN RED CEDAR JUNIPERUS VIRGINIANA 8.00 FAIR CROWDED, DECLINE HONEY LOCUST GLEDITSIA TRIOCANTHA 6.00 FAIR CROWDED, DECLINE HACKBERRY CELTIS LAEVEGATA 6.00 FAIR CROWDED, DECLINE HACKBERRY CELTIS LAEVEGATA 6.00 FAIR CROWDED, DECLINE HACKBERRY CELTIS LAEVEGATA 6.00 FAIR CROWDED, DECLINE BOIS D ARC MACLURA POMIFERA 10.00 FAIR CROWDED, DECLINE BOIS D ARC MACLURA POMIFERA 8.00 FAIR CROWDED, DECLINE CREEN PLOCED PROBLEM PROBLEM 8.00 FAIR CROWDED, DECLINE 8.00 FAIR CROWDED, DECLINE 8.00 FAIR CROWDED, DECLINE 8.00 FAIR CROWDED, DECLINE	HACKBERRY CELTIS LAEVEGATA  8.00 FAIR CROWDED, DECLINE HACKBERRY CELTIS LAEVEGATA 8.00 FAIR CROWDED, DECLINE CROWDED, DECLINE HACKBERRY CELTIS LAEVEGATA A.00 HAIR CROWDED, DECLINE HACKBERRY CELTIS LAEVEGATA A.00 HAIR CROWDED, DECLINE CROWDED, DECLINE HACKBERRY CELTIS LAEVEGATA A.00 FAIR CROWDED, DECLINE CROWDED	HACKBERRY CELTIS LAEVEGATA  B.00  HACKBERRY CELTIS LAEVEGATA  B.00  FAIR  CROWDED, DECLINE  B.00  AMERICAN ELMI ULMUS AMERICANA  7.00  FAIR  CROWDED, DECLINE  HACKBERRY CELTIS LAEVEGATA  4.00  FAIR  CROWDED, DECLINE  HACKBERRY CELTIS LAEVEGATA  4.00  FAIR  CROWDED, DECLINE  HACKBERRY CELTIS LAEVEGATA  9.00  FAIR  CROWDED, DECLINE  9.00  CEDAR ELMI ULMUS CRASSIFOLIA  9.00  FAIR  CROWDED, DECLINE  STERN RED CEDAR JUNIPERUS VIRGINIANA  8.00  FAIR  CROWDED, DECLINE  STERN RED CEDAR JUNIPERUS VIRGINIANA  8.00  FAIR  CROWDED, DECLINE  B.00  HACKBERRY CELTIS LAEVEGATA  6.00  FAIR  CROWDED, DECLINE  HACKBERRY CELTIS LAEVEGATA  6.00  FAIR  CROWDED, DECLINE  6.00  BOIS D ARC MACLURA POMIFERA  6.00  FAIR  CROWDED, DECLINE  6.00  BOIS D ARC MACLURA POMIFERA  6.00  FAIR  CROWDED, DECLINE  6.00  BOIS D ARC MACLURA POMIFERA  6.00  FAIR  CROWDED, DECLINE  6.00  BOIS D ARC MACLURA POMIFERA  8.00  FAIR  CROWDED, DECLINE  6.00  BOIS D ARC MACLURA POMIFERA  8.00  FAIR  CROWDED, DECLINE  6.00  BOIS D ARC MACLURA POMIFERA  8.00  FAIR  CROWDED, DECLINE  8.00  BOIS D ARC MACLURA POMIFERA  8.00  FAIR  CROWDED, DECLINE  8.00  BOIS D ARC MACLURA POMIFERA  8.00  FAIR  CROWDED, DECLINE  8.00  HACKBERRY CELTIS LAEVEGATA  6.00  FAIR  CROWDED, DECLINE  8.00  HACKBERRY CELTIS LAEVEGATA  8.00  FAIR  CROWDED, DECLINE  8.00  HACKBERRY CELTIS LAEVEGATA  8.0	HACKBERRY CELTIS LAEVEGATA  8.00 FAIR CROWDED, DECLINE 8.00 AMERICAN ELM ULMUS AMERICANA 7.00 FAIR CROWDED, DECLINE 7.00 HACKBERRY CELTIS LAEVEGATA 4.00 FAIR CROWDED, DECLINE 4.00 HACKBERRY CELTIS LAEVEGATA 4.00 FAIR CROWDED, DECLINE 4.00 HACKBERRY CELTIS LAEVEGATA 9.00 FAIR CROWDED, DECLINE 9.00  FAIR CROWDED, DECLINE 9.00  FAIR CROWDED, DECLINE 9.00  FAIR CROWDED, DECLINE 9.00 FAIR CROWDED, DECLINE 9.00 FAIR CROWDED, DECLINE 9.00 FAIR CROWDED, DECLINE 9.00 FAIR CROWDED, DECLINE 9.00 FAIR CROWDED, DECLINE 9.00 FAIR CROWDED, DECLINE 8.00 HONEY LOCUST GLEDITSIA TRIOCANTHA 6.00 FAIR CROWDED, DECLINE 6.00 HACKBERRY CELTIS LAEVEGATA 6.00 FAIR CROWDED, DECLINE 8.00	HACKBERRY CELTIS LAEVEGATA	

TREE REMOVAL SUMMARY					
		MITIGATION REQUIREMENT			
TOTAL CALIPER OF TREES ON SITE	10,195"	REQUIREMENT			
FEATURE TREES TO BE REMOVED (2:1 MITIGATION)	26"	52"			
NON-PROTECTED TREES TO BE REMOVED (NO MITIGATION)	2,324"	0"			
PRIMARY PROTECTED TREES TO BE REMOVED (1:1 MITIGATION)	219"	219"			
SECONDARY PROTECTED TREES TO BE REMOVED (0.5:1 MITIGATION)	330"	165"			
TOTAL MITIGATION REQUIRED		436"			





THIS DOCUMENT IS RELEASED
FOR THE PURPOSE OF
PRELIMINARY REVIEW UNDER THE
AUTHORITY OF KEATON L. MAI,
P.E. 125077 ON 3/11/2022
IT IS NOT TO BE USED FOR
CONSTRUCTION PURPOSES.

SERV STAT INCL REPR	TICE AN UTOR UDINO ODUCE	ID ARE Y AND COP DORU	PROTI OTHI YRIGH SED FO	ECTED ER RE IT. TH IR ANY	OF PRI BY CO SERVI IEY MA PURPO DIMENS	MMON ED RIC AY NO SE WIT	LAW, SHTS T BE HOUT
ВҮ							
					drawn by	designed by	approved by
REVISION DESCRIPTION					200–672	3/11/2022 - 3:44 pm	EXHIBIT — TREE REMOVAL_2022—03—11.dwg
# DATE					project no.   200-672	date	dwg.

TREE REMOVAL EXHIBIT
REEKSIDE COMMONS ACCESS DRIVE
NWC STATE HIGHWAY 205 & FM 549
ROCKWALL, TEXAS

SHEET

TRE-2

CAUTION NOTICE TO CONTRACTORS
THE CONTRACTOR IS SPECIFICALLY CAUTIONED THAT THE LOCATION AND/OR ELEVATION

CEDAR ELM ULMUS CRASSIFOLIA

HACKBERRY CELTIS LAEVEGATA

HACKBERRY CELTIS LAEVEGATA

BOIS D ARC MACLURA POMIFERA

HACKBERRY CELTIS LAEVEGATA

OF EXISTING UTILITIES AS SHOWN ON THESE PLANS IS BASED ON RECORDS OF THE VARIOUS UTILITY COMPANIES AND, WHERE POSSIBLE, MEASUREMENTS TAKEN IN THE FIELD. THE INFORMATION IS NOT TO BE RELIED ON AS BEING EXACT OR COMPLETE. THE CONTRACTOR MUCH CALL 811 AT LEAST 72 HOURS BEFORE ANY EXCAVATION TO REQUEST EXACT FIELD LOCATIONS OF THE UTILITIES. IT SHALL BE THE RESPONSIBILITY OF THE CONTRACTOR TO RELOCATED ALL EXISTING UTILITIES WHICH CONFLICT WITH THE PROPOSED IMPROVEMENTS SHOWN ON THESE PLANS.

7.00 FAIR CROWDED, DECLINE

4.00 FAIR CROWDED, DECLINE

CROWDED, DECLINE

CROWDED, DECLINE

CROWDED, DECLINE

8.00 FAIR

6.00 FAIR

6.00 FAIR

7.00

8.00

6.00

6.00

4.00

# Parcel Map Check Report

Client:

Prepared by:

Tract One

Jacob

Creekside Commons

**Texas Heritage Surveying** 

2002727-2

10610 Metric Drive

Date: 5/13/2021 4:12:29 PM

Parcel Name: Boundary - AVAT P - Lots: 3

Description:

Process segment order counterclockwise: False

Enable mapcheck across chord: False

North:7,009,446.2141'

East:2,604,961.9068'

Segment# 1: Line

Course: N88°45'13"E

North: 7,009,486.4610'

Length: 1,850.38'

East: 2,606,811.8490'

Segment# 2: Line

Course: S33°19'17"E

North: 7,009,390.6380'

Length: 114.68'

East: 2,606,874.8440'

Segment# 3: Curve

Length: 81.75'

Delta: 4°03'19"

Chord: 81.73'

Radius: 1,155.00'

Tangent: 40.89'

Course: S58°43'21"W

Course In: N33°18'18"W

Course Out: S29°14'59"E

RP North: 7,010,355.9386'

East: 2,606,240.6411'

End North: 7,009,348.2050'

East: 2,606,804.9920'

Segment# 4: Line

Course: S60°46'14"W

Length: 382.65'

North: 7,009,161.3543'

East: 2,606,471.0665'

Segment# 5: Line

Course: S29°29'58"E

Length: 25.09'

North: 7,009,139.5163'

East: 2,606,483.4215'

Segment# 6: Line

Course: S60°45'08"W Length: 437.07'

North: 7,008,925.9704' East: 2,606,102.0750'

Segment# 7: Curve

Length: 284.58' Radius: 1,110.00' Delta: 14°41'22" Tangent: 143.08'

Chord: 283.80' Course: S53°26'21"W

Course In: S29°12'58"E Course Out: N43°54'20"W

RP North: 7,007,957.1764' East: 2,606,643.8673' End North: 7,008,756.9160' East: 2,605,874.1170'

Segment# 8: Line

Course: S46°00'24"W Length: 117.82'

East: 2,605,789.3560' North: 7,008,675.0820'

Segment# 9: Line

Course: N88°17'09"W Length: 13.64'

North: 7,008,675.4900' East: 2,605,775.7220'

Segment# 10: Line

Course: N45°52'38"W Length: 99.40'

North: 7,008,744.6900' East: 2,605,704.3700'

Segment# 11: Line

Course: S44°09'02"W Length: 19.03'

North: 7,008,731.0370' East: 2,605,691.1160'

Segment# 12: Line

Course: N45°52'18"W Length: 863.35'

North: 7,009,332.1582' East: 2,605,071.4194'

Segment# 13: Line

Course: N43°50'09"W Length: 158.12'

East: 2,604,961.9068' North: 7,009,446.2141'

Perimeter: 4,447.54' Area: 793,730.47Sq.Ft.

Course: S87°24'24"W Error Closure: 0.0088

# Parcel Map Check Report

Client:

Prepared by:

Tract Two

Jacob

Creekside Commons

Texas Heritage Surveying

2002727-2

10610 Metric Drive

Date: 5/13/2021 4:13:48 PM

Parcel Name: Boundary - AVAT P - Lots: 4

Description:

Process segment order counterclockwise: False

Enable mapcheck across chord: False

North:7,009,496.7193'

East:2,607,275.5829'

Segment# 1: Line

Course: N88°24'18"E

Length: 131.64'

North: 7,009,500.3835'

East: 2,607,407.1745'

Segment# 2: Line

Course: S46°47'44"W

Length: 395.00'

North: 7,009,229.9644'

East: 2,607,119.2535'

Segment# 3: Line

Course: \$57°25'35"W

Length: 412.22'

North: 7,009,008.0315'

East: 2,606,771.8760'

Segment# 4: Line

Course: S0°04'58"W

Length: 1,297.07'

North: 7,007,710.9615'

East: 2,606,770.0051'

Segment# 5: Line

Course: N45°52'13"W

Length: 1,230.96'

North: 7,008,568.0637'

East: 2,605,886.4623'

Segment# 6: Line

Course: N1°00'24"E

Length: 6.34'

North: 7,008,574.3989'

East: 2,605,886.5736'

Segment# 7: Line

Course: N46°00'24"E

North: 7,008,656.2329'

Length: 117.82'

East: 2,605,971.3346'

Segment# 8: Curve

Length: 248.45'
Delta: 14°40'31"

Chord: 247.77'

Course In: S43°53'00"E RP North: 7,007,957.1071' End North: 7,008,803.7700' Radius: 970.00' Tangent: 124.91'

Course: N53°27'16"E

Course Out: N29°12'29"W

East: 2,606,643.7280' East: 2,606,170.3882'

Segment# 9: Line

Course: N60°44'32"E

North: 7,008,947.0931'

Length: 293.25'

East: 2,606,426.2298'

Segment# 10: Line

Course: S29°15'28"E

North: 7,008,925.2823'

Length: 25.00'

East: 2,606,438.4483'

Segment# 11: Line

Course: N60°46'14"E

North: 7,009,182.4849'

Length: 526.72'

East: 2,606,898.1012'

Segment# 12: Curve

Length: 493.93'
Delta: 21°02'27"

Chord: 491.16'

Course In: N29°15'19"W RP North: 7,010,355.9354' End North: 7,009,496.7193' Radius: 1,345.00' Tangent: 249.78'

Course: N50°13'28"E

Course Out: S50°17'46"E East: 2,606,240.7933'

East: 2,607,275.5829'

Perimeter: 5,178.40' Error Closure: 0.0063

Error North: 0.00315

Area: 708,413.64Sq.Ft. Course: N59°52'37"W

East: -0.00544

Precision 1: 821,968.25



#### **MEMORANDUM**

TO: Mary Smith, City Manager

CC: Honorable Mayor and City Council

FROM: Ryan Miller, Director of Planning and Zoning

DATE: November 7, 2022

SUBJECT: P2022-053; MASTER PLAT FOR THE QUAIL HALLOW SUBDIVISION

Attachments
Case Memo
Development Application
Location Map
Master Plat

#### Summary/Background Information

Consider a request by Humberto Johnson, Jr. of the Skorburg Company on behalf of Larry Hance of R & R Investments for the approval of a *Master Plat* for the Quail Hollow Subdivision consisting of 250 single-family residential lots on a 85.63-acre tract of land identified as Tracts 2-01, 2-04, 2-05 & 2-06 of the P. B. Harrison Survey, Abstract No. 97, City of Rockwall, Rockwall County, Texas, zoned Planned Development District 96 (PD-96) for Single-Family 10 (SF-10) District land uses, situated within the SH-205 By-Pass Overlay (SH-205 BY OV) District, generally located at the southeast corner of the intersection of Hays Road and John King Boulevard, and take any action necessary.

#### **Action Needed**

The City Council is being asked to approve, approve with conditions, or deny the proposed *Master Plat*.



PHONE: (972) 771-7745 • EMAIL: PLANNING@ROCKWALL.COM

TO: Mayor and City Council DATE: November 7, 2022

**APPLICANT:** Humberto Johnson JR; Skorburg Company

CASE NUMBER: P2022-053; Master Plat for the Quail Hallow Subdivision

#### **SUMMARY**

Consider a request by Humberto Johnson, Jr. of the Skorburg Company on behalf of Larry Hance of R & R Investments for the approval of a <u>Master Plat</u> for the Quail Hollow Subdivision consisting of 250 single-family residential lots on a 85.63-acre tract of land identified as Tracts 2-01, 2-04, 2-05 & 2-06 of the P. B. Harrison Survey, Abstract No. 97, City of Rockwall, Rockwall County, Texas, zoned Planned Development District 96 (PD-96) for Single-Family 10 (SF-10) District land uses, situated within the SH-205 By-Pass Overlay (SH-205 BY OV) District, generally located at the southeast corner of the intersection of Hays Road and John King Boulevard, and take any action necessary.

#### **PLAT INFORMATION**

- ☑ The applicant is requesting the approval of an amended <u>Master Plat</u> for the Quail Hallow Subdivision. The Quail Hallow Subdivision will be a two (2) phase, master planned community that will consist of 250 single-family residential lots on an 85.63-acre tract of land. The <u>Master Plat</u> indicates the phasing lines, location of the trails, canopy trees within the open space, and the amenities for the proposed subdivision.
- ☑ The subject property was annexed on March 16, 1998 by *Ordinance No. 98-10* [Case No. A1998-001]. At the time of annexation, the subject property was zoned Agricultural (AG) District. According to the Rockwall Central Appraisal District (RCAD), currently situated on the subject property is: [1] a 2,236 SF single-family home, [2] a 64 SF storage building, [3] a 2,400 SF metal storage building, [4] a 2,208 SF barn, [5] an 897 SF storage shed, and [6] an 864 SF storage building. All of these improvements were constructed in 1975. On August 15, 2022, the City Council approved *Ordinance No. 22-44* rezoning the subject property from an Agricultural (AG) District to Planned Development District 96 (PD-96). On September 19, 2022, the City Council approved a *Preliminary Plat* [Case No. P2022-037] and Master Plat [Case No. P2022-039] for the subject property. At the time of approval of the Master Plat, the applicant proposed different phase lines.
- ☑ The surveyor has completed the majority of the technical revisions requested by staff, and this plat -- conforming to the requirements for master plats as stipulated by the Chapter 38, Subdivisions, of the Municipal Code of Ordinances -- is recommended for conditional approval pending the completion of final technical modifications and submittal requirements.
- ☑ Conditional approval of this plat by the City Council shall constitute approval subject to the conditions stipulated in the *Conditions of Approval* section below.
- ☑ With the exception of the items listed in the *Conditions of Approval* section of this case memo, this plat is in substantial compliance with the requirements of Chapter 38, *Subdivisions*, of the Municipal Code of Ordinances.

#### **CONDITIONS OF APPROVAL**

If the City Council chooses to approve of the <u>Master Plat</u> for the <u>Quail Hallow Subdivision</u>, staff would propose the following conditions of approval:

- (1) All technical comments from the Engineering, Planning and Fire Departments shall be addressed prior to the filing of this plat:
- (2) The property owner shall be required to adhere to the conditions of approval pertaining to *Park Fees* adopted by the City Council on September 19, 2022, and which are as follows:
  - (a) The property owner shall pay pro-rata equipment fees of \$122,250 (i.e. \$489.00 x 250 Lots).
  - (b) The property owner shall pay cash-in-lieu of land fees of \$129,000.00 (i.e. \$516.00 x 250 Lots)
- (3) Any construction resulting from the approval of this <u>Master Plat</u> shall conform to the requirements set forth by the Unified Development Code (UDC), the International Building Code (IBC), the Rockwall Municipal Code of Ordinances, city adopted engineering and fire codes and with all other applicable regulatory requirements administered and/or enforced by the state and federal government.

#### PLANNING AND ZONING COMMISSION

On October 25, 2022, the Planning and Zoning Commission made a motion to recommend approval of the <u>Master Plat</u> by a vote of 7-0.



### **DEVELOPMENT APPLICATION**

City of Rockwall Planning and Zoning Department 385 S. Goliad Street Rockwall, Texas 75087

STAFF USE ONLY

PLANNING & ZONING CASE NO. P2022-053

**NOTE:** THE APPLICATION IS NOT CONSIDERED ACCEPTED BY THE CITY UNTIL THE PLANNING DIRECTOR AND CITY ENGINEER HAVE SIGNED BELOW.

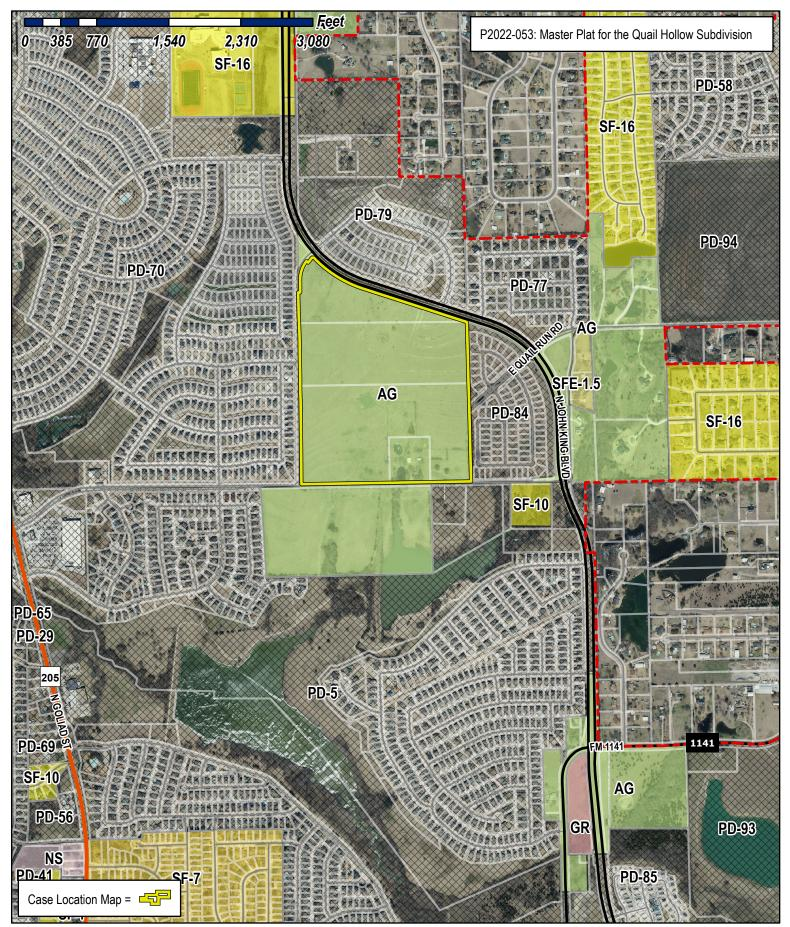
DIRECTOR OF PLANNING:

CITY ENGINEER:

PLEASE CHECK THE APPROPRIATE BOX BELOW TO INDI	ICATE THE TYPE OF	DEVELOPMENT RE	QUEST [SELECT ONLY ONE E	BOX]:		
PLATTING APPLICATION FEES:  ☑ MASTER PLAT (\$100.00 + \$15.00 ACRE) □ PRELIMINARY PLAT (\$200.00 + \$15.00 ACRE) □ FINAL PLAT (\$300.00 + \$20.00 ACRE) □ REPLAT (\$300.00 + \$20.00 ACRE) □ AMENDING OR MINOR PLAT (\$150.00) □ PLAT REINSTATEMENT REQUEST (\$100.00)  SITE PLAN APPLICATION FEES: □ SITE PLAN (\$250.00 + \$20.00 ACRE) □ AMENDED SITE PLAN/ELEVATIONS/LANDSCAPING	PLAN (\$100.00)	ZONING APPLICATION FEES:  ZONING CHANGE (\$200.00 + \$15.00 ACRE)  SPECIFIC USE PERMIT (\$200.00 + \$15.00 ACRE)  PD DEVELOPMENT PLANS (\$200.00 + \$15.00 ACRE)  OTHER APPLICATION FEES:  TREE REMOVAL (\$75.00)  VARIANCE REQUEST/SPECIAL EXCEPTIONS (\$100.00)  NOTES:  IN DETERMINING THE FEE, PLEASE USE THE EXACT ACREAGE WHEN MULTIPLYING BY THE PER ACRE AMOUNT. FOR REQUESTS ON LESS THAN ONE ACRE, ROUND UP TO ONE (1) ACRE.  A \$1,000.00 FEE WILL BE ADDED TO THE APPLICATION FEE FOR ANY REQUEST THAT INVOLVES CONSTRUCTION WITHOUT OR NOT IN COMPLIANCE TO AN APPROVED BUILDING PERMIT.				
PROPERTY INFORMATION (PLEASE PRINT)		-				
ADDRESS 1244 E Quail Run Re	d Rockwall Te	exas 75087				
SUBDIVISION			LOT	BLOCK		
GENERAL LOCATION				BEOOK		
ZONING, SITE PLAN AND PLATTING INFOR	MATION [PLEASE	151				
CURRENT ZONING AG		CURRENT USE	AG			
PROPOSED ZONING PD		PROPOSED USE	PD			
ACREAGE <b>85.629</b>	LOTS [CURRENT]	1	LOTS [PROPOSE	D] <b>250</b>		
SITE PLANS AND PLATS: BY CHECKING THIS BOX YOU REGARD TO ITS APPROVAL PROCESS, AND FAILURE TO RESULT IN THE DENIAL OF YOUR CASE.	J ACKNOWLEDGE THA ADDRESS ANY OF ST	AT DUE TO THE PASS TAFF'S COMMENTS B'	SAGE OF <u>HB3167</u> THE CITY NO Y THE DATE PROVIDED ON THE	LONGER HAS FLEXIBILITY WITH DEVELOPMENT CALENDAR WILL		
OWNER/APPLICANT/AGENT INFORMATION	[PLEASE PRINT/CHEC	CK THE PRIMARY COM	TACT/ORIGINAL SIGNATURES A	RE REQUIRED]		
□ OWNER R&R Hance Investmen	nts	✓ APPLICANT	Skorburg Company			
CONTACT PERSON Larry Hance	C	CONTACT PERSON	Humberto Johns	son Jr, PE		
ADDRESS 6946 Sperry St		ADDRESS	8214 westchester	Dr STE 900		
CITY, STATE & ZIP Dallas, Tx 75225		CITY, STATE & ZIP	Dallas, Tx 75225			
PHONE <b>214-207-4362</b>		PHONE	682-225-5834			
E-MAIL		E-MAIL	jrjohnson@skorb	urgcompany.com		
NOTARY VERIFICATION [REQUIRED] BEFORE ME, THE UNDERSIGNED AUTHORITY, ON THIS DAY PER STATED THE INFORMATION ON THIS APPLICATION TO BE TRUE.	SONALLY APPEARED AND CERTIFIED THE F	Larry Hance OLLOWING:	[OWNE	R] THE UNDERSIGNED, WHO		
HEREBY CERTIFY THAT I AM THE OWNER FOR THE PURPOSE OF THIS APPLICATION; ALL INFORMATION SUBMITTED HEREIN IS TRUE AND CORRECT; AND THE APPLICATION FEE OF 2004-72 1365. TO COVER THE COST OF THIS APPLICATION, HAS BEEN PAID TO THE CITY OF ROCKWALL ON THIS THE DAY OF COMMENT OF THE COST OF THIS APPLICATION, I AGREE THAT THE CITY OF ROCKWALL (I.E. "CITY") IS AUTHORIZED AND PERMITTED TO PROVIDE NFORMATION CONTAINED WITHIN THIS APPLICATION TO THE PUBLIC. THE CITY IS ALSO AUTHORIZED AND PERMITTED TO REPRODUCE ANY COPYRIGHTED INFORMATION UBMITTED IN CONJUNCTION WITH THIS APPLICATION, IF SUCH REPRODUCTION IS ASSOCIATED OR IN RESPONSE TO A REQUEST FOR PUBLIC INFORMATION."						
SIVEN LINDED MY HAND AND SEAL OF OFFICE ON THIS THE	Dot	= 20.	William A VA	JORDVALALTONE		

PUBLIC IN AND FOR THE STATE OF TEXAS MONTH

Notary Public for the State of Montana

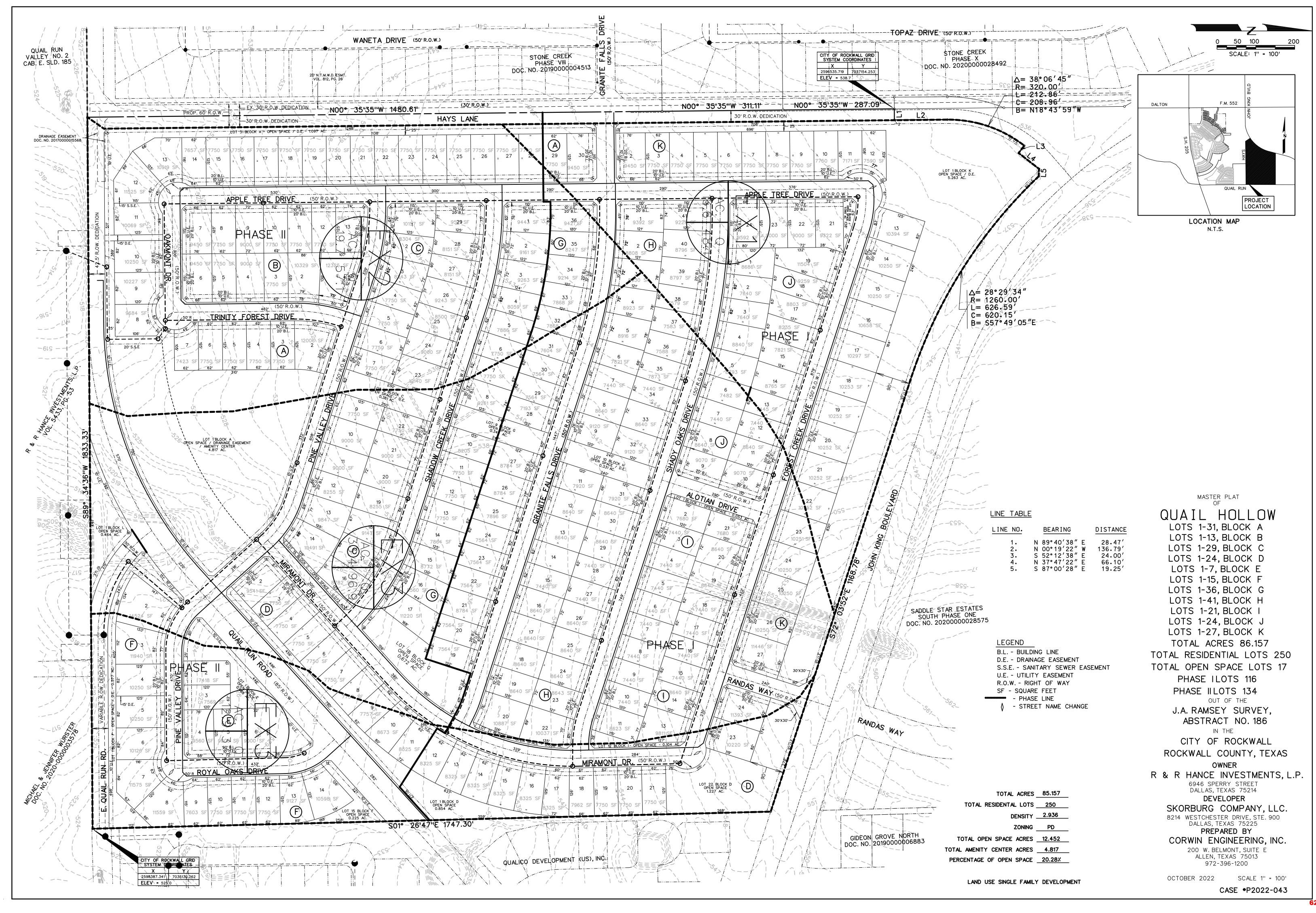




# City of Rockwall Planning & Zoning Department

Planning & Zoning Department 385 S. Goliad Street Rockwall, Texas 75032 (P): (972) 771-7745 (W): www.rockwall.com The City of Rockwall GIS maps are continually under development and therefore subject to change without notice. While we endeavor to provide timely and accurate information, we make no guarantees. The City of Rockwall makes no warranty, express or implied, including warranties of merchantability and fitness for a particular purpose. Use of the information is the sole responsibility of the user.







#### **MEMORANDUM**

TO: Mary Smith, City Manager

CC: Honorable Mayor and City Council

FROM: Ryan Miller, Director of Planning and Zoning

DATE: November 7, 2022

SUBJECT: P2022-054; FINAL PLAT FOR LOTS 1-3, BLOCK A, DUWEST ADDITION


Attachments
Case Memo
Development Application
Location Map
Final Plat

#### Summary/Background Information

Consider a request by Bowen Hendrix of DuWest Realty, LLC for the approval of a Final Plat for Lots 1-3, Block A, DuWest Addition being an 8.684-acre tract of land identified as Tract 3-10 of the S. King Survey, Abstract No. 131, City of Rockwall, Rockwall County, Texas, zoned Planned Development District 70 (PD-70) for limited General Retail (GR) District land uses, situated within the North SH-205 Overlay (N. SH-205 OV) District, located on the eastside of N. Goliad Street [SH-205] north of the intersection of Quail Run Road and N. Goliad Street [SH-205], and take any action necessary.

#### **Action Needed**

The City Council is being asked to approve, approve with conditions, or deny the proposed *Final Plat*.



PHONE: (972) 771-7745 • EMAIL: PLANNING@ROCKWALL.COM

TO: Mayor and City Council DATE: November 7, 2022

**APPLICANT:** Bowen Hendrix; *DuWest Realty, LLC* 

**CASE NUMBER:** P2022-054; Final Plat for Lots 1-3, Block A, Duwest Addition

#### **SUMMARY**

Consider a request by Bowen Hendrix of DuWest Realty, LLC for the approval of a <u>Final Plat</u> for Lots 1-3, Block A, DuWest Addition being an 8.684-acre tract of land identified as Tract 3-10 of the S. King Survey, Abstract No. 131, City of Rockwall, Rockwall County, Texas, zoned Planned Development District 70 (PD-70) for limited General Retail (GR) District land uses, situated within the North SH-205 Overlay (N. SH-205 OV) District, located on the eastside of N. Goliad Street [SH-205] north of the intersection of Quail Run Road and N. Goliad Street [SH-205], and take any action necessary.

#### **PLAT INFORMATION**

- ☑ The applicant is requesting the approval of a *Final Plat* for an 8.684-acre tract of land (*i.e. Tract 3-10 of the S. King Survey, Abstract No. 131*) for the purpose of creating three (3) lots (*i.e. Lots 1-3, Block A, Duwest Addition*) to establish the fire lanes and utility easements necessary to develop the property.
- ☑ The subject property was annexed on February 6, 1961 by Ordinance No. 61-02 [Case No. A1961-002]. At the time of annexation, the subject property was zoned Agricultural (AG) District. On April 2, 2007, the City Council adopted Ordinance No. 07-13 [Case No. Z2007-006], which rezoned a 395.075-acre tract of land -- that included the subject property -- from an Agricultural (AG) District to Planned Development District 70 (PD-70) for Single-Family 10 (SF-10) District and limited General Retail (GR) District land uses. On October 19, 2009, the City Council adopted Ordinance No. 09-44 [Case No. Z2009-018, which amended the concept plan and development standards for Planned Development District 70 (PD-70). On February 6, 2017, the City Council approved a PD Development Plan [Ordinance No. 17-08; Case No. Z2016-049] for the subject property in accordance with the requirements of Planned Development District 70 (PD-70). On January 3, 2022, the City Council approved a subsequent PD Development Plan [Ordinance No. 22-01; Case No. Z2021-048], which superseded Ordinance No. 17-08 and provided a plan for two (2), ~10,000 SF multi-tenant restaurant/retail buildings, a ~5,400 SF retail building, and a ~4,000 SF drive-through restaurant. On March 7, 2022, the City Council approved a Specific Use Permit (SUP) [Case No. Z2022-003] for two (2) restaurants, 2,000 SF or More with Drive-Through or Drive-In on the proposed Lot 2. On April 12, 2022, the Planning and Zoning Commission approved a site plan [Case No. SP2022-012] for the two (2) restaurant/retail buildings on the proposed Lot 2. On July 26, 2022, the Planning and Zoning Commission approved a variance [Case No. MIS2022-016] to the driveway spacing requirements to allow an additional driveway off of Quail Run Road. On October 3, 2022, the City Council approved a Specific Use Permit (SUP) [Case No. Z2022-042] to allow a restaurant, 2,000 SF or More with Drive-Through or Drive-In on the proposed Lot 1.
- ☑ The surveyor has completed the majority of the technical revisions requested by staff, and this plat -- conforming to the requirements for plats as stipulated by the Chapter 38, Subdivisions, of the Municipal Code of Ordinances -- is recommended for conditional approval pending the completion of final technical modifications and submittal requirements.
- ☑ Conditional approval of this *Final Plat* by the City Council shall constitute approval subject to the conditions stipulated in the *Conditions of Approval* section below.
- ☑ With the exception of the items listed in the *Conditions of Approval* section of this case memo, this plat is in substantial compliance with the requirements of Chapter 38, *Subdivisions*, of the Municipal Code of Ordinances.

#### **CONDITIONS OF APPROVAL**

If the City Council chooses to approve the <u>Final Plat</u> for Lots 1-3, <u>Block A</u>, <u>Duwest Addition</u>, staff would propose the following conditions of approval:

- (1) All technical comments from the Engineering, Planning and Fire Departments shall be addressed prior to the filing of this plat; and,
- (2) Any construction resulting from the approval of this <u>Final Plat</u> shall conform to the requirements set forth by the Unified Development Code (UDC), the International Building Code (IBC), the Rockwall Municipal Code of Ordinances, city adopted engineering and fire codes and with all other applicable regulatory requirements administered and/or enforced by the state and federal government.

#### PLANNING AND ZONING COMMISSION

On October 25, 2022, the Planning and Zoning Commission approved a motion to recommend approval of the final plat by a vote of 7-0.



# **DEVELOPMENT APPLICATION**

City of Rockwall Planning and Zoning Department 385 S. Goliad Street Rockwall, Texas 75087

STAFF USE ONLY -

PLANNING & ZONING CASE NO.

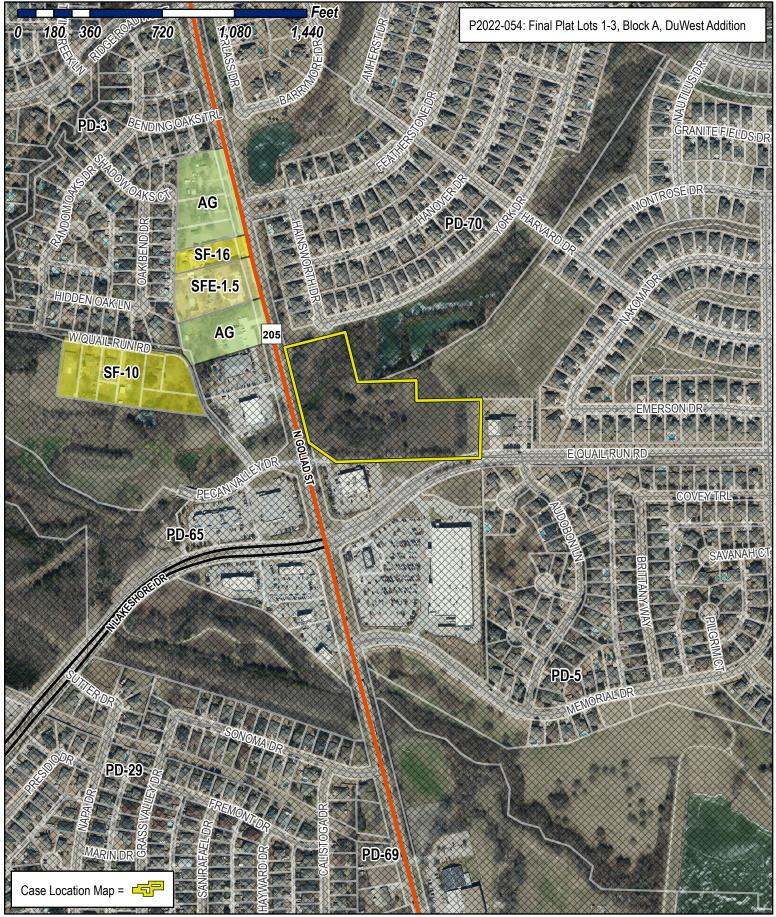
NOTE: THE APPLICATION IS NOT CONSIDERED ACCEPTED BY THE CITY UNTIL THE PLANNING DIRECTOR AND CITY ENGINEER HAVE SIGNED BELOW.

DIRECTOR OF PLANNING:

CITY ENGINEER:

DI EACE CLIECUTE				SITY ENGINEER:			
PLEASE CHECK THE A	PPROPRIATE BOX BELOW TO II	NDICATE THE TYPE OF	DEVELOPMENT	REQUEST [SELECT ONLY ONE BOX]:			
☐ MASTER PLAT (\$☐ PRELIMINARY PL ☐ FINAL PLAT (\$300.00 ☐ REPLAT (\$300.00 ☐ AMENDING OR M ☐ PLAT REINSTATE  SITE PLAN APPLICA ☐ SITE PLAN (\$250.00	100.00 + \$15.00 ACRE) 1 AT (\$200.00 + \$15.00 ACRE) 1 0.00 + \$20.00 ACRE) 1 + \$20.00 ACRE) 1 INOR PLAT (\$150.00) MENT REQUEST (\$100.00)		ZONING APPLICATION FEES:  ZONING CHANGE (\$200.00 + \$15.00 ACRE) 1  SPECIFIC USE PERMIT (\$200.00 + \$15.00 ACRE) 1  PD DEVELOPMENT PLANS (\$200.00 + \$15.00 ACRE) 1  OTHER APPLICATION FEES:  TREE REMOVAL (\$75.00)  VARIANCE REQUEST (\$100.00)  NOTES:  1: IN DETERMINING THE FEE, PLEASE USE THE EXACT ACREAGE WHEN MULTIPLYING BY THE PER ACRE AMOUNT FOR REQUESTS ON LESS THAN ONE ACRE, ROUND UP TO ONE (1) ACRE.				
PROPERTY INFOR	MATION [PLEASE PRINT]						
ADDRESS	not yet assigned*						
SUBDIVISION							
GENERAL LOCATION	NEC E Quail Run Road	d and 205		LOT BLOCK			
ZONING, SITE PLA	N AND PLATTING INFO						
<b>CURRENT ZONING</b>	PD-70	MINITION PLEASE PR					
PROPOSED ZONING	100 and 100 an		CURRENT US	ondeveloped land			
ACREAGE	PD-70		PROPOSED USE	Commercial (Retail)			
SAMPLANTA TO	8.684 AC	LOTS [CURRENT]		LOTS [PROPOSED]			
	- CONTONIOL			SAGE OF <u>HB3167</u> THE CITY NO LONGER HAS FLEXIBILITY WITH Y THE DATE PROVIDED ON THE DEVELOPMENT CALENDAR WILL			
OWNER/APPLICAN	T/AGENT INFORMATION	[PLEASE PRINT/CHECK ]	THE PRIMARY COM	TACT/ORIGINAL SIGNATURES ARE REQUIRED]			
			APPLICANT	DuWest Realty, LLC			
CONTACT PERSON			TACT PERSON				
ADDRESS			ADDRESS	Bowen Hendrix			
				4403 North Central Expressway			
CITY, STATE & ZIP		CITY	, STATE & ZIP	Suite 200			
PHONE				Dallas, TX 75025			
E-MAIL			E-MAIL	(=1.7) 010 1004			
NOTARY VERIFICATION OF THE UNDERSIGNE STATED THE INFORMATION OF THE UNDERSIGNED THE INFORMATION OF THE UNDERSIGNED THE UNDERSI	ION [REQUIRED] ED AUTHORITY, ON THIS DAY PERS I THIS APPLICATION TO BE TRUE A	SONALLY APPEARED BY ND CERTIFIED THE FOLLOW		bowen@duwestrealty.com			
* HEREBY CERTIFY THAT I AM TI * 5 0 2 1 INFORMATION CONTAINED WITH SUBMITTED IN CONJUNCTION WI	HE OWNER FOR THE PURPOSE OF TH TO COVER THE COST OF TH 2022. BY SIGNING THIS AI HIN THIS APPLICATION TO THE PUE TH THIS APPLICATION, IF SUCH REPR	HIS APPLICATION; ALL INFORMS APPLICATION, HAS BEEN PRICATION LAGRES THAT	RMATION SUBMITTE PAID TO THE CITY (				
GIVEN UNDER MY HAND AND SI	EAL OF OFFICE ON THIS THE	DAY OF JONNAS	1 2027	ONWATION.			
OI NOTARY PUBLIC IN AND FOR TH	WNER'S SIGNATURE STATE OF TEXAS	a Cardone	00	LISA DIANE CALDWELL Notary ID #742049 Wy Commission Expires			

DEVELOPMENT APPLICATION • CITY OF ROCKWALL • 385 SOUTH GOLIAD STREET • ROCKWALL, TX 75087 • [P] (972) 771-7745 • [F] (972) 771-7727



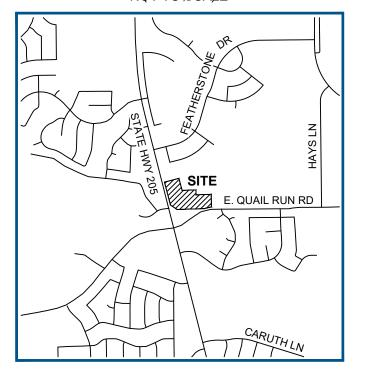


# City of Rockwall

Planning & Zoning Department 385 S. Goliad Street Rockwall, Texas 75032 (P): (972) 771-7745 (W): www.rockwall.com The City of Rockwall GIS maps are continually under development and therefore subject to change without notice. While we endeavor to provide timely and accurate information, we make no guarantees. The City of Rockwall makes no warranty, express or implied, including warranties of merchantability and fitness for a particular purpose. Use of the information is the sole responsibility of the user.



#### **VICINITY MAP** NO11" FC2,900X)LE





DRAINAGE EASEMENT

VOL. 7152, PG. 243

DRAINAGE EASEMENT

VOL. 7152, PG. 243 D.R.R.C.T.

CALLED 1.512 ACRES CITY OF ROCKWALL

VOL. 5635, PG. 211

D.R.R.C.T.

-10' ONCOR EASEMENT

VOL. 5918, PG. 305, D.R.R.C.T.

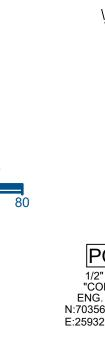
DOC. No. 2009-00422855,

E:2594246.91

APPROXIMATE-

LOCATION OF

SURVEY LINE



#### **GENERAL NOTES**

- 1. The purpose of this plat is to create two lots from an existing lot of record and to dedicate easements for site development.
- 2. This property is located in **Zone "A" & Non-Shaded Zone "X"** as scaled from the F.E.M.A. Flood Insurance Rate Map dated September 26, 2008 and is located in Community Number 480547 as shown on Map Number 48397C0030L, as affected by Letter of Map Revision with Case Number 14-06-0263P, issued April 18, 2014, and effective August 29, 2014 for the City of Rockwall, Rockwall County, Texas, Community Number 480547. The location of the Flood Zone is approximate. For the exact Flood Zone designation, contact 1-(877) FEMA MAP.
- The grid coordinates shown on this plat are based on GPS observations utilizing the AllTerra RTKNET Cooperative network. NAD 83(2011) State Plane Coordinate System (Texas North Central Zone - 4202).
- Selling a portion of this addition by metes and bounds is a violation of City Ordinance and State Law, and is subject to fines and/or withholding of utilities and building permits.
- 5. All interior property corners are marked with a 1/2-inch iron rod with a green plastic cap stamped "EAGLE SURVEYING" unless noted otherwise.
- 6. The bearings shown on this plat are based on GPS observations utilizing the AllTerra RTKNET Cooperative network. NAD 83(2011).
- 7. Property owner is responsible for repair, replacement, and maintenance off all detention and drainage systems in easements on-site.
- 8. It shall be the policy of the City of Rockwall to withhold issuing building permits until all streets, water, sewer and storm drainage systems have been accepted by the City. The approval of a plat by the City does not constitute any representation, assurance or guarantee that any building within such plat shall be approved, authorized or permit therefore issued, nor shall such approval constitute any representation, assurance or guarantee by the City of the adequacy and availability for water for personal use and fire protection within such plat, as required under Ordinance 83-54.

#### **LEGEND**

POB = POINT OF BEGINNING CIRS = CAPPED IRON ROD SET CIRF = CAPPED IRON ROD FOUND DOC. NO. = DOCUMENT NUMBER D.R.R.C.T. = DEED RECORDS, **ROCKWALL COUNTY, TEXAS** O.P.R.R.C.T.= OFFICIAL PUBLIC RECORDS. ROCKWALL COUNTY, TEXAS FIRE LANE, ACCESS, UTILITY FLAUDE & DRAINAGE EASEMENT

SUBJECT BOUNDARY - = ADJOINER BOUNDARY

--- = EASEMENT

Project

2206.067-03

Date 10/14/2022

Drafter BE **SURVEYING** 

**EAGLE SURVEYING, LLC** 222 S. Elm Street, Suite: 200 Denton, TX 76201 (940) 222-3009 TX Firm #10194177

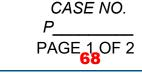
**SURVEYOR** Eagle Surveying, LLC Contact: Brad Eubanks 222 S. Elm Street, Suite: 200 Denton, TX 76201 (940) 222-3009

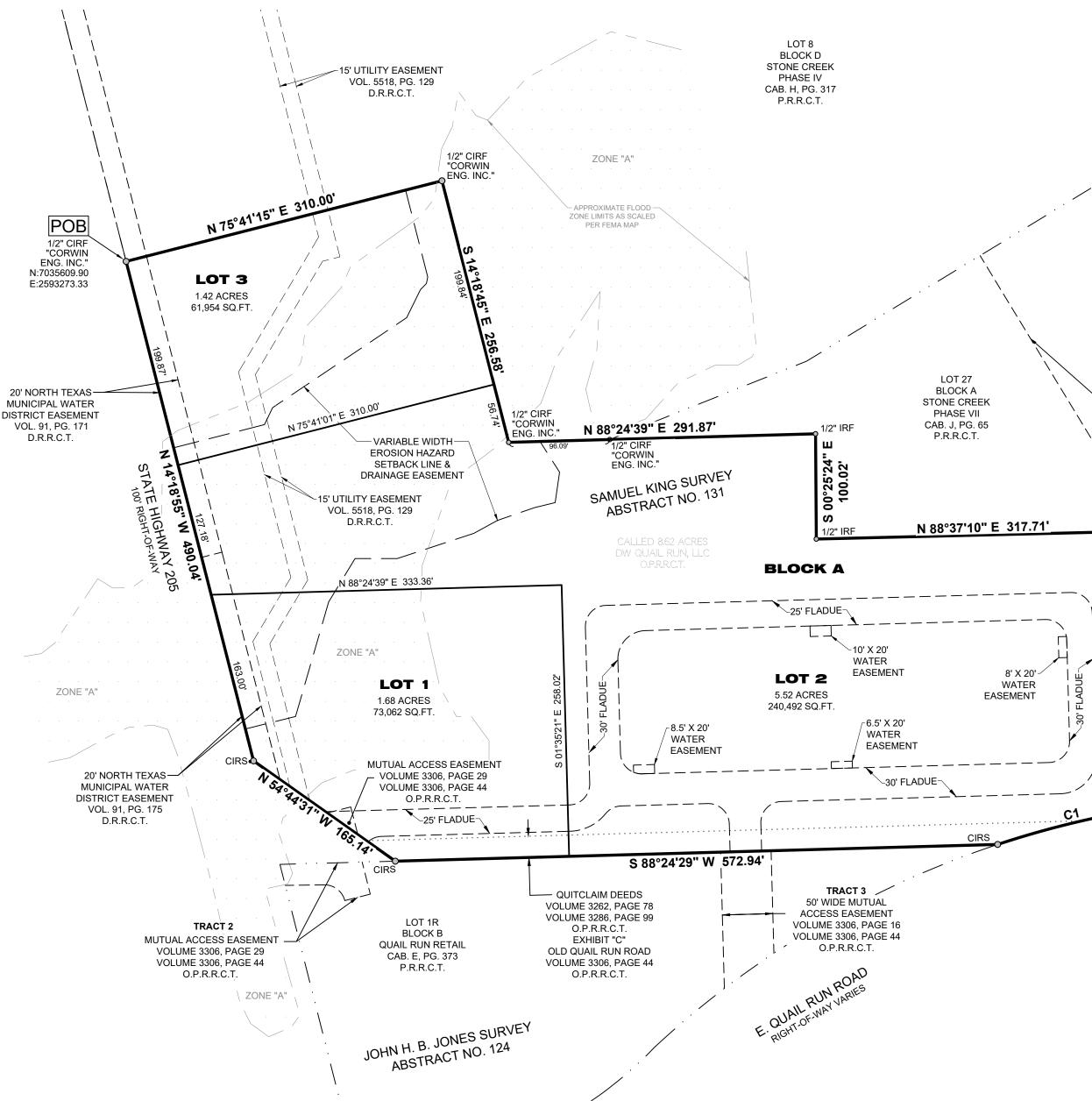
**ENGINEER** Claymoore Engineering, Inc. Contact: Matt Moore 301 S. Coleman, Suite 40 Prosper, TX 75078 (817) 281-0572

**OWNER** DW Quail Run, LLC Contact: Bowen Hendrix 4403 N. Central Expressway, Suite 200 Dallas, TX 75205 (214) 918-1804

FINAL PLAT LOTS 1-3, BLOCK A **DUWEST ADDITION** 8.62 ACRES (375,509 SQ.FT.)

BEING ALL OF A CALLED 8.62 ACRE TRACT TO DW QUAIL RUN, LLC RECORDED IN DOCUMENT NUMBER 20220000020290, O.P.R.R.C.T. SITUATED IN THE SAMUEL KING SURVEY, ABSTRACT NO. 131 CITY OF ROCKWALL, ROCKWALL COUNTY, TEXAS





#### OWNER'S CERTIFICATE & DEDICATION

**STATE OF TEXAS** COUNTY OF ROCKWALL

WHEREAS DW QUAIL RUN, LLC is the sole owner of a an 8.62 acre tract or parcel of land situated in the Samuel King Survey, Abstract Number 131 in the City of Rockwall, Rockwall County, Texas and being all of a called 8.62 acre tract of land described in the deed to DW Quail Run, LLC recorded in Document Number 20220000020290, of the Official Public Records of Rockwall County, Texas, and being more particularly described by metes and bounds as follows:

BEGINNING, at a capped 1/2" iron rod stamped "CORWIN ENG. INC." found at the Westerly Southwest corner of Lot 8, Block D of Stone Creek, Phase IV, an addition to the City of Rockwall, recorded in Cabinet H, Page 317 of the Plat Records of Rockwall County, Texas and being in the East right-of-way line of State Highway 205;

THENCE, North 75°41'15" East, with the South line of said Lot 8, a distance of 310.00 feet to a capped 1/2" iron rod stamped "CORWIN ENG. INC." found at an ell corner in the South line of said Lot 8:

THENCE, South 14°18'45" East, with the South line of said Lot 8, a distance of 256.58 feet to a capped 1/2" iron rod stamped "CORWIN ENG. INC." found at the Southerly Southwest corner of said Lot 8:

THENCE, North 88°24'39" East, with the South line of said Lot 8, passing at a distance of 96.09 feet a capped 1/2" iron rod stamped "CORWIN ENG. INC." found at the West corner of Lot 27, Block A of Stone Creek, Phase VII an addition to the City of Rockwall, recorded in Cabinet J, Page 65 of the Plat Records of Rockwall County, Texas, continuing on said Course and with the South line of said Lot 27, a total distance of 291.87 feet to a 1/2" iron rod found;

THENCE, South 00°25'24" East, with the South line of said Lot 27, a distance of 100.02 feet to a 1/2" iron rod found;

THENCE, North 88°37'10" East, with the South line of said Lot 27, a distance of 317.71 feet to a capped 1/2" iron rod stamped "EAGLE SURVEYING" set;

THENCE South 00°04'29" West, with the West line of a called 1.512 acre tract of land described in the deed to the City of Rockwall, recorded in Volume 5635, Page 211 of the Deed Records of Rockwall County, Texas, a distance of 263.13 feet to a capped 1/2" iron rod stamped "EAGLE SURVEYING" set at the Southwest corner of said 1.512 acre tract and being in the North right-of-way line of Quail Run Road;

**THENCE** with the North right-of-way line of said Quail Run Road and with a curve to the left having a radius of 892.50 feet, a delta angle of 09°34'32", a chord bearing and distance of South 76°28'13" West, 148.98 feet and an arc length of 149.16 feet to a capped 1/2" iron rod stamped "EAGLE SURVEYING" set at the Northeast corner of Lot 1R, Block B of Quail Run Retail an addition to the City of Rockwall, recorded in Cabinet E, Page 373 of the Plat Records of Rockwall County, Texas;

THENCE South 88°24'29" West, with the North line of said Lot 1R, a distance of 572.94 feet to a capped 1/2" iron rod stamped "EAGLE SURVEYING" set;

THENCE, along the East right-of-way line of said State Highway 205, being the common West line of said 266.364 acre tract, the following two (2) courses and distances:

- 1. North 54°44'31" West, a distance of 165.14 feet to a capped 1/2" iron rod stamped "EAGLE SURVEYING" set in the East right-of-way line of said State Highway 205;
- 2. North 14°18'55" West, a distance of 490.04 feet to the **POINT OF BEGINNING**, containing 8.62 acres of land more or less.

#### NOW THEREFORE KNOW ALL MEN BY THESE PRESENTS:

THAT, DW QUAIL RUN, LLC, the undersigned owner of the land shown on this plat, and designated herein as DUWEST ADDITION, a subdivision to the City of Rockwall, Texas, and whose name is subscribed hereto, hereby dedicate to the use of the public forever all streets, alleys, parks, water courses, drains, easements and public places thereon shown on the purpose and consideration therein expressed. I further certify that all other parties who have a mortgage or lien interest in the **DUWEST ADDITION**, subdivision have been notified and signed this plat. I understand and do hereby reserve the easement strips shown on this plat for the purposes stated and for the mutual use and accommodation of all utilities desiring to use or using same. I also understand the following;

- 1. No buildings shall be constructed or placed upon, over, or across the utility easements as described herein.
- 2. Any public utility shall have the right to remove and keep removed all or part of any buildings, fences, trees, shrubs, or other growths or improvements which in any way endanger or interfere with construction, maintenance or efficiency of their respective system on any of these easement strips; and any public utility shall at all times have the right of ingress or egress to, from and upon the said easement strips for purpose of construction, reconstruction, inspecting, patrolling, maintaining, and either adding to or removing all or part of their respective system without the necessity of, at any time, procuring the permission of anyone.
- 3. The City of Rockwall will not be responsible for any claims of any nature resulting from or occasioned by the establishment of grade of streets in the subdivision.
- 4. The developer and subdivision engineer shall bear total responsibility for storm drain improvements.
- 5. The developer shall be responsible for the necessary facilities to provide drainage patterns and drainage controls such that properties within the drainage area are not adversely affected by storm drainage from the development.
- 6. No house dwelling unit, or other structure shall be constructed on any lot in this addition by the owner or any other person until the developer and/or owner has complied with all requirements of the Subdivision Regulations of the City of Rockwall regarding improvements with respect to the entire block on the street or streets on which property abuts, including the actual installation of streets with the required base and paving, curb and gutter, water and sewer, drainage structures, storm structures, storm sewers, and alleys, all according to the specifications of the City of Rockwall; or

Until an escrow deposit, sufficient to pay for the cost of such improvements, as determined by the city's engineer and/or city administrator, computed on a private commercial rate basis, has been made with the city secretary, accompanied by an agreement signed by the developer and/or owner, authorizing the city to make such improvements at prevailing private commercial rates, or have the same made by a contractor and pay for the same out of the escrow deposit, should the developer and/or owner fail or refuse to install the required improvements within the time stated in such written agreement, but in no case shall the City be obligated to make such improvements itself. Such deposit may be used by the owner and/or developer as progress payments as the work progresses in making such improvements by making certified requisitions to the city secretary, supported by evidence of work done; or

Until the developer and/or owner files a corporate surety bond with the city secretary in a sum equal to the cost of such improvements for the designated area, guaranteeing the installation thereof within the time stated in the bond, which time shall be fixed by the city council of the City of Rockwall.

I further acknowledge that the dedications and/or exaction's made herein are proportional to the impact of the Subdivision upon the public services required in order that the development will comport with the present and future growth needs of the City; I, my successors and assigns hereby waive any claim, damage, or cause of action that we may have as a result of the dedication of exactions made herein.

Project 2206.067-03 Date 10/14/2022 Drafter **SURVEYING** 

BE

EAGLE SURVEYING, LLC 222 S. Elm Street, Suite: 200 Denton, TX 76201 (940) 222-3009 TX Firm #10194177

**SURVEYOR** Eagle Surveying, LLC Contact: Brad Eubanks 222 S. Elm Street. Suite: 200 Denton, TX 76201 (940) 222-3009

**ENGINEER** Claymoore Engineering, Inc. Contact: Matt Moore 301 S. Coleman, Suite 40 Prosper, TX 75078 (817) 281-0572

**OWNER** DW Quail Run, LLC Contact: Bowen Hendrix 4403 N. Central Expressway, Suite 200 Dallas, TX 75205 (214) 918-1804

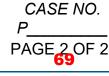
Registered Professional Land Surveyor #6402

OWNERS: <b>DW QUAIL RUN</b> , <b>LLC</b>		
BY:		
Signature	Date	
BY:		
Printed Name & Title		
STATE OF TEXAS § COUNTY OF §		
BEFORE ME, the undersigned authority, on this da me to be the person whose name is subscribed to therein expressed and in the capacity therein stated	y personally appeared,, the foregoing instrument, and acknowledged to me that sh.	of <b>DW QUAIL RUN, LLC</b> known to ne executed the same for the purposes and considerations
GIVEN UNDER MY HAND AND SEAL OF THE OF	FICE this, 2023	2.
Notary Public in and for the State of Texas		
	CERTIFICATE OF SURVEYOR	
NOW THEREFORE KNOW ALL MEN BY THESE F	PRESENTS:	
properly placed under my personal supervision.  PRELIMINARY  this document shall not be recorded for any purpose and shall	I prepared this plat from an actual and accurate survey of the	e land, and that the corner monuments shown thereon were
not be used or viewed or relied upon as a final survey document  Matthew Raabe	Date	_

CERTIFICATE OF APPROVAL						
Chairman Planning & Zoning Commission  APPROVED:		 Date				
I hereby certify that the above and foregoing plat of <b>DUWEST ADDITION</b> , an addition to the City of Rockwall, Texas, was approved by the City Council of the City of Rockwall on the day of, 2022.  This approval shall be invalid unless the approved plat for such addition is recorded in the						
office of the County Clerk of Rockwall, the said date of final approval.						
WITNESS OUR HANDS, this	_ day of	, 2022.				
Mayor, City of Rockwall		City Secretary, City of Rockwall				
City Engineer						

FINAL PLAT LOTS 1-3, BLOCK A **DUWEST ADDITION** 8.62 ACRES (375,509 SQ.FT.)

BEING ALL OF A CALLED 8.62 ACRE TRACT TO DW QUAIL RUN, LLC RECORDED IN DOCUMENT NUMBER 20220000020290, O.P.R.R.C.T. SITUATED IN THE SAMUEL KING SURVEY, ABSTRACT NO. 131 CITY OF ROCKWALL, ROCKWALL COUNTY, TEXAS





#### **MEMORANDUM**

TO: Mary Smith, City Manager

CC: Honorable Mayor and City Council

FROM: Lea Ann Ewing, Purchasing Agent

DATE: November 7, 2022

SUBJECT: EMERGENCY CULVERT REPAIR AT THE PARK AT EMERALD BAY

#### Attachments

#### Summary/Background Information

This project is for the replacement of two 24" corrugated plastic culverts with two 36" RCP culverts with headwalls, including trail replacement. This project is the result of two back to back 4" rain events that overloaded the system with water and debris resulting in the rupture of the culverts causing soil collapse and the trail system to be compromised. The total cost of this project is \$27,500 to be funded out of the General Fund Reserves. This is an emergency repair required due to pipe and walking trail failure creating a severe hazard within the park.

The low quote is provided by B&B Concrete Sawing, Inc. for \$27,500, and Chief Landscaping bid \$38,500.

#### **Action Needed**

For Council consideration is this drainage culvert replacement project award to B&B Concrete Sawing for \$27,500 using General Fund Reserves and authorize the City Manager to execute a contract for this project.



DATE:

# CITY OF ROCKWALL, TEXAS MEMORANDUM

TO: Mary Smith, City Manager

Joey Boyd, Assistant City Manager Lea Ann Ewing, Purchasing Agent

FROM: Travis E. Sales, Director Parks, Recreation and Animal Services

November 7, 2022

SUBJECT: 219 Cornelius Road Closed Landfill Application

This project is for the Texas Commission on Environmental Quality application, engineering and TCEQ report of a 1950's closed landfill located at 219 Cornelius Road. This location is being considered for a new 4 acre park site in the future as part of a subdivision development. This is an approved 2022-2023 budget request.

Parkhill is providing professional services for the entire project at a cost of \$37,000.00 which includes \$750.00 of reimbursable expenses.

For Council consideration is this TCEQ closed landfill project for professional services awarded to the above listed vendor for the respective dollar amounts and authorize the City Manager to execute purchase orders and/or contracts for this project.

Please see next page





Travis E. Sales Director of Parks Recreation and Animal Services City of Rockwall 108 E. Washington Street Rockwall, Texas, 75087

RE:

Proposal for Professional Services

City of Rockwall

Development Over Closed Landfill

Texas Commission on Environmental Quality §330 Subchapter T Authorization

219 Cornelius Road, Rockwall, Texas

Dear Mr. Sales:

Parkhill is pleased to have the opportunity to provide this proposal for Engineering services to the City of Rockwall for the referenced Project.

### **Project Understanding**

The City of Rockwall intends to develop a park on city-owned property located at 219 Cornelius Road, Rockwall, Texas. The property was used as a municipal solid waste landfill, having been closed in approximately 1968. The site is approximately 4 acres in size.

The park features are expected to include sidewalks/walking paths, a playground, and a picnic pavilion. No enclosed structures are proposed. Irrigation is not currently proposed.

Texas Commission on Environmental Quality (TCEQ) rules prohibit the planting of trees within a known waste area. Small trees and shrubs with shallow root systems are allowed, although the TCEQ may require additional soil cover be placed before planting, or an area of waste be removed, and clean low permeability fill material placed to allow for planting. Any future irrigation lines over waste must be double contained.

In accordance with the TCEQ rules 30TAC Chapter 330 Subchapter T (§330.953), development of a tract of land greater than 1 acre in size must include a soil test prior to or during development and construction. The soil test is required to be conducted by a licensed professional engineer.

Two alternatives soil tests are available to the City Test II is the recommended alternative due to risk mitigation and potential construction delay considerations:

<u>Test I</u> (Not Recommended) – The licensed engineer shall observe all subsurface disturbances, undertaken for whatever reason, during development through the completion of the foundation. A subsurface investigation prior to construction is not required by Test I. NOTE: If waste is encountered during the project using Test I, all work must be suspended until the process described in the Test II are completed.

Y:\2022\_PROPOSALS\Rockwall\Rockwall\_DvlpClsdLF\_Proposal.docx

Test II - A subsurface investigation undertaken for the purpose of finding a closed municipal solid waste landfill unit. The investigation must incorporate a sufficient number of borings or excavations, the number of which shall be determined on a site-specific basis by the licensed professional engineer. Each boring or excavation shall be to a minimum depth of ten feet.



Figure 1 - Project Location

### SCOPE OF SERVICES

### TCEQ §330 Subchapter T Authorization

The ENGINEER will prepare the first of two (2) required Authorizations to disturb landfill cover, through consultation with City staff.

- Authorization to disturb final cover over closed municipal solid waste landfill for subsurface investigation in accordance with §330.960.
- Core data form.
- Correspondence cover sheet.
- Existing conditions summary.
- Proposed project description.
- Description of construction/investigation process including schedule and safety issues during construction.
- Procedures for management of methane, water, and excavated waste during construction.
- General location map.

The ENGINEER will provide a draft Authorization to the City for review in pdf format. The ENGINEER will meet with City staff to discuss comments, make revisions to the Authorization, prepare a final sealed submittal, and submit the Authorization to the TCEQ on behalf of the City.

Should the TCEQ review generate comments requiring revision, the ENGINEER will discuss the request with TCEQ staff, make recommendations to the City to address comments if supported by the rules, then prepare and submit a revised Authorization.

ENGIEER will conduct a subsurface exploration of the proposed site to identify (1) presence/absence or approximate limits of waste within the project area, (2) thickness of cover soil over any waste encountered. ENGINEER intends to subcontract geotechnical drilling.

- Visit the site with City staff and the geotechnical driller to establish the location of the proposed borings.
- Complete seven (7) borings to a depth of 10 feet below ground surface.

Test II - A subsurface investigation undertaken for the purpose of finding a closed municipal solid waste landfill unit. The investigation must incorporate a sufficient number of borings or excavations, the number of which shall be determined on a site-specific basis by the licensed professional engineer. Each boring or excavation shall be to a minimum depth of ten feet.

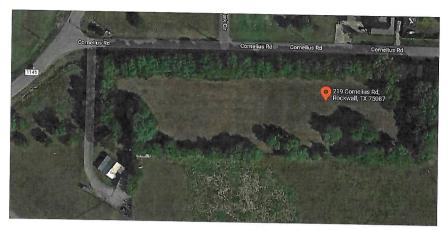


Figure 1 - Project Location

### **SCOPE OF SERVICES**

### TCEQ §330 Subchapter T Authorization

The ENGINEER will prepare the first of two (2) required Authorizations to disturb landfill cover, through consultation with City staff.

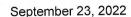
- Authorization to disturb final cover over closed municipal solid waste landfill for subsurface investigation in accordance with §330.960.
- Core data form.
- Correspondence cover sheet.
- Existing conditions summary.
- Proposed project description.
- Description of construction/investigation process including schedule and safety issues during construction.
- Procedures for management of methane, water, and excavated waste during construction.
- General location map.

The ENGINEER will provide a draft Authorization to the City for review in pdf format. The ENGINEER will meet with City staff to discuss comments, make revisions to the Authorization, prepare a final sealed submittal, and submit the Authorization to the TCEQ on behalf of the City.

Should the TCEQ review generate comments requiring revision, the ENGINEER will discuss the request with TCEQ staff, make recommendations to the City to address comments if supported by the rules, then prepare and submit a revised Authorization.

ENGIEER will conduct a subsurface exploration of the proposed site to identify (1) presence/absence or approximate limits of waste within the project area, (2) thickness of cover soil over any waste encountered. ENGINEER intends to subcontract geotechnical drilling.

- Visit the site with City staff and the geotechnical driller to establish the location of the proposed borings.
- Complete seven (7) borings to a depth of 10 feet below ground surface.





Travis E. Sales
Director of Parks Recreation and Animal Services
City of Rockwall
108 E. Washington Street
Rockwall, Texas, 75087

RE:

Proposal for Professional Services

City of Rockwall

Development Over Closed Landfill

Texas Commission on Environmental Quality §330 Subchapter T Authorization

219 Cornelius Road, Rockwall, Texas

Dear Mr. Sales:

Parkhill is pleased to have the opportunity to provide this proposal for Engineering services to the City of Rockwall for the referenced Project.

### **Project Understanding**

The City of Rockwall intends to develop a park on city-owned property located at 219 Cornelius Road, Rockwall, Texas. The property was used as a municipal solid waste landfill, having been closed in approximately 1968. The site is approximately 4 acres in size.

The park features are expected to include sidewalks/walking paths, a playground, and a picnic pavilion. No enclosed structures are proposed. Irrigation is not currently proposed.

Texas Commission on Environmental Quality (TCEQ) rules prohibit the planting of trees within a known waste area. Small trees and shrubs with shallow root systems are allowed, although the TCEQ may require additional soil cover be placed before planting, or an area of waste be removed, and clean low permeability fill material placed to allow for planting. Any future irrigation lines over waste must be double contained.

In accordance with the TCEQ rules 30TAC Chapter 330 Subchapter T (§330.953), development of a tract of land greater than 1 acre in size must include a soil test prior to or during development and construction. The soil test is required to be conducted by a licensed professional engineer.

Two alternatives soil tests are available to the City Test II is the recommended alternative due to risk mitigation and potential construction delay considerations:

<u>Test I</u> (Not Recommended) – The licensed engineer shall observe all subsurface disturbances, undertaken for whatever reason, during development through the completion of the foundation. A subsurface investigation prior to construction is not required by Test I. **NOTE:** If waste is encountered during the project using Test I, all work must be suspended until the process described in the Test II are completed.

Y:\2022\_PROPOSALS\Rockwall\Rockwall\_DvlpClsdLF\_Proposal.docx

- Log the cover soil thickness.
- Log the presence of any waste encountered.
- Backfill the borings with clay material in accordance with TCEQ rules.
- Collect and dispose of any waste material encountered at a facility approved to accept the
  waste. It is assumed that no hazardous waste will be encountered. If hazardous waste is
  encountered, disposal and handling will require additional fee to be negotiated at a later date.

ENGINEER will prepare and submit a Completion Report for the geotechnical investigation sealed by a professional engineer as required by the TCEQ.

The ENGINEER will prepare the second of two (2) required Authorizations to disturb landfill cover, through consultation with City staff:

- Authorization to disturb final cover over closed municipal solid waste landfill for non-enclosed structure in accordance with §330.960. (For park development)
- Core data form.
- Correspondence cover sheet.
- Existing conditions summary.
- Proposed project description.
- Description of construction/investigation process including schedule and safety issues during construction.
- Procedures for management of methane, water, and excavated waste during construction, in the event waste is encountered.
- General location map.
- Park site layout plan, project design plans and construction details (using data from city)

The ENGINEER will provide a draft Authorization to the City for review in pdf format. The ENGINEER will meet with City staff to discuss comments, make revisions to the Authorization, prepare a final sealed submittal, and submit the Authorization to the TCEQ on behalf of the City.

Should the TCEQ review generate comments requiring revision, the ENGINEER will discuss the request with TCEQ staff, make recommendations to the City to address comments if supported by the rules, then prepare and submit a revised Authorization.

ENGINEER will prepare and submit a Completion Report for the park construction sealed by a professional engineer as required by the TCEQ.

Services specifically excluded from our Scope of Services include, but are not limited to, the following:

- Surveys and Geotechnical Reports aside from the specifically listed subsurface investigation
- Asbestos and Hazardous Materials Studies, Handling or Disposal
- Third-Party Independent Construction Inspection Services
- Construction Material Testing
- Texas Department of Health Demolition Notification
- Construction Observation Services
- Preparation of Construction Documents

### **DELIVERABLES**

Draft TCEQ Authorization 1
Final TCEQ Authorization 1
Subsurface Investigation Report
Completion Report 1
Draft TCEQ Authorization 2
Final TCEQ Authorization 2
Completion Report 2

### **SCHEDULE**

A tentative schedule for submitting our work is as follows:

Draft TCEQ Authorization 1 Submittal 30 days from Notice to Proceed (NTP)

Final TCEQ Authorization 1 Submittal 45 days from NTP Subsurface Investigation Report 90 days from NTP Completion Report 1 90 days from NTP Draft TCEQ Authorization 2 105 days from NTP Final TCEQ Authorization 2 120 days from NTP

Completion Report 2 At completion of park construction

### COMPENSATION

Our fee for the Scope of Services described above will be based on a lump sum amount of \$36,625.00 inclusive of labor and expenses, and will be billed on a percentage complete method for each task.

Authorization 1 Preparation		\$ 15,800.00
Subsurface Investigation	Sub-contract	\$ 10,925.00
Completion Report 1		\$ 2,150.00
Authorization 2 Preparation		\$ 6,200.00
Completion Report 2		\$ 1,050.00
Total		\$ 36,125.00

Subconsultant fees will be billed at invoice cost plus a 15% markup for handling costs

Reimbursable expenses will be billed at invoice cost plus a 15% markup for handling costs and include, but are not limited to, travel, postage/shipping, and reproductions/copies. We estimate these expenses to be approximately \$500.00.

If this proposal meets your expectations, you may indicate your acceptance by returning one signed copy to our office. Upon receipt, per your direction, we will either prepare our Agreement for your execution or we will wait to receive your Agreement/Work Authorization/Purchase Order. We will not proceed with the Scope of Services prior to receiving a Notice to Proceed in writing.

We appreciate the opportunity to provide professional services to you and look forward to the successful completion of your project. If you have any questions, please do not hesitate to call us.

Sincerely,

PARKHILL	CITY OF ROCKWALL	
By FLE Pugley, P.E. Frank E. Pugsley, PE	Accepted By:	
Frank E. Pugsley, PE Principal   Environmental Director	Title:	
	Date:	

FEP/pg Enclosures

### **SCHEDULE**

A tentative schedule for submitting our work is as follows:

Draft TCEQ Authorization 1 Submittal 30 days from Notice to Proceed (NTP)

Final TCEQ Authorization 1 Submittal
Subsurface Investigation Report
Completion Report 1 90 days from NTP
Draft TCEQ Authorization 2 105 days from NTP
Final TCEQ Authorization 2 120 days from NTP

Completion Report 2 At completion of park construction

### **COMPENSATION**

Our fee for the Scope of Services described above will be based on a lump sum amount of \$36,625.00 inclusive of labor and expenses, and will be billed on a percentage complete method for each task.

Authorization 1 Preparation		¢	15,800.00
	<u> </u>	Ф	15,600.00
Subsurface Investigation	Sub-contract	\$	10,925.00
Completion Report 1		\$	2,150.00
Authorization 2 Preparation		\$	6,200.00
Completion Report 2		\$	1,050.00
Total		\$	36,125.00

Subconsultant fees will be billed at invoice cost plus a 15% markup for handling costs

Reimbursable expenses will be billed at invoice cost plus a 15% markup for handling costs and include, but are not limited to, travel, postage/shipping, and reproductions/copies. We estimate these expenses to be approximately \$500.00.

If this proposal meets your expectations, you may indicate your acceptance by returning one signed copy to our office. Upon receipt, per your direction, we will either prepare our Agreement for your execution or we will wait to receive your Agreement/Work Authorization/Purchase Order. We will not proceed with the Scope of Services prior to receiving a Notice to Proceed in writing.

We appreciate the opportunity to provide professional services to you and look forward to the successful completion of your project. If you have any questions, please do not hesitate to call us.

Sincerely,

PARKHILL	CITY OF ROCKWALL
Frank E. Pugsley, P.E. Principal   Environmental Director	Accepted By: Title: Date:

FEP/pg Enclosures

- Log the cover soil thickness.
- Log the presence of any waste encountered.
- Backfill the borings with clay material in accordance with TCEQ rules.
- Collect and dispose of any waste material encountered at a facility approved to accept the
  waste. It is assumed that no hazardous waste will be encountered. If hazardous waste is
  encountered, disposal and handling will require additional fee to be negotiated at a later date.

ENGINEER will prepare and submit a Completion Report for the geotechnical investigation sealed by a professional engineer as required by the TCEQ.

The ENGINEER will prepare the second of two (2) required Authorizations to disturb landfill cover, through consultation with City staff:

- Authorization to disturb final cover over closed municipal solid waste landfill for non-enclosed structure in accordance with §330.960. (For park development)
- Core data form.
- Correspondence cover sheet.
- Existing conditions summary.
- Proposed project description.
- Description of construction/investigation process including schedule and safety issues during construction.
- Procedures for management of methane, water, and excavated waste during construction, in the event waste is encountered.
- General location map.
- Park site layout plan, project design plans and construction details (using data from city)

The ENGINEER will provide a draft Authorization to the City for review in pdf format. The ENGINEER will meet with City staff to discuss comments, make revisions to the Authorization, prepare a final sealed submittal, and submit the Authorization to the TCEQ on behalf of the City.

Should the TCEQ review generate comments requiring revision, the ENGINEER will discuss the request with TCEQ staff, make recommendations to the City to address comments if supported by the rules, then prepare and submit a revised Authorization.

ENGINEER will prepare and submit a Completion Report for the park construction sealed by a professional engineer as required by the TCEQ.

Services specifically excluded from our Scope of Services include, but are not limited to, the following:

- Surveys and Geotechnical Reports aside from the specifically listed subsurface investigation
- Asbestos and Hazardous Materials Studies, Handling or Disposal
- Third-Party Independent Construction Inspection Services
- Construction Material Testing
- Texas Department of Health Demolition Notification
- Construction Observation Services
- Preparation of Construction Documents

### **DELIVERABLES**

Draft TCEQ Authorization 1
Final TCEQ Authorization 1
Subsurface Investigation Report
Completion Report 1
Draft TCEQ Authorization 2
Final TCEQ Authorization 2
Completion Report 2

TCEQ NON ENCLOSED STRUCTURE LANDFILL APPLICATION



Facility Name:
Applicant Name:
SubT Authorization #:
Initial Submittal Date:
Revision Date:



# Texas Commission on Environmental Quality Authorization to Disturb Final Cover Over Closed Municipal Solid Waste Landfill for Non-Enclosed Structure

If you are proposing a new enclosed structure or have an existing enclosed structure, please use Form TCEQ-20785, Application for Development Permit for Proposed Enclosed Structure Over Closed Municipal Solid Waste Landfill, or Form TCEQ-20786, Registration for Existing Enclosed Structure Over Closed Municipal Solid Waste Landfill.

1.	Application Type		
	New Authorization	Revisions of Existing Authorization	
	Soil Boring Tests Authorization  If existing authorization, Authorization Number:		
-			
2.	Reason for Submittal		
	Initial Submittal	☐ Notice of Deficiency (NOD) Response	
3.	Enrollment in Other TCEQ	Programs	
	Indicate if the site is enrolled in the Voluntary Cleanup Program or other Remediation    Yes   No		
	If Yes, indicate the program:		
4.	Project description		
	Provide a brief description of the proposed project for which the authorization to disturb the final cover of the closed landfill is being requested.		
	SEE NARRATIVE		

# Vertes Opening and Standard Commence of the Standard Standard Company of the Standard Standar

i de la composition de de la composition della composition della composition della composition della composition della composition della c

nodes and the state of the service o

Substitute on allege to

generally of the contract of the grant of the contract of the

The state of the state of the second of the Vermina Community and the second of the se

movede a brier mentalare et elle propon et tont ell lag par e l'un gabetagne. L'acque

2 12 12 12 14 1 33 1

1959 Anns - Journal Abbard & District (Another Bred Clare) Municipal Schin who te (1819) Schina Nan Bard en or Scholate (Another 1991)

Initial Submittal Date: Revision Date:

5.	MSW Landfill Determination
	If the landfill was discovered during construction, the construction activities shall be ceased pending authorization approval. Persons listed in 30 TAC 330.953(d) shall be notified within 30 days from landfill discovery, and the property shall be recorded in the real property records of the county where the property is located in accordance with 30 TAC §330.962(a).
	Provide evidence that the engineer who determined the existence of the closed MSW landfill has notified the following persons of that determination in accordance with 30 TAC §330.953(d).
	(1) $\square$ Each owner and lessee
	(2) Executive Director
	(3) Local Government Officials NA LINOFFILIAL LANDFILL
	(4) ☐ Regional Council of Governments

6.	Landfill's Permitting Status		
	What is the permitting status o	f the landfill?	
	☐ Active MSW Permit	☐ Landfill in Post-Closure Care	TON THE
	☐ Revoked MSW Permit	Un-permitted Landfill	PERMITTED (106URE
If the landfill is in post-closure care and/or subject to an active MSW Permit, this application for final cover disturbance for non-enclosed structures over a closed MSW landfill shall be accompanied by a Permit Modification application prepared in accorda with 30 TAC §305.70.			s over a closed MSW
1	of the MSW Permit shall be sub	e post-closure care period, but the an active MSW Permit), a Volunta mitted in accordance with 30 TAC final cover disturbance for non-el cuctions).	Revocation request

## Facility Name: OLD LANDFILL SubT Authorization No. (if available): Regulated Entity Reference No. (if issued)\*: RN Physical or Street Address (if available): Zip Cornell State: TX Zip Code: 7508

Zip Code: 75087 (Area code) Telephone Number: 972 772 6467

7. General Project Information

\*If this number has not been issued for the facility, complete a TCEQ Core Data Form (TCEQ-10400) and submit it with this application.

	2
	٣
	NO 77
	>
	2
	ABSTRAT
	4
	7
2	SUPVE
	片
	7
	MOTON AUTON
	5
	3
	<u>.</u>
	三
	OF PER LIKE TACTOR ALL
	戸
	H
٠.	
	0
C	5
F	7
4	7
E	7
4	132 3

8.	Contact Information
	Applicant (Lessee/Project Owner) Name:  Customer Reference No. (if issued)*: CN Mailing Address: 365 5.40UAD, KOCKUAL, TX, 75087  City: MIAL County: MIAL State: TX Zip Code: 75087  (Area Code) Telephone Number: 972 772 6467  Email Address: JGALES C ROCKUAL CON *If the Applicant does not have this number, complete a TCEQ Core Data Form (TCEQ-10400) and submit it with this application. List the Applicant as the Customer.  Property Owner Name*:  Mailing Address: 385 6.40UAD  City: MYLLAL County: ROCKUAL State: TX Zip Code: 75087  (Area Code) Telephone Number: 972 772 6467  Email Address: TSALES C ROCKUAL CON *If the Property Owner is the same as Applicant type "Same as "Applicant".  Consultant Name (if applicable):  Texas Board of Professional Engineers Firm Registration Number:  Mailing Address:  City: County: State: Zip Code: (Area Code) Telephone Number:  Email Address:  Email Address:
9.	Confidential Documents
	Does the application contain confidential documents?  Yes X No  If "Yes", cross-reference the confidential documents throughout the application and submit as a separate attachment in a binder clearly marked "CONFIDENTIAL."
10.	Deed Recordation
	Verify that the property owner filed a written notice for record in the real property records in the county where the land is located in accordance with 30 TAC §330.962 stating: (a) the former use of the land; (b) the legal description of the tract of land that contains the closed MSW landfill; (c) notice that restrictions on the development or lease of the land exist in the Texas Health and Safety Code and in MSW rules; and (d) the name of the owner.
11.	Notice of Lease Restrictions on the Property
] [ ]	Yes No  f "Yes", verify that the property owner provided written notice to all prospective lessees of the property in accordance with 30 TAC §330.964 concerning:  (a) what is required to bring the property into compliance with 30 TAC Chapter 330, Subchapter T?  (b) the prohibitions or requirements for future disturbance of the final cover?
	$\square$ A certified copy of the notice is included in the application.

Property Commence of the Comme

TOTAL TENEDOS CIALDOS TENEDOS  TENEDOS 
TOTAL STATE OF THE 
regard to a

grande verken grande ander gemeine geneemde gewene gewene en de tradition fant dê deel fan de fûlde fan de fûn Fran Samer Borger Stêre Dêre Dê gewene gemeine de gemeine de gemeine de fan fan de gemeine de fan fûn de fan d Angeleg an de gemeine de gemeine gemeine gemeine de gemeine de booksteer de de fan fan de fan de fan de fan de

anger of the second of the sec

THE PROPERTY OF THE PROPERTY O

por Moranda mas en material en montre de la composición del composición de la compos

Caralle Condition of the Condition of th

## Professional Engineer's Certification of No Potential Threat to Public Health or the Environment.

The applicant's engineer for this project shall complete one of the following certifications:
"I,, P.E. #, certify that the proposed disturbance of the final cover is necessary to reduce a potential threat to public health or the environment. Further, I certify that the proposed disturbance of the final cover will not damage the integrity or function of any component of the Closed Municipal Solid Waste Landfill Unit, including, but not limited to, the final cover, containment systems, monitoring system, or liners. This certification includes all documentation of all studies and data on which I relied in making these determinations."
Engineer's Seal, Signature, Date, and Firm Name and Registration Number:
Or:
"I,, P.E. #, certify that the proposed disturbance of the final cover will not increase or create a potential threat to public health or the environment. Further, I certify that the proposed disturbance of the final cover will not damage the integrity or function of any component of the Closed Municipal Solid Waste Landfill Unit, including, but not limited to, the final cover, containment systems, monitoring system, or liners. This certification includes all documentation of all studies and data on which I relied in making these determinations."
Engineer's Seal, Signature, Date, and Firm Name and Registration Number:

Protensional Engineer's Certification of No Patential Incessor we public. Health or the Environment.

The **applicant of endineer of the autility of the application of the applications** of the applications.

The cover is necessary in the control of the control of the control of the control of the covers.

If a cover is necessary in a function of a control of the food covers will not go up any other than the covers of 
gen, jarout for som " not" a ramina de Transport of the job job in a grand activi

ter to recognish representation of the Control of t

terestable and the settlem of the first contents white systems increte in a creek, particular the contents. The content caucon is decided as settlement of the contents and contents are contents and contents are contents.

office of the second second of the gradient of the second 
particular contra como como como esperante de Moracotto recolo como como como constituido e de Calleta de Calleta Calleta natural caración

Facility Name: Non-enclosed Structures Authorization #:	Initial Submittal Date Revision Date
Signature Page	
I,	
certify under penalty of law that this document and all attachments we my direction or supervision in accordance with a system designed to a personnel properly gather and evaluate the information submitted. But the person or persons who manage the system, or those persons directly gathering the information, the information submitted is, to the best of belief, true, accurate, and complete. I am aware there are significant submitting false information, including the possibility of fine and impriviolations.	assure that qualified ased on my inquiry of ctly responsible for my knowledge and
Signature:	Date:
SUBSCRIBED AND SWORN to before me by the said	
On this day of,	
My commission expires on the day of,	
Notary Public in and for	
(Note: Application Must Bear Signature & Seal of Notary Public)	
TO BE COMPLETED BY THE PROPERTY OWNER IF THE PROPERTY OWN	
I,, the owner of the property identified as( address), hereby authorize (Insert Project Owner Name) to description of project such as "install soil borings and test pits"), and to necessary authorizations in order to conduct this project. I understand owner, I am responsible for maintaining the integrity of the final cover landfill.	(Insert brief o apply for any
Printed or Typed Name of Property Owner	
 Signature 	
SUBSCRIBED AND SWORN to before me by the said	
On this day of,	<del></del>
My commission expires on the day of,	
Notary Public in and for	
(Note: Application Must Bear Signature & Seal of Notary Public)	

TCEQ-20787, Authorization to Disturb Final Cover Over Closed Municipal Solid Waste Landfill for Non-Enclosed Structure (Rev. 06-19-19)

Form- Page 5 of 7

ed Ply Manie. To endowed in the authority at the court with the court of the court

### ব্যৱস্থা ৮০ চনে বর্ডাই

ได้เกียร์ (ราคาครักสอบครักรักที่ มีชากาศตรีกับได้เกียร์) เ

The property of the content of the c

. Later and the second of the

CRECORDER OF BUTHER RESPECTORS OF SEPTEMBER OF SEPTEMBER OF STUDIES

Chall Chief and the control of the c

Prodet at Type Harve or Property Symen

gat decryter.

The state of the s

and the species of the second 
s tripe in a triple of gradient gradien

graining would be love of the love of the later of the la

# NARRATIVE

.

To: Municipal Solid Waste Permits Section MC214

**Waster Permit Division** 

Texas Commission on Environmental Quality

P.O. Box 13087

Austin, Texas, 78711-3087

From: City of Rockwall

385 South Goliad Rockwall, Teas, 75087

This location has been referred to by word of mouth by long term residents of Rockwall as the Old Rockwall Landfill. Through interviews and research it appears the landfill (unpermitted) was started in the early 1950's on private property that became the area to dump household waste. On June 25, 1958 the City of Rockwall purchased the 4 acres and continued to operate the landfill, as a location to dump household waste until it appears to have been closed by permit in 1968.

The existing conditions of the 4 acre lot is raw land that is mowed once per month with native / volunteer trees.

The proposed project is the selective removal of dead, diseased or crowded tree. The installation of an irrigation system, shade trees, 8' concrete hike and bike trail, park bench, picnic table with covered bench and a playground.

The construction process will be the minor grading and leveling with a cut and fill process to level the site. There will be trenching to a depth of 16" for irrigation system. There will be drilling and digging to a depth of approximately 48" and 48" wide for playground and trees.

Procedures for Management of Methane, Water and Excavated Waste during construction will be determined by the requirements of the TCEQ and adhered to during the process

```
Absorbed State Charles to Secure 12 (2007) and the second of the second secure 12 (2007) and the second sec
```

The Problem and Service of the Parameter Service of the Company of the Problem Brooks, and the Company of the Company of the Parameter Service of the Company of the Compan

and and the state of the state

and the second of the companies of the second of the secon

e e e sabella em pomo e la mere e gradició de la gradició de la gradició de entario panto. En acado, hase El esta de ell de todichado, el antiga hi el elle en quation y organismo la gradició de esta o gradició passigua De elle el esta comadeba (18) dete l'ha esta el la gradició de esta cada.

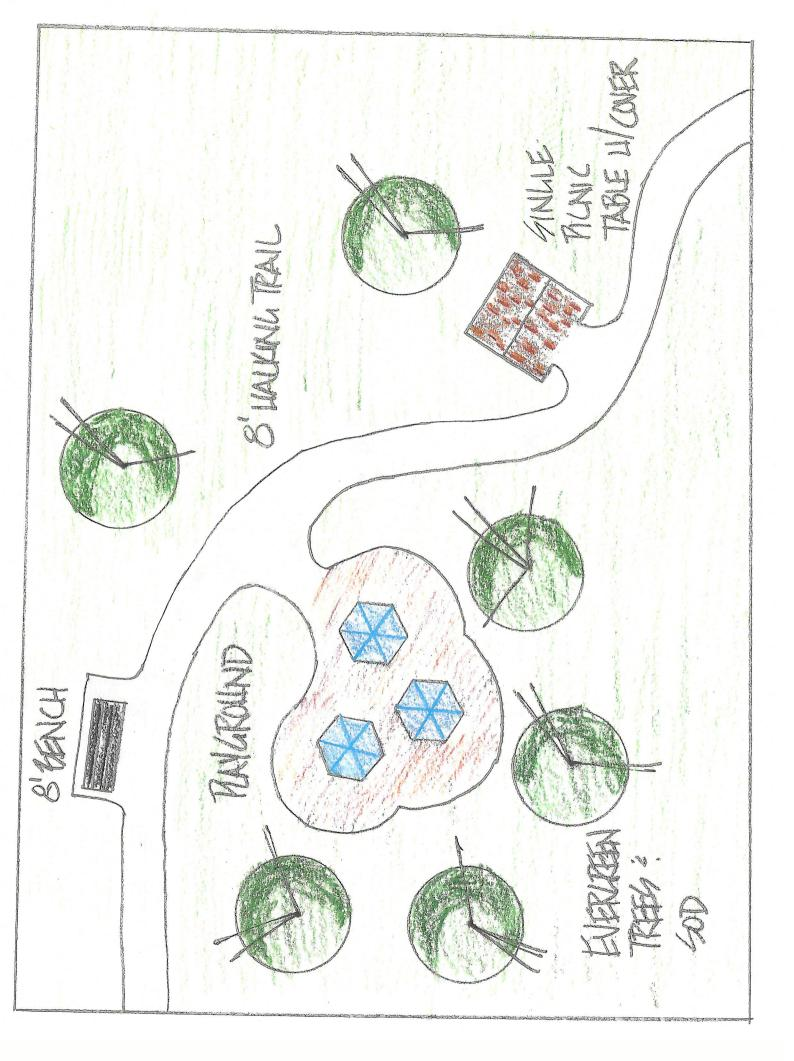
el de la collègique en célégitaren escret de la comença de la comença de la collègique de la collègique de la c La collègique de la collèg

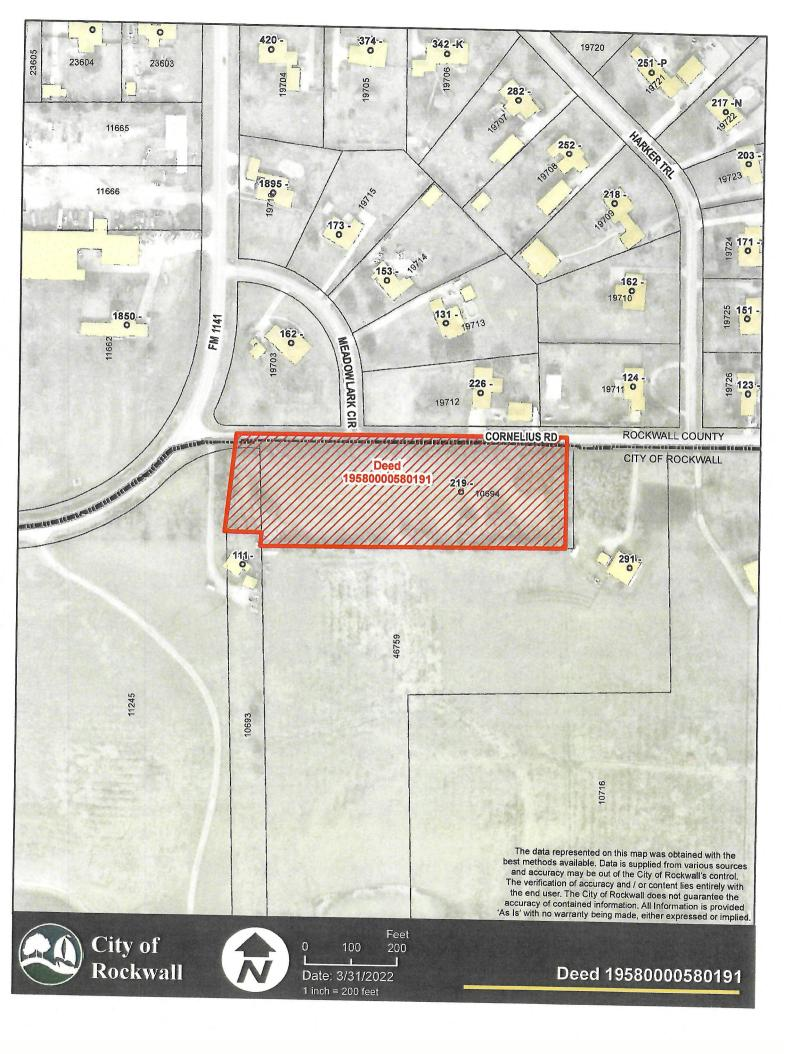
# MAPS & PLANS





PLANS





# Copies of Legal Documents

:102-WARRANTY DEED-With Single, Joint and Wife's Separate Acknowledgments THE STATE OF TEXAS, | KNOW ALL MEN BY THESE PRESENTS: COUNTY OF Rockwall That we, H. S. Bowles and wife, Constance Ludia Bowles Texas , for and in consideration of Rockwall State of of the County of the sum of . ONE THOUSAND AND NO/100 (\$1,000.00)----in hand paid by . Gity of Rockwall, a Municipal Corporation of the State of Texas have Granted, Sold and Conveyed, and by these presents do Grant, Sell and Convey unto the said City of Rockwall, Texas of the County of Rockwall , State of Texas , all that certain lot, tract or parcel of land situated in Rockwall County, Texas and being a part of the Wm. Dalton Survey and a part of that certain tract as was conveyed to H. S. Bowles by T. G. Sands, by deed of record in Vol hh, page 261, Deed Records, Rockwall County Texas: Beginning at a point in a Country road, being the Northeast corner of tract Texas: Beginning at a point in a Country road, being the Northeast corner of tract No. 3 the same being a 40 acre tract of land as described in the above named deed and also being the Northwest corner of the Lewis Petrie tract of land; Thence South 240.5 feet with fence line to a point in fence line; Thence North 89 deg 15 min West 660 feet to a point in the West boundary line of the above tract and the East line of the M C Greene tract; Thence North 3 deg West 29.5 feet with fence line to a post for a corner, being the Northeast corner of the M C Green tract of land; Thence North 89 deg 45 min West 79 feet with fence line to a post in fence line for a corner; Thence North 6 deg East 213 feet with fence line to a point in the middle of a county road, this line being agreed upon by H. S. Bowles and S. C. Taber as the West boundary line of the above tract; Thence South 89 deg East 722.5 feet along center of county road to the place of beginning, containing 4.00 (four) acres of land as surveyed by R. E. L. Halford, County Surveyor on June 21, 1958. TO HAVE AND TO HOLD the above described premises, together with all and singular, the rights and appurtenances thereto in anywise belonging unto the said City of Rockwall, Texas, a municipal corporation, their heirs and assigns forever; and do hereby hind. ourselves, our heirs, executors and administrators, to Warrant and Forever Defend all and singular the said premises City of Rockwall, Texas, a municipal corporation, their heirs and assigns, against every person whomsoever lawfully claiming, or to claim the same or any part thereof. Witness our hand s Rockwall, Texas at this 25th day of Witnesses at Request of Grantor: THE STATE OF TEXAS . BEFORE ME, the undersigned, a ...... Rockwall COTINTY OF... in and for said County. Texas, on this day personally appeared H. S. Bowles Constance Ludia Bowles his wife, both known to me to be the persons whose names are subscribed to the foregoing instrument, and acknowledged to me that they each executed the same for the purposes and consideration therein expressed, and the said....

Constance Ludia Bowles wife of the said H. S. Bowles examined by me privily and apart from her husband, and having the same fully explained to her, she, the said... Constance Ludia Bowles \_\_ acknowledged such instrument to be her act and deed, and she declared that he had willingly signed the same for the purposes and consideration therein expressed, and that she did not wish to This 25th day of June
Notary Public in and for Rockwall County, Texas. GIVIN ONDER MY HAND AND SEAL OF OFFICE, This. 80 T (L.S.)

WIFE'S SEPARATE ACKNOWLEDGMENT

A.D. 1952. AT C. P. O. A. M. DUNEY WHIRE BOOKWALL COUNTY, TEXAS. FILED FOR RECORD S DAY OF DERIGOD WINNER, GLIERK RECORDED & DAY OF

# Instructions Authorization to Disturb Final Cover Over a Closed MSW Landfill for Non-enclosed Structures

## Form Availability

This form, as well as other Municipal Solid Waste (MSW) documents and rules are available on the TCEQ Internet site at <a href="http://www.tceq.texas.gov/search">http://www.tceq.texas.gov/search</a> forms.html. The number for this form is 20787. For further instructions regarding completion of this form please send an email to <a href="mailto:mswper@tceq.state.tx.us">mswper@tceq.state.tx.us</a> or call 512-239-2335.

## **Application Submittal**

The complete application should be typewritten or printed neatly in black ink. Any revised title pages, table of contents, and any individual engineering drawings and plans shall be signed and sealed in accordance with 30 TAC  $\S 330.57(g)(2)$  and  $\S 330.57(h)(4)(D)$ .

For a new authorization request, submit an original application plus three (3) copies as follows:

The original application and two copies should be submitted to:

Municipal Solid Waste Permits Section, MC124 Waste Permits Division Texas Commission on Environmental Quality P. O. Box 13087 Austin, Texas 78711-3087

The third copy should be sent directly to the appropriate TCEQ Regional Office;

For all notice of deficiency (NOD) responses, submit the revised original application plus three (3) copies which include;

- Page 1 of the form to indicate that the submittal is for "Notice of Deficiency Response;"
- 2. All revised pages of the form and attachments;
- 3. A new Signature Page; and
- 4. Marked (redline/strikeout) and unmarked (revised clean) pages, with one copy sent to the appropriate TCEQ Regional Office.

## 1. Application Type

Select **ONE** box that indicates the application type for the submittal.

#### 2. Reason for Submittal

Select the box indicating the reason for submittal.

## targetens Fed oneskilan bo Bistock Find gayer Over a Closed Mali Mandili for Nonesconesco seed Structus ga

#### white such mentions of the

e transpolicies de la comparte de la SME de la comparte de la comparte de la comparte de la comparte de la com La comparte de  la comparte de  la comparte de  la compa

#### y, atmysti i it waali sait na t

angegrage in the common of the gritter in the region of the control of the contro

er bereit in der einstellichtigen gestellen. Mit ein signe weit in 1971 Gestellichte der Bereitsbereit des State

\$ 7.8 £ #

a later maj kali de ja gade pergulagah kabupatèn laga sahija kerilaga kabupat da ing pagaban kabupat da ing ka

grand and promise you will using a reputation of the second of the secon

grain government gy to design generationers on bround and detail for a region.

garan in the figure and are all and the employment 
in destructions de la company de la comp La companyación de la company de la comp

#### ALC: O'RESTRUCTION

and the region with a contract the contract of 
#### Testing the transfer of the state of the sta

and the first of the second of

.

and the second of the second s

## 3. Project description

Provide a brief description of the proposed project for which the authorization to disturb the final cover of the closed landfill is being requested.

## 4. MSW Landfill Determination

If the landfill was discovered during construction, the construction activities shall be ceased pending authorization approval. Persons listed in 30 TAC 330.953(d) shall be notified, and the property shall be recorded in the real property records of the county where the property is located in accordance with 30 TAC §330.962(a).

In accordance with 30 TAC §330.953(d), the engineer who determined the existence of the closed MSW landfill shall notify each of the persons listed in the above mentioned paragraph within 30 days from the determination of landfill existence.

Select the box verifying that the listed person has been notified about the existence of the closed MSW landfill.

## 5. Landfill's Permitting Status

Select **ONE** box that indicates the landfill permitting status.

If the landfill is in post-closure care and/or subject to an active MSW Permit, the application for non-enclosed structures over a closed MSW landfill shall be accompanied by a Permit Modification application prepared in accordance with 30 TAC §305.70. The permit modification application form, TCEQ-20650 (Form): Permit/Registration Modification and Temporary Authorization Application Form for an MSW Facility, can be found on the TCEQ website at <a href="https://www.tceq.texas.gov/cgi-bin/comm\_exec/forms.pl">https://www.tceq.texas.gov/cgi-bin/comm\_exec/forms.pl</a>

If the landfill completed the post-closure care period, and meets the revocation requirements, a Voluntary Revocation application of the MSW Permit should be prepared in accordance with 30 TAC §330.465 prior to this authorization application for non-enclosed structures over a closed MSW landfill. The voluntary revocation form, TCEQ-10359 (Form): Request for Voluntary Revocation of Permit can be found on the TCEQ website at <a href="https://www.tceq.texas.gov/cgi-bin/comm">https://www.tceq.texas.gov/cgi-bin/comm</a> exec/forms.pl

## 6. General Project Information

Provide general facility information as listed under this Section. Facility name provided in this Section should match the Regulated Entity Name (Item #23) in the TCEQ Core Data Form.

If the Regulated Entity Reference Number has not been issued for the facility, complete a TCEQ Core Data Form and submit it with this application.

## 7. Contact Information

## Applicant (Lessee/Project Owner) Name

Enter Applicant information.

The applicant may be the property owner, a lessee or occupant of the property, an easement holder, the owner or constructor of the project, or the person responsible for the final cover disturbance, that has property owner's agreement to perform the activities represented in the application.

Applicant name provided in this Section should match the Customer Legal Name (Item #6) in the TCEQ Core Data Form.

If the Customer Reference Number has not been issued for the facility, complete a TCEQ Core Data Form and submit it with this application.

TCEQ-20787, Authorization to Disturb Final Cover Over Closed Municipal Solid Waste Landfill for Non-Enclosed Structure (Rev. 06-19-19)

Instructions – Page 2 of 6

#### modification with domination

Property in the b**dascept** and other objects organization and the constant of 
## A MAN Landing Commencer of the Commencer

araes en como en el como de como de como de como de como en el como en el como de como de como de como de como 29 de como en el como de como d 20 de como de

and the second to the first second research of the constant of the second of the secon

Siesett haer en nasttyr<mark>na tind. Die</mark> bilden person han has naphlige uit die green en strein die in In die het eingelen

## PROBLET PROMINE ON A SERVICE OF

A Company of the Comp

Opening of the page of the control of the page of the page of the page of the control of the control of the control of the page of the control of the page of the page of the control of the

en de la composition de de la composition de de la composition de

## a gegrang madaga tanggang at dipagkang panggang

apit permanangan selam di kacamatan mengalah mengalah sebagai sebelah di di di di di di dentahan di dentahan d Katest menganggan mengan di terbih mengangan sebesah sebiah sebagai permanan di di di di di diberahan di dentah Berupakan

rên lê keştik diretirin ili iyi desen ili, şêşadiber ha**s nordaese**n solerdir. Elleri işi oz, lezgyaşterik Nil ili, cota bili iz lerên yezî şilende li nerici t**i... appliqe**şerik

## and the state of the same of t

A manufact fire on the control of the

and grand activities of the constant of the co

weggin a grant of the season engine for the season of the

and the second of the second o

and the second of the second o

Note: If application is for an existing development permit for an enclosed structure over a closed MSW landfill, a TCEQ Core Data Form only needs to be submitted if there are administrative changes to the Regulated Entity information or Customer information.

## **Property Owner Name**

Enter Property Owner contact information.

## **Consultant Name**

Enter the contact information of the consultant company responsible for the preparation of the application on behalf of the applicant.

## 8. Confidential Documents

The Commission has a responsibility to provide a copy of each application to other review agencies and to interested persons upon request and to safeguard confidential material from becoming public knowledge. Thus, the Commission requests that the applicant (1) be prudent in the designation of material as confidential and (2) submit such material only when it might be essential to the staff in their development of a recommendation.

The Commission suggests that the applicant **NOT** submit confidential information as part of the permit or registration application. However, if this cannot be avoided, the confidential information should be described in non-confidential terms throughout the application, cross-referenced, and submitted as a separate document or binder, and conspicuously marked "CONFIDENTIAL."

Reasons of confidentiality include the concept of trade secrecy and other related legal concepts which give a business the right to preserve confidentiality of business information to obtain or retain advantages from its right in the information. This includes authorizations under, 18 U.S.C. 1905 and special rules cited in 40 CFR Chapter I, Part 2, Subpart B.

The applicant may elect to withdraw any confidential material submitted with the application. However, the permit or registration cannot be modified if the application is incomplete.

## 9. Deed Recordation

Prior to submitting this application the property owner shall file a written notice for record in the real property records in the county where the land is located in accordance with 30 TAC §330.962 stating: (a) the former use of the land; (b) the legal description of the tract of land that contains the closed MSW landfill; (c) notice that restrictions on the development or lease of the land exist in the Texas Health and Safety Code and in MSW rules; and (d) the name of the owner.

Select the box verifying that the property owner filed the written notice for record in the county real property records.

## 10. Notice of Lease Restrictions on the Property

Select **ONE** box indicating whether the property is leased.

If the property is leased, in accordance with 30 TAC §330.964, select the box verifying that the property owner filed the written notice to all prospective lessees of the property concerning what is required to bring the property into compliance with 30 TAC Chapter 330, Subchapter T; and the requirements for future disturbance of the final cover.

A certified copy of the Notice to Lessees shall be included in this application if available.

TCEQ-20787, Authorization to Disturb Final Cover Over Closed Municipal Solid Waste Landfill for Non-Enclosed Structure (Rev. 06-19-19)

Instructions – Page 3 of 6

## **Instructions - ATTACHMENTS**

## **Required Attachments**

## **Existing Conditions Summary**

In accordance with 30 TAC §330.960(2), provide a description of the existing conditions including land use, conditions of the final cover, waste characterization, age of the landfill, permitting status, methane production, potential environmental impacts, special issues that affect the facility, etc.

## **Proposed Project Description**

In accordance with 30 TAC §330.960(3), provide a description of the project location related to the waste disposal area, purpose of the final cover disturbance, detailed project description, and the measures to protect the final cover and the environment. For what may constitute a disturbance of the final cover, refer to 30 TAC §330.954(e). For requirements regarding disturbance or alteration of final cover, refer to 30 TAC §330.955. For requirements regarding conduits design, ponded water, and surface drainage, refer to 30 TAC §330. 961(d) through (g).

## **Description of Construction/Investigation Process**

In accordance with 30 TAC §330.960(4), provide a description of construction/investigation process and procedures, equipment to be used, and measures to protect the final cover and the environment.

# <u>Procedures for Management of Methane, Water, and Excavated Waste During</u> <u>Construction</u>

In accordance with 30 TAC §330.960(5), provide the procedures to be followed to monitor methane during construction, and measures to be taken if methane concentrations exceed 1% in the air, procedures for management of water that comes in contact with waste, and procedures for management and disposal of excavated waste. For requirements regarding management of methane, water, and excavated waste during construction, refer to 30 TAC §330.961(b) through (h).

#### **General Location Map**

In accordance with 30 TAC §330.960(6), provide a map that locates the property affected by the final cover disturbance.

## Site Layout Plan

In accordance with 30 TAC §330.960(6), provide a site drawing that indicates property boundaries, limits of waste disposal area, the location of the proposed project in relation to the waste disposal area, and any existing enclosed and non-enclosed structures on the property.

TCEQ-20787, Authorization to Disturb Final Cover Over Closed Municipal Solid Waste Landfill for Non-Enclosed Structure (Rev. 06-19-19)

Instructions – Page 4 of 6

## PT #33 PPS ATTA - a solitoontanii

## the course of the book terms of

## nur en il kreditione l'amitabelle

ton a with 30 Tours with 30 Tours of the second of the sec

In agreement of the second of the Notice of the control enter a control enter the properties of the control enter the co

## Personal in alternative of the control of the contr

ca le cultura de la composició de la com

# Princed and the Manga group by the Observa Literary and Congrets if Manga to the princed of the

The scent of the service of the serv

#### General Landline was

to secondo a with in it for a facilie in picture assumption

#### nuist tonys I will 20

un socializaren en 2004 kiloga (2006) en 2006 kiloga en en entre guaven en ademire antegrange una militatua en ibatua en sus disponentes antegrando en el entre proportione a unique en industria tratra sentre consecutaren el sestadoren en industria en el sentre de el estadoren demográfico en entre presenta

# bendered and a little of the properties of the set Properties of the Properties of t

## Proposed Project Design Plans and Engineering Drawings of Construction

In accordance with 30 TAC §330.960(7), provide engineering plans and construction details of the project, signed and sealed by a professional engineer.

## **Property Legal Description**

Property Metes and Bounds Description, Facility Legal Description, Facility Metes and Bounds Description, On-Site Easements, and Metes and Bounds Drawings Provide a legal description of the facility including the following information, as required by 30 TAC  $\S 330.59(d)(1)$ .

- a. The abstract number, as maintained by the Texas General Land Office, for the surveyed tract of land.
- b. A legal description of the property and the county, book, and page number or other generally accepted identifying reference of the current ownership record.
- c. For property that is platted, the county, book, and page number or other generally accepted identifying reference of the final plat record that includes the acreage encompassed in the application and a copy of the **Final Plat Record of Property**.
- d. A boundary metes and bounds description of the property signed and sealed by a registered professional land surveyor.
- e. A boundary metes and bounds description and drawing for the facility signed and sealed by a registered professional land surveyor.
- f. A drawing showing any on-site easements at the facility.

## **Notice of Landfill Determination**

Provide certified copies of all notices having been made by the licensed professional engineer who conducted a soil test and determined that part of the tract overlies a closed municipal solid waste landfill, in accordance with §330.953. The following persons shall be notified of that determination within 30 days of the completion of the test: each owner and each lessee of the tract; the executive director; local government officials with the authority to disapprove the application for development; and the regional council of governments. The responsible engineer shall affix his seal, signature, and date of execution to the soil test results as required by the Texas Engineering Practice Act.

## **Notice to Real Property Records**

Provide evidence that the property owner filed a notice to real property records in the county where the land is located. The written notice shall state the former use of the land, the legal description of property, notice of the restrictions on the development or lease of the land imposed by 30 TAC Chapter 330, Subchapter T and Texas Health and Safety Code, Chapter 361, Subchapter R, and the name of the owner. For deed recordation requirements, refer to 30 TAC §330.962.

Properties of the fact of the colour of the state of the state of the section of the sections.

In some x cancer with 40 TAC 9331 950(7), groundly an appropriate property of property of the x

## no lite bare to distance de normania

Property finites and Counts Description, Facility Lagrat Do Leicher, Cappey Mato and Bound of Secretarion, Dr. -Site Easernooks, and protest a college and Description of the County of

e. The Bish to mumber we maintained by the durast tyropolity of the course transpolity and the course of the cours

(I the property and less pount), court, your papers, now many of the property and the papers of the

ng kiharaga haya erri ili araga kanyin m<mark>adali, keli ali</mark> sadi amendasi kika 2 kitan<sup>a 9</sup> Pagalang manakan manakan kanyaran sa madali kangan manakan manakan kanyaran manakan manakan manakan manakan ma

i in brown at worden stander description and more than the specific signification of the specific specific specific and the specific specific and tenderal specific s

ුරුවන් සහ අවසනයෙනුන්න යා හැදෙන් දෙන නියේෂ ලද ප්රචාර් A වේ

## cart clarettill Decembertung

Firstly for metilied mentiled as and because the country to a success of modes of modes of modes. In a success of medical medi

## ebrooks) various Property (sector)

The contract that the property owner filet a nation land property west, days in an expensive mest, days and the contract the forest land and located. The well-recorded a stable state that foresteen the contract of the nations of the restrictions on the site attempts of the contract of

gar in op 1000 om detengal is selde out it flooring with 2000 1000 D. Fri op 1000 1000 D. Fri op 
Company of the state of the SEC (Section 1)

## Additional Attachments (as applicable)

## TCEQ Core Data Form(s)

If the Site Operator (owner/applicant) does not have a Customer Reference Number (CN Number), complete a TCEQ Core Data Form (TCEQ-10400) and submit it with this application. List the Site Operator (owner/applicant) as the customer.

If Regulated Entity Reference Number (RN Number) has not been issued for the facility, complete a TCEQ Core Data Form (TCEQ-10400) and submit it with this application. List the Facility as the Regulated Entity.

If the Operator does not have a Customer Reference Number (CN Number), complete another TCEQ Core Data Form (TCEQ-10400) for the "Operator" and submit it with this application. List the Operator as the customer.

Only under the following circumstances should a TCEQ Core Data Form be submitted:

- Your information is not yet in the Central Registry database or is incomplete
- Your information has changed from what is currently in the Central Registry database
- It is requested by the agency. You can check the status of your information in Central Registry on-line at <a href="http://www12.tceq.state.tx.us/crpub/">http://www12.tceq.state.tx.us/crpub/</a>.

## **Confidential Documents**

The confidential information should be described in non-confidential terms throughout the application, cross-referenced, and submitted as a separate document or binder, and clearly marked "CONFIDENTIAL." Refer to Instructions, Section "Confidential Documents" for further detail.

## Notice of Lease Restrictions on the Property

Provide evidence that the property owner gave written notice to all prospective lessees of the property of what is required to bring the property into compliance with this subchapter and the prohibitions or requirements for future disturbance of the final cover imposed by 30 TAC Chapter 330, Subchapter T and by Texas Health and Safety Code, Chapter 361, Subchapter R. For notice to lessees requirements, refer to 30 TAC §330. 963.

#### Soil Tests Boring Logs

If soil tests were perform to determine the existence of the landfill on the property provide the boring logs, any available geotechnical report, and licensed professional engineer's determination regarding the existence of the landfill. (30 TAC §330.953).

## Methane/ Water Monitoring Report

If methane was detected during construction provide a report indicating the control methods and a log of methane readings. If water came in contact with waste provide a report indicating the control and discharge procedures.

## **Waste Disposal Manifests**

If waste were removed provide manifests showing evidence that they were disposed to a permitted facility.

## (aid splings an) strendines? (air supplies bie)

## Colombia Bata Pomaria:

or for Filte O**ngrata**n of America <mark>l</mark>ott Unit Boes wat have a Customent to the lot Might beyong the filter of the complete at Filter from the KG-1 for the pure of the complete at the complete of the comple

if Resulated boury Reference Number Stollumbari Lecendors response on to tachay, one plets a TCEN Core Data Perco (TCE), daub and substitute in a take all canon list up -- one is the Resulate & Society

The extense uses not have a customer Returner feather "of Company), complete of a company of the company of the company of the company of the contraction of the contraction of the contraction of the contraction.

ter the Admining unaumstances should a 175g cark page or a Lovet Lind

- The reformal train is not well in the Centural RA justing day 2005.
- Self-intornal metalin changed being wild on a rest of a read and a recent being the self-interest.
- The Court of Cantral Sugar on Court of the August of Cantral Court of the Court of

## Corffee of L. Documents

If the second information of build the described or now of discrete types throughout the annual court of the annual court of the second of the

## scienced and no controlled the Property

Provide evidence of all the property of the evidence control of the evidence o

## educa proimpti ettens Slott

10 outside who case from to defect an exherence of any landing as an extraction of a province of the foreign to the second of the first of the second of the feature of the second of

## the said a standing of the particular than the said of

finel com musicificated during coestruction provide a region code of cut is a correctional and control methods the correction control adher a fixed processor in section in such as a control as a correction of the correction and discourse an

#### edited in a little of the litt

The Add a vector for lower browning to a Mester sharement and the menter of a secured to me

been the root of these assess by a learning Missister to the Disease for the control of the security of the se

Facility Name:			
Non-enclosed S	Structures	Authorization	#:

Initial Submittal Date: Revision Date:

# New Authorization to Disturb Final Cover/ Soil Boring Tests

# Required Attachments Attachment No.

A. Narrative

Existing Conditions Summary
Proposed Project Description
Description of Construction/Investigation Process
Procedures for Management of Methane, Water,
and Excavated Waste During Construction

B. Maps and Plans

General Location Map Site Layout Plan Proposed Project Design Plans and Engineering Drawings Construction Details

C. Copies of Legal Documents

Property Legal Description (if available)
Notice of Landfill Determination (if applicable)
Notice to Real Property Records

Additional Attachments as Applicable - Select all those apply and add as necessary
☐ TCEQ Core Data Form(s)
☐ Confidential Documents
☐ Notice of Lease Restrictions
Other maps, plans and engineering drawings
☐ Soil Tests Boring Logs
☐ Methane/ Water Monitoring Report
☐ Waste Disposal Manifests

Facility Name:		
Non-enclosed Structures	Authorization	#:

Initial Submittal Date: Revision Date:

## **Revisions of an Existing Authorization**

## **Required Attachments**

Attachment No.

Marked (Redline/Strikeout) Pages Unmarked Revised Pages

## A. Narrative

Description of Proposed Revisions
Description of Construction Process (if revised)
Procedures for Management of Methane, Water,
and Excavated Waste During Construction (if revised)

Any other revised parts of the application

B. Maps and Plans
General Location Map
Site Layout Plan
Proposed Project Design Plans and Engineering Drawings (if revised)
Construction Details

Additional Attachments as Applicable - Select all those apply and add as necessary

TCFO-20787. Authorization to Disturb F	nal Cover Over Closed Municipal Solid W	lasta Landfill for Non England
Structure (Rev. 06-19-19)	idi cover over ciosca Manicipal Solia W	Form- Page 7 of 7
		i offili- rage / of /

N. V. J. 1965

e en electronista de la composição de la c

bariw **Şubrattai Da**le. Seastan Dale.

## Revisions of an Existing Authorization

Causa water bank hancaM

121,511,511,A

and the Share of Project Control of the States

Description of the second of the exercise

The engineer for the upper property with being being the

anti-Baltavation Victor Lighting Copyrights of personal

Garage and Charle

A ALTO DESIGNATION

and the secretors of principal to the large transfer at the large transfer at the

en definition that the

Additional Automatic and Control (III) In Selection (III) In Selection (III) In Automatic Automatic (III) In a Selection (III) Automatic (III) In a selection (III) In a selectio

base of colorer on well-amadapanned business where the district arminostic for the



TO: Mary Smith, City Manager

CC: Honorable Mayor and City Council

FROM: Lea Ann Ewing, Purchasing Agent

DATE: November 7, 2022

SUBJECT: CONTRACT AWARD FOR PARKS BUILDING DESIGN BUILD PROJECT

## Attachments

## Summary/Background Information

Approved in the General Fund, Parks Operations Budget is \$125,000 to construct a new 40 x 100 foot enclosed metal building for Parks Department at the Service Center.

Sealed competitive proposals were solicited and two submittals received. Staff chose C and M Steel Services based on the following evaluation:

#### **Advanced Fabricators**

- 1. Total Bid \$98,513
- 2. No Workers comp insurance
- 3. 3 ea. 12 x 12 insulated roll up doors

## C and M Steel

- 1. Total Bid \$106,244.75
- 2. Met all insurance requirements
- 3. 4 ea. 12 x 12 insulated roll up doors
- 4. Bond premiums included in the total bid

## **Action Needed**

For Council consideration is the contract award to C and M Steel Services \$106,244.75 and authorize the City Manager to execute a design build contract.



TO: Mary Smith, City Manager

CC: Honorable Mayor and City Council

FROM: Lea Ann Ewing, Purchasing Agent

DATE: November 7, 2022

COOPERATIVE PURCHASING AGREEMENT WITH NATIONAL

SUBJECT: COOPERATIVE PURCHASING ALLIANCE (NCPA), OMNIA PARTNERS

AND THE INTERLOCAL PURCHASING SYSTEM (TIPS USA)

## **Attachments**

#### Summary/Background Information

An Interlocal Purchasing opportunity for participation in three national cooperative public purchasing programs: the NCPA, TIPS USA and OMNIA Partners is available to local governments.

These three interlocal agreements provide for cooperative purchasing benefits for the City in buying goods, materials, equipment and services. By participating in these cooperative programs, cities realize additional savings through economies of scale when utilizing the coop contracts. Another benefit is by piggybacking other public entity contracts we would meet all the formal bidding requirements pertaining to contract purchases and eliminate the cost of the competitive bidding process for the contracted materials and services. The interlocal agreement would remain in effect until terminated by either the City of Rockwall or the other party.

#### **Action Needed**

For City Council's consideration is to join these distinct national purchasing cooperative programs by authorizing the City Manager to execute the cooperative agreements.



TO: Mary Smith, City Manager

CC: Honorable Mayor and City Council

FROM: Lea Ann Ewing, Purchasing Agent

DATE: November 7, 2022

SUBJECT: CONTRACT RENEWAL FOR PAVEMENT REPAIRS AND MAINTENANCE

**CONTRACTS** 

## **Attachments**

## Summary/Background Information

Approved in the General Fund, Streets and Drainage Operating Budget each year are funds to make pavement, sidewalk and alley repairs. The scope of work for these construction contracts include materials, equipment and labor to make street, curb/gutter, alley, ramp, sidewalk/trail repairs, striping and all the incidentals that go with this type of work.

The annual repair work for FY 2023 is an estimated \$2,067,000 as budgeted. Staff is anticipating \$700,000 in concrete pavement and sidewalk work, \$100,000 in concrete specialty work (curb and gutter, ramps, brick repairs, and excavation). Additional concrete lift work of \$175,000, striping of \$75,000, slurry resurfacing of \$420,000 and asphalt work of \$597,000. Contract renewals are as follows:

Intermountain Slurry	\$420,000	Micro resurfacing
Nortex Concrete Lift	\$175,000	Concrete Lift and Stabilization
Road Master Striping	\$ 75,000	Roadway striping
B & B Concrete	\$200,000	Concrete pavement and specialty work
Medrano Construction	\$600,000	Concrete pavement and specialty work
Texas Bit	\$347,000	Asphalt work
American Pavement	\$250,000	Crack Sealing work

## **Action Needed**

For Council consideration are the contract renewals to the various contractors listed above and authorize the City Manager to execute purchase orders.



TO: Mary Smith, City Manager

CC: Honorable Mayor and City Council

FROM: Lea Ann Ewing, Purchasing Agent

DATE: November 7, 2022

SUBJECT: BID AWARD FOR PD SOUTH NEW FURNITURE

## Attachments

## Summary/Background Information

Approved in the General Fund, Police Criminal Investigation Budget is \$63,200 to purchase furniture for the new Police Department South office located in the Tech Park. Funds are also allocated in the Internal Operations Department budget in the amount of \$25,000 for office furniture at City Hall and The Center.

Staff chose furniture from Wilson Bauhaus Interiors using their multiple furniture contracts through the TIPS USA and OMNIA Partners cooperative purchasing programs.

## **Action Needed**

For Council consideration is the bid award to Wilson Bauhaus for \$88,064.85 and authorize the City Manager to execute purchase orders.



TO: Mayor and Councilmembers

FROM: Mary Smith, City Manager

DATE: November 4, 2022

**SUBJECT:** Channel Commercial Corporation - TX Enterprise Zone Program

As a part of the application process, Channel must apply to the City of Rockwall for designation as an enterprise project. Channel has hired a consultant, Reece Macdonald, Director of Site Selection and Business Incentives Consulting for a company called "Ryan" to assist them in this process. Mr. Macdonald will be present at Monday's council meeting to further explain the process and the city's role.

As part of the process, a public hearing has been scheduled for Monday's meeting to receive public comment on the matter. In addition, a draft ordinance has been included under "Action Items" for Council's consideration.

## CITY OF ROCKWALL

## ORDINANCE NO. 22-\_\_\_\_

AN ORDINANCE OF THE CITY COUNCIL OF THE CITY OF ROCKWALL, TEXAS, ORDAINING THE CITY'S PARTICIPATION IN THE TEXAS ENTERPRISE ZONE PROGRAM PURSUANT TO THE TEXAS ENTERPRISE ZONE ACT, CHAPTER 2303, TEXAS GOVERNMENT CODE ("ACT"), PROVIDING TAX INCENTIVES, DESIGNATING THE CITY MANAGER AS A LIAISON AND NOMINATING CHANNELL COMMERCIAL CORPORATION ("CHANNELL") TO THE OFFICE OF THE GOVERNOR ECONOMIC DEVELOPMENT & TOURISM ("EDT") THROUGH THE ECONOMIC DEVELOPMENT BANK (BANK) AS AN ENTERPRISE PROJECT ("PROJECT").

**WHEREAS,** the City Council of the City of Rockwall, Texas (the "City") desires to create the proper economic and social environment to induce the investment of private resources in productive business enterprises located in distressed areas of the city and to provide employment to residents of such area; and

**WHEREAS**, the project or activity is not located in an area designated as an enterprise zone and pursuant to Chapter 2303, Subchapter F of the Act, Channell Commercial Corporation has applied to the City for designation as an enterprise project; and

**WHEREAS**, the City finds that Channell meets the criteria for designation as an enterprise project under Chapter 2303, Subchapter F of the Act and qualified for tax relief and other incentives adopted by the City on the grounds that it will be located at the qualified business site, will create a higher level of employment and economic activity; and

**WHEREAS,** a public hearing to consider this ordinance was held by the City Council on November 7, 2022;

# NOW, THEREFORE BE IT ORDAINED BY THE CITY COUNCIL OF THE CITY OF ROCKWALL, TEXAS THAT:

- **Section 1:** The City nominates Channell for enterprise project status.
- **Section 2:** The City will negotiate legally available economic incentives, at the sole discretion of the City Council that may be made available to the nominated project or activity of the qualified business.
- **Section 3:** The enterprise zone areas within the City are reinvestment zones in accordance with the Texas Tax Code, Chapter 312.
- **Section 4**: The City of Rockwall City Council directs and designates the City Manager, or her designee, as the City's liaison to communicate and negotiate with the EDT through the Bank and Enterprise Project(s) and to oversee enterprise zone activities and communications with qualified businesses and other entities in an enterprise zone or affected by an Enterprise Project.

**Section 5:** The City finds that Channell meets the criteria for designation as an enterprise project under Chapter 2303, Subchapter F of the Act on the following grounds:

- (a.) Channell is a "qualified business" under Section 2303.402 of the Act since it will be engaged in the active conduct of a trade or business at a qualified business site within the governing body's jurisdiction, located outside of an enterprise zone and at least thirty-five percent (35%) of the business' new employees will be residents of an enterprise zone, economically disadvantaged individuals, or veterans; and
- (b.) There has been and will continue to be a high level of cooperation between public, private, and neighborhood entities in the area; and
- (c.) The designation of Channell as an enterprise project will contribute significantly to the achievement of the plans of the City for development and revitalization of the area.

**Section 6:** That the Enterprise Project shall take effect on the date of designation of the enterprise project by EDT and terminate five (5) years after the date of designation.

**Section 7**: This ordinance shall take effect from and after its passage as the law and charter in such case provides.

PASSED AND APPROVED BY THE CITY COUNCIL OF THE CITY OF ROCKWALL, TEXAS, THIS  $\underline{21^{st}}$  day of  $\underline{NOVEMBER}$ ,  $\underline{2022}$ .

ATTEST:	Kevin Fowler, Mayor
Kristy Teague, City Secretary	
APPROVED AS TO FORM:	
Frank Garza, City Attorney	_

1<sup>st</sup> Reading: <u>11/07/2022</u>

2<sup>nd</sup> Reading: <u>11/21/2022</u>

#### CITY OF ROCKWALL

## **ORDINANCE NO. 22-56**

## **SPECIFIC USE PERMIT NO. S-289**

AN ORDINANCE OF THE CITY COUNCIL OF THE CITY OF **UNIFIED** ROCKWALL, TEXAS, **AMENDING** THE DEVELOPMENT CODE (UDC) [ORDINANCE NO. 20-02] OF THE CITY OF ROCKWALL, ROCKWALL COUNTY, TEXAS, AS PREVIOUSLY AMENDED, SO AS TO GRANT A SPECIFIC USE PERMIT (SUP) TO ALLOW SOLAR PANELS ON A 0.1947-ACRE PARCEL OF LAND IDENTIFIED AS LOT 20, BLOCK D, LYNDEN PARK ESTATES ADDITION, CITY OF ROCKWALL, ROCKWALL COUNTY, TEXAS; AND MORE SPECIFICALLY DEPICTED AND DESCRIBED AND DEPICTED IN EXHIBIT 'A' OF THIS ORDINANCE; PROVIDING FOR SPECIAL CONDITIONS: PROVIDING FOR A PENALTY OF FINE NOT TO EXCEED THE SUM OF TWO THOUSAND DOLLARS (\$2,000.00) FOR EACH OFFENSE: PROVIDING FOR A SEVERABILITY CLAUSE: PROVIDING FOR A REPEALER CLAUSE; PROVIDING FOR AN **EFFECTIVE DATE.** 

**WHEREAS**, the City has received a request by Tony Trammel for the approval of a <u>Specific Use Permit (SUP)</u> for Solar Panels Exceeding 1,000 SF of Coverage on a Residential Home situated on a 0.1947-acre parcel of land identified as Lot 20, Block D, Lynden Park Estates Subdivision, Phase 3, City of Rockwall, Rockwall County, Texas, zoned Planned Development District 17 (PD-17) for Single Family 7 (SF-7) District land uses, addressed as 125 Lanshire Drive and being more specifically described and depicted in *Exhibit 'A'* of this ordinance, which herein after shall be referred to as the *Subject Property* and incorporated by reference herein; and

WHEREAS, the Planning and Zoning Commission of the City of Rockwall and the governing body of the City of Rockwall, in compliance with the laws of the State of Texas and the ordinances of the City of Rockwall, have given the requisite notices by publication and otherwise, and have held public hearings and afforded a full and fair hearing to all property owners generally, and to all persons interested in and situated in the affected area and in the vicinity thereof, the governing body in the exercise of its legislative discretion has concluded that the Unified Development Code (UDC) [Ordinance No. 20-02] of the City of Rockwall should be amended as follows:

NOW, THEREFORE, BE IT ORDAINED by the City Council of the City of Rockwall, Texas;

**SECTION 1.** That the Unified Development Code (UDC) [Ordinance No. 20-02] of the City of Rockwall, as heretofore amended, be and the same is hereby amended so as to grant a Specific Use Permit (SUP) allow for Solar Panels Exceeding 1,000 SF of Coverage on a Residential Home within Planned Development District 17 (PD-17) as stipulated by Subsection 01.01, Use of Land and Buildings, of Article 04, Permissible Uses, of the Unified Development Code (UDC) [Ordinance No. 20-02] on the Subject Property; and,

**SECTION 2.** That the Specific Use Permit (SUP) shall be subject to the requirements set forth in Subsection 02.03(K)(7) of Article 04, *Permissible Uses*, of the Unified Development Code (UDC) [Ordinance No. 20-02] -- as heretofore amended and as may be amended in the future --,

and with the following conditions:

#### 2.1. OPERATIONAL CONDITIONS

The following conditions pertain to the operation of *Solar Panels* on the *Subject Property* and conformance to these conditions are required for continued operations:

- (1) 57 solar panels covering a maximum of 1,150 SF shall be permitted to be attached to the roof as shown on the roof plan elevations depicted in *Exhibit 'B'*.
- (2) All mechanical equipment (e.g. micro inverters) and batteries shall be completely screened from the adjacent properties and rights-of-way.

#### 2.2 COMPLIANCE

Approval of this ordinance in accordance with Subsection 02.02, *Specific Use Permits (SUP)* of Article 11, *Development Applications and Review Procedures*, of the Unified Development Code (UDC) will require the *Subject Property* to comply with the following:

1) Upon obtaining a *Building Permit*, should the property owner subject to these guidelines of this ordinance fail to meet the minimum operational requirements set forth herein and outlined in the Unified Development Code (UDC), the City may (*after proper notice*) initiate proceedings to revoke the Specific Use Permit (SUP) in accordance with Subsection 02.02(F), *Revocation*, of Article 11, *Development Applications and Revision Procedures*, of the Unified Development Code (UDC) [*Ordinance No. 20-02*].

**SECTION 3.** That the official zoning map of the City be corrected to reflect the changes in zoning described herein.

**SECTION 4.** That all ordinances of the City of Rockwall in conflict with the provisions of this ordinance be, and the same are hereby repealed to the extent of that conflict.

**SECTION 5.** Any person, firm, or corporation violating any of the provisions of this ordinance shall be deemed guilty of a misdemeanor and upon conviction shall be punished by a penalty of fine not to exceed the sum of *TWO THOUSAND DOLLARS* (\$2,000.00) for each offence and each and every day such offense shall continue shall be deemed to constitute a separate offense.

**SECTION 6.** If any section or provision of this ordinance or the application of that section or provision to any person, firm, corporation, situation or circumstance is for any reason judged invalid, the adjudication shall not affect any other section or provision of this ordinance or the application of any other section or provision to any other person, firm, corporation, situation or circumstance, and the City Council declares that it would have adopted the valid portions and applications of the ordinance without the invalid parts and to this end the provisions of this ordinance shall remain in full force and effect.

**SECTION 7.** That this ordinance shall take effect immediately from and after its passage.

PASSED AND APPROVED BY THE CITY COUNCIL OF THE CITY OF ROCKWALL, TEXAS, THIS THE  $7^{\text{th}}$  DAY OF NOVEMBER, 2022.

ATTEST:	Kevin Fowler, Mayor
Kristy Teague, City Secretary	
APPROVED AS TO FORM:	
Frank J. Garza, City Attorney	

1<sup>st</sup> Reading: October 17, 2022

2<sup>nd</sup> Reading: November 7, 2022

Exhibit 'A' Zoning Exhibit

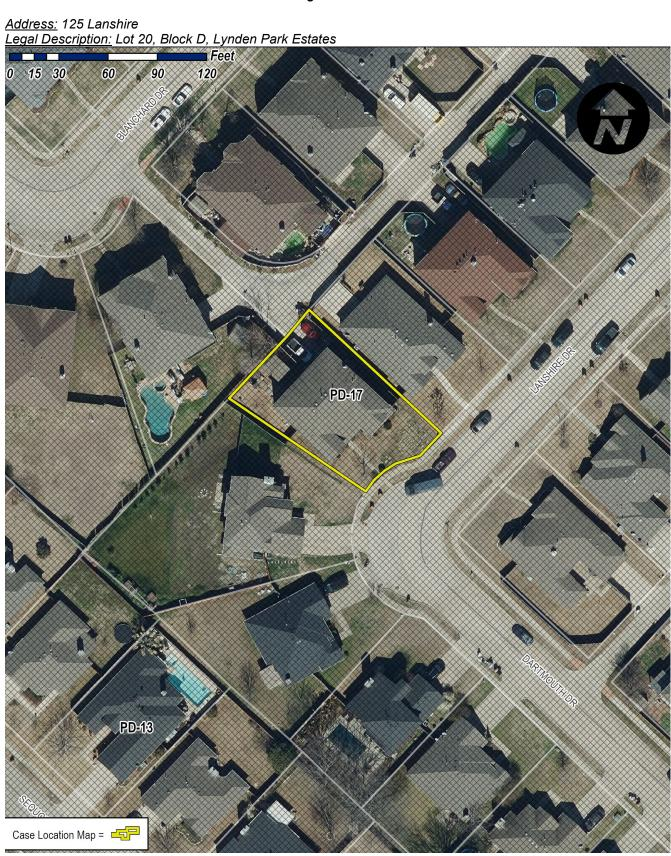
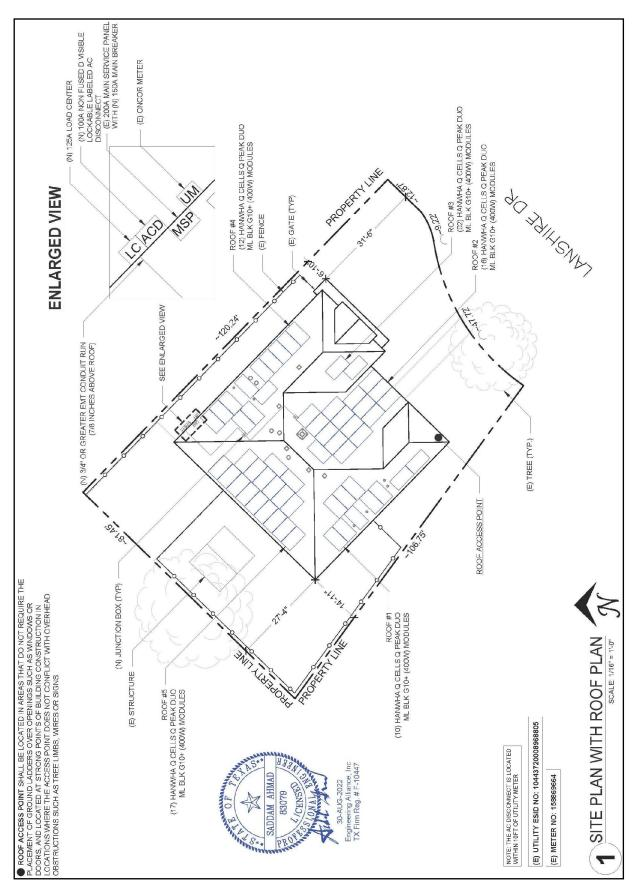


Exhibit 'B'
Roof Plan Elevations



Z2022-045: Solar Panels at 125 Lanshire Dr. Ordinance No. 22-56 SUP # S-289

Page | 5



TO: Mayor and Councilmembers

FROM: Mary Smith, City Manager

DATE: November 4, 2022

**SUBJECT:** Channel Commercial Corporation - TX Enterprise Zone Program

As a part of the application process, Channel must apply to the City of Rockwall for designation as an enterprise project. Channel has hired a consultant, Reece Macdonald, Director of Site Selection and Business Incentives Consulting for a company called "Ryan" to assist them in this process. Mr. Macdonald will be present at Monday's council meeting to further explain the process and the city's role.

As part of the process, a public hearing has been scheduled for Monday's meeting to receive public comment on the matter. In addition, a draft ordinance has been included under "Action Items" for Council's consideration.

## CITY OF ROCKWALL

## ORDINANCE NO. 22-

AN ORDINANCE OF THE CITY COUNCIL OF THE CITY OF ROCKWALL, TEXAS, ORDAINING THE CITY'S PARTICIPATION IN THE TEXAS ENTERPRISE ZONE PROGRAM PURSUANT TO THE TEXAS ENTERPRISE ZONE ACT, CHAPTER 2303, TEXAS GOVERNMENT CODE ("ACT"), PROVIDING TAX INCENTIVES, DESIGNATING THE CITY MANAGER AS A LIAISON AND NOMINATING CHANNELL COMMERCIAL CORPORATION ("CHANNELL") TO THE OFFICE OF THE GOVERNOR ECONOMIC DEVELOPMENT & TOURISM ("EDT") THROUGH THE ECONOMIC DEVELOPMENT BANK (BANK) AS AN ENTERPRISE PROJECT ("PROJECT").

**WHEREAS**, the City Council of the City of Rockwall, Texas (the "City") desires to create the proper economic and social environment to induce the investment of private resources in productive business enterprises located in distressed areas of the city and to provide employment to residents of such area; and

**WHEREAS**, the project or activity is not located in an area designated as an enterprise zone and pursuant to Chapter 2303, Subchapter F of the Act, Channell Commercial Corporation has applied to the City for designation as an enterprise project; and

**WHEREAS**, the City finds that Channell meets the criteria for designation as an enterprise project under Chapter 2303, Subchapter F of the Act and qualified for tax relief and other incentives adopted by the City on the grounds that it will be located at the qualified business site, will create a higher level of employment and economic activity; and

**WHEREAS,** a public hearing to consider this ordinance was held by the City Council on November 7, 2022;

# NOW, THEREFORE BE IT ORDAINED BY THE CITY COUNCIL OF THE CITY OF ROCKWALL, TEXAS THAT:

- **Section 1:** The City nominates Channell for enterprise project status.
- **Section 2:** The City will negotiate legally available economic incentives, at the sole discretion of the City Council that may be made available to the nominated project or activity of the qualified business.
- **Section 3:** The enterprise zone areas within the City are reinvestment zones in accordance with the Texas Tax Code, Chapter 312.
- **Section 4**: The City of Rockwall City Council directs and designates the City Manager, or her designee, as the City's liaison to communicate and negotiate with the EDT through the Bank and Enterprise Project(s) and to oversee enterprise zone activities and communications with qualified businesses and other entities in an enterprise zone or affected by an Enterprise Project.

**Section 5:** The City finds that Channell meets the criteria for designation as an enterprise project under Chapter 2303, Subchapter F of the Act on the following grounds:

- (a.) Channell is a "qualified business" under Section 2303.402 of the Act since it will be engaged in the active conduct of a trade or business at a qualified business site within the governing body's jurisdiction, located outside of an enterprise zone and at least thirty-five percent (35%) of the business' new employees will be residents of an enterprise zone, economically disadvantaged individuals, or veterans; and
- (b.) There has been and will continue to be a high level of cooperation between public, private, and neighborhood entities in the area; and
- (c.) The designation of Channell as an enterprise project will contribute significantly to the achievement of the plans of the City for development and revitalization of the area.

**Section 6:** That the Enterprise Project shall take effect on the date of designation of the enterprise project by EDT and terminate five (5) years after the date of designation.

**Section 7**: This ordinance shall take effect from and after its passage as the law and charter in such case provides.

PASSED AND APPROVED BY THE CITY COUNCIL OF THE CITY OF ROCKWALL, TEXAS, THIS  $\underline{21^{st}}$  day of  $\underline{NOVEMBER}$ ,  $\underline{2022}$ .

ATTEST:	Kevin Fowler, Mayor	_
Kristy Teague, City Secretary		
APPROVED AS TO FORM:		
Frank Garza, City Attorney	_	

1<sup>st</sup> Reading: <u>11/07/2022</u>

2<sup>nd</sup> Reading: <u>11/21/2022</u>



TO: Mayor and Councilmembers

FROM: Mary Smith, City Manager

DATE: November 4, 2022

**SUBJECT:** Amendments to Ambulance Service Ordinance Provisions

Starting in 2003, the City of Rockwall became part of a countywide local government corporation – the County of Rockwall Emergency Services Corporation (the "ESC") – for the initial purpose of having more input and oversight related to ambulance service provision within our city. Prior to 2003, ambulance service within both our city and the county as a whole was being provided through a county-based ambulance services contract with Medic Rescue ("Rockwall County EMS"), and the cities who benefitted from said contract had no 'say so' in the level of service, patient care, contractor selection, complaint resolution, etc. Through countywide efforts via the ESC, in August of 2004 a new, countywide ambulance services contract was signed with Medic Rescue, and all cities within the county as well as Rockwall County itself were a party to the contract. Said contract included an annual subsidy. Subsequently, a second ambulance contract was signed between the ESC and Medic Rescue in 2007, and that contract (which also included annual subsidy) stayed in place until 2016 when the ESC Board made a decision to begin a "Requests for Proposals" (an "RFP") process that culminated in a third contract being signed between the ESC and Medic Rescue in the summer of 2017 (effective date was Oct. 1, 2017). That contract is the one that is currently in place without annual subsidy.

In Spring of 2022, the ESC Board and contractor felt it prudent to review some of the contract language with several goals in mind – (1) to try and shorten the document; (2) to try and remove language that essentially forced the ambulance contractor to utilize a certain dispatch company; and (3) to try and clarify ambiguous language. In an effort to accomplish these things, the ESC appointed a 'technical subcommittee' and hired an EMS consultant to collectively work to bring forth to the ESC proposed contract revisions. The technical subcommittee consisted of all of the fire chiefs throughout the county, the county sheriff, the county judge (ESC board President), Kristy Teague, and the EMS consultant, Steve Athey of Healthcare Visions. Recommendations of the technical subcommittee were brought forth to the ESC at its October board meeting. In part, one of the noteworthy, potential modifications to the countywide ambulance contract is to make the contract "exclusive" for both 911 and non-emergency ambulance services, countywide. In order to accomplish that modification, each municipality was asked at the October ESC meeting to return to their respective governing bodies to discuss the topic of 'exclusivity' for non-emergency ambulance transport.

From the Fall of 1993 until the Fall of 2015, the City of Rockwall had in place an ordinance related to ambulance service within the city. The ordinance provided for one, exclusive ambulance service provider to be engaged in transport of ambulatory patients within our city. Specifically, the main portion of the ordinance read as follows:

No person shall operate or cause to be operated a vehicle for ambulance purposes nor furnish, conduct, maintain, advertise or otherwise be engaged in the business or service of the transportation of ambulance patients within the City of Rockwall unless such person is the ambulance service provider currently under contract with Rockwall County to provide ambulance service within the County. No person shall knowingly solicit ambulance services regulated herein except from the ambulance service provider.

In 2015 the City Council in place at the time made a decision to relax the provisions by passing an ordinance that opened up non-emergency ambulance transport/transfer services to any provider wishing to operate within our city limits. This is the circumstance under which the ESC then moved forward with an RFP process, while – as part of that RFP – calling for respondents to include in their proposal "no subsidy." Prior to 2017, the ESC had been paying an annual subsidy to the contractor of approximately \$450,000. Thereafter, the ambulance contractor began operating both without 'exclusivity' in place and without a subsidy being provided by the ESC.

In response to the ESC's request for each municipality to discuss establishing 'exclusivity,' the city attorney has prepared a draft ordinance that reestablishes exclusivity of non-emergency transport ambulance services within the City of Rockwall if the Council desires to move forward with doing so.

Mayor Fowler and Mayor Pro Tem Johannesen serve as the city's represtatives on the ESC Board. In addition Mitch Ownby, Vice President of Medic Rescue will be in attendance at Monday's meeting to help answer any questions Council may have during the discussion.

#### CITY OF ROCKWALL

## ORDINANCE NO. 22-\_\_\_

AN ORDINANCE OF THE CITY COUNCIL OF THE CITY OF ROCKWALL, TEXAS, AMENDING CHAPTER 12, ARTICLE XII, SECTION 12 BY AMENDING SECTIONS 12-1250 THROUGH 12-1253 OF THE CODE OF ORDINANCES, REGULATING AMBULANCE SERVICES IN THE CITY; PROVIDING FOR RELATED MATTERS; PROVIDING FOR A SEVERABILITY CLAUSE; PROVIDING FOR A PENALTY PROVISION; PROVIDING FOR A REPEALER CLAUSE; AND PROVIDING FOR AN EFFECTIVE DATE.

**WHEREAS**, the City of Rockwall (the "City"), a Home Rule City and by State law and City Charter is permitted to establish ordinances to protect the health, safety and general welfare of its residents; and

**WHEREAS**, the City is a member of the "Sponsoring Local Governments" that established the County of Rockwall Emergency Services Corporation ("ESC") to contract with a provider to provide exclusive emergency ambulance service; and

**WHEREAS**, the City adopted Ordinance 15-28 on October 19, 2015 which amended Chapter 12, Article XII, Section 12, and the ordinance eliminated the exclusive use by the ESC contractor for non-emergency ambulance transports; and

**WHEREAS**, the City wishes to re-establish exclusive use by the ESC contractor for non-emergency ambulance transports because some of the other Sponsoring Local Governments are also requiring exclusive use of the ESC contractor for non-emergency ambulance transports in order to protect the health, safety and general welfare of its residents;

NOW, THEREFORE, BE IT ORDAINED BY THE CITY COUNCIL OF THE CITY OF ROCKWALL, TEXAS, THAT:

**SECTION 1. FINDINGS**. The foregoing recitals are hereby found to be true and correct and are hereby adopted by the City Council and made a part hereof for all purposes as findings of fact.

**SECTION 2**. **AMENDMENT.** Chapter 12, Article XII, Sections 12-1250 to 12-1252 and (deleting) Section 12-1253 are hereby amended to Chapter 12 and should read as follows:

## ARTICLE XII. AMBULANCE SERVICE

Sec. 12-1250. - Definitions.

Ambulance. Any privately or publicly owned motor vehicle that is specially designed, constructed, or modified and equipped; and is intended to be used for and is maintained or operated, for the transportation, on the streets or highways of this state; of persons who are sick, injured, wounded, or otherwise incapacitated or helpless.

- Emergency Ambulance Services. The operation of an ambulance for transportation in response to a 9-1-1 call to transport a sick or injured person in an ambulance after the sudden onset of a medical condition manifesting itself by acute symptoms of such severity that the absence of immediate medical attention could reasonably be expected to result in placing the patient's health in serious jeopardy, serious impairment to bodily functions, or serious dysfunction of any bodily organ.
- **Non-Emergency Ambulance Services.** The operation of an ambulance for any purpose other than providing emergency ambulance services.

## Sec. 12-1251. - Contract required.

- A. No person shall operate or cause to be operated a vehicle for emergency ambulance purposes nor furnish, conduct, maintain, advertise or otherwise be engaged in the business or service of the transportation of emergency ambulance patients within the city unless such person is the emergency ambulance service provider currently under contract with the County of Rockwall Emergency Services Corporation to provide emergency ambulance service within Rockwall County.
- B. No person shall operate or cause to be operated a vehicle for non-emergency ambulance purposes nor furnish, conduct, maintain, advertise or otherwise be engaged in the business or service of the transportation of emergency ambulance patients within the city unless such person is the emergency ambulance service provider currently under contract with the County of Rockwall Emergency Services Corporation to provide emergency ambulance service within Rockwall County
- C. No person shall knowingly solicit ambulance services contrary to the regulations in this article.

## Sec. 12-1252. - Applicability.

The provisions of section 12-1251 shall not apply to:

- A. Rendering assistance to patients in the case of a major catastrophe or emergency with which the contractor's ambulances or approved franchises are insufficient or unable to cope with the major catastrophe or emergency;
- B. Transporting a patient picked up outside of the county, traveling through the City to a destination outside of the County.
- C. Transporting a patient picked up outside of the County, traveling through the City to a destination inside the City or County.

## Sec. 12-1253. Non-Emergency Ambulance Service.

It shall be unlawful for any person to furnish, operate or otherwise engage in the operation of non-emergency ambulance transfer service from a point originating and ending within the streets of the City without a license or certification as an emergency medical services provider issued by the State of Texas.

**SECTION 3. REPEALING ORDINANCES IN CONFLICT.** All ordinances or parts of ordinances in conflict herewith are hereby repealed to the extent of such conflict.

**SECTION 4. PENALTY.** Penalty for any violation of this ordinance shall be in accordance with Section 1-13 of the City Code of Ordinances, which shall be a fine of up to \$500 for each offense.

**SECTION 5. SEVERABILITY.** If any section, subsection, sentence, clause or phrase of this ordinance is for any reason held to be unconstitutional or illegal, such decision shall not affect the validity of the remaining sections of this ordinance. The City Council hereby declares that it would have passed this ordinance, and each section, subsection, clause, or phrase thereof, irrespective of the fact that any one or more sections, subsections, sentences, clauses or phrases be declared void.

**SECTION 6. SAVINGS CLAUSE.** All ordinances or parts of ordinances, in conflict herewith are to the extent of such conflict hereby repealed. The balance of such ordinance is hereby saved from repeal.

**SECTION 7. EFFECTIVE DATE.** This ordinance shall become effective on December 15, 2022 following its publication in the local newspaper as required by the City Charter and the Texas Local Government Code.

PASSED AND APPROVED BY THE CITY COUNCIL OF THE CITY OF ROCKWALL TEXAS, THIS <u>21<sup>ST</sup> DAY OF NOVEMBER</u>, <u>2022</u>.

	Kevin Fowler, Mayor
ATTEST:	
	1 <sup>st</sup> Reading: <u>11/07/2022</u>
Kristy Teague, City Secretary	2 <sup>nd</sup> Reading: <u>11/21/2022</u>
APPROVED AS TO FORM:	
Frank J. Garza. City Attorney	



### **MEMORANDUM**

**TO:** Honorable Mayor and Councilmembers

**FROM:** Kristy Teague, City Secretary/Assistant to the City Manager

**DATE:** November 4, 2022

**SUBJECT:** ART Commission Vacancy

The following reflects the current status of the ART Commission membership:

Art Review Team Commission	<u>FIRST</u>	<u>LAST</u>	Appointed / ReAppt'd.	CURRENT 2 YR. TERM EXPIRES
interested citizen	VACANT	Chris Kosterman Resigned		Aug.2023
interested citizen	Ashlei	Neill	July 19,2021	Aug.2023
interested citizen	Ginger	Womble	Dec.7,2020 July 5,2022	Aug. 2024
interested citizen	Susan	Guzman	April 19,2021	Aug.2023
interested citizen	Sean Charles	Martin	May 2,2022	Aug. 2024
interested citizen	Christopher	Kingsley	May 16,2022	Aug. 2024
interested citizen	Kindsay	Carter	May 16,2022	Aug. 2023

Council is asked to consider filling the vacancy left by Kosterman upon his August 2022 resignation. Councilmember Macalik serves as the council-appointed liaison to this Commission.



## Building Inspections Department <u>Monthly Report</u>

### September 2022

### **Permits**

Total Permits Issued:395Building Permits:28Contractor Permits:367

Total Commercial Permit Values: \$2,250,250.18

Building Permits: \$843,229.00 Contractor Permits: \$1,407,021.18

Total Fees Collected: \$197,419.77

Building Permits: \$147,682.03 Contractor Permits: \$49,737.74

### **Board of Adjustment**

Board of Adjustment Cases:

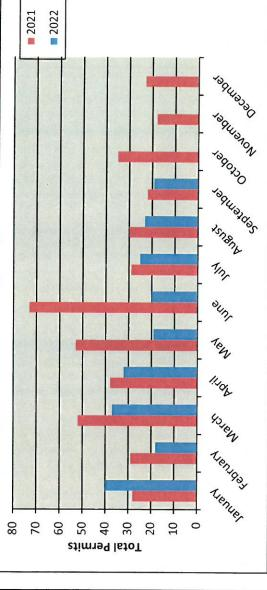
### City of Rockwall PERMITS ISSUED - Summary by Type and Subtype For the Period 9/1/2022 to 9/30/2022

Type/Subtype	# of Permits Issued	Valuation of Work	Fees Charged
Commercial Building Permit	46	\$2,250,250.18	\$39,145.68
Addition	1	293,229.00	\$2,133.48
Certificate of Occupancy	9	,	\$682.50
Electrical Permit	4	1,575.00	\$311.61
Fence Permit	1		\$51.00
Mechanical Permit	3	87,876.18	\$1,261.83
New Construction	1	550,000.00	\$21,841.56
Plumbing Permit	4	5,250.00	\$280.75
Remodel	11	1,176,752.00	\$11,180.45
Roofing Permit	2	96,000.00	\$153.00
Sign Permit	7	39,568.00	\$994.50
Temporary Certificate of Occupancy	2		\$153.00
Temporary Construction Trailer	1		\$102.00
Residential Building Permit	349		\$158,274.09
Accessory Building Permit	4		\$271.93
Addition	3		\$1,521.46
Concrete Permit	12		\$1,612.16
Deck Permit	2		\$255.00
Demolition	2		\$102.00
Driveway Permit	1		\$192.17
Electrical Permit	13		\$1,708.50
Fence Permit	66		\$3,358.00
Irrigation Permit	33		\$2,523.00
Mechanical Permit	19		\$2,320.50
New Single Family Residential	19		\$121,913.60
Outdoor Kitchen Permit	3		\$428.16
Patio Cover/Pergola	12		\$1,111.32
Plumbing Permit	45		\$3,593.00
Pool	13		\$2,022.00
Remodel	1		\$127.50
Retaining Wall Permit	5		\$306.00
Roofing Permit	56		\$4,278.00
Solar Panel Permit	26		\$9,915.79
Window & Door Permit	14		\$714.00
Totals:	395		\$197,419.77

# New Residential Permits

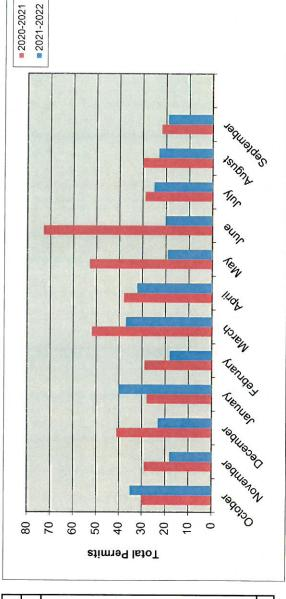
2	
6	3
	=
1	
2	ŧ
PIN	
6	1
	)

	Year	
	2021	2022
January	28	40
February	29	18
March	52	37
April	38	32
May	53	19
June	73	20
July	29	25
August	30	23
September	22	19
October	35	
November	18	
December	23	
Totals	430	233



# New Residential Permits

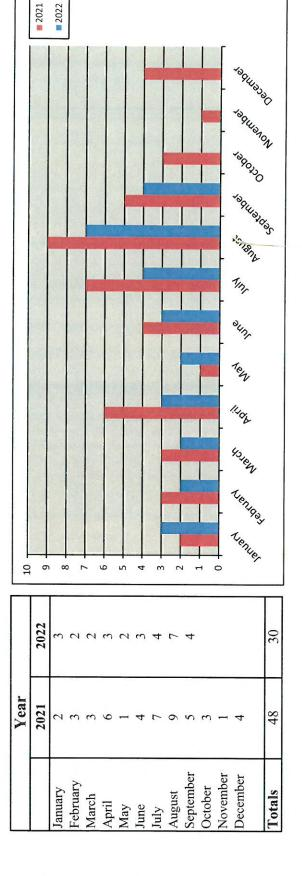
# nits Fiscal Year



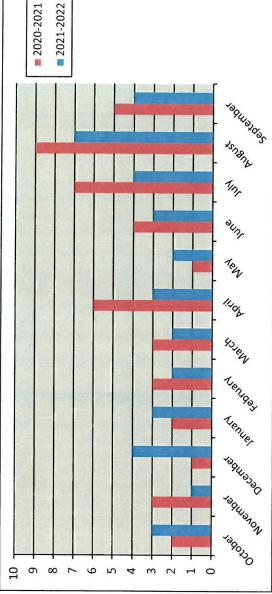
	Year	
	2020-2021	2021-2022
October	30	35
November	29	18
December	41	23
January	28	40
February	29	18
March	52	37
April	38	32
May	53	19
June	73	20
July	29	25
August	30	23
September	22	19
Totals	454	309

# Residential Remodel Permits

	9		
	2	-	4
	6	ì	Š
1			
×			7
	3		4
	C		
=	ζ		Ś
	2		1
		L	,
-	2		4
,	C		
ĺ			,



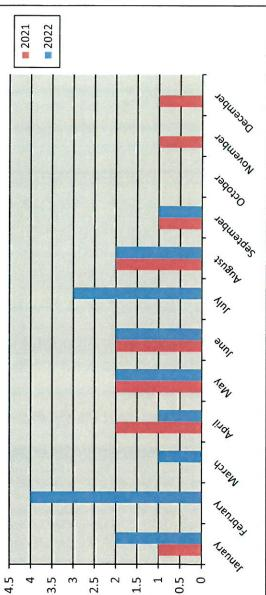
# Residential Remodel Permits



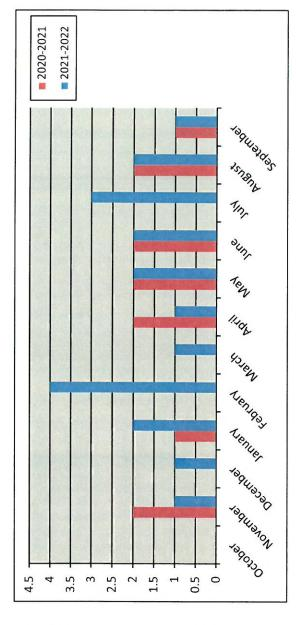
# New Commercial Permits

## Calendar Year

	Year	
	2021	2022
January	1	2
February	0	4
March	0	-
April	2	1
May	2	2
June	2	2
July	0	3
August	2	2
September	_	1
October	0	
November		
December	_	
Totale	17	18



# New Commercial Permits



	Year	
	2020-2021	2021-2022
October	0	0
November	2	-
December	0	
January	_	2
February	0	4
March	0	-
April	2	-
May	2	2
June	7	2
July	0	3
August	2	2
September	_	-
Totals	12	20

Calendar Year

	New Commercial Value	nerci	al Valu
		ı	
Year			\$40.000
2021	2022		(200)
885,000.00	\$ 3,625,000.00		,000,08¢
1	\$ 4,186,300.00		\$30,000,
ı	\$ 1,200,000.00		\$25,000
2,900,000.00	\$ 250,000.00		,22,000,
35,500,000.00	\$ 20,400,000.00	3440	\$20,000,
2,080,000.00	\$ 6,300,000.00		\$15,000,
ı	\$ 9,075,000.00		41000
2,650,000.00	\$ 6,244,700.00		, , , , , , ,
286,200.00	\$ 550,000.00		\$5,000,

\* \* \* \* \* \* \* \* \*

May

June

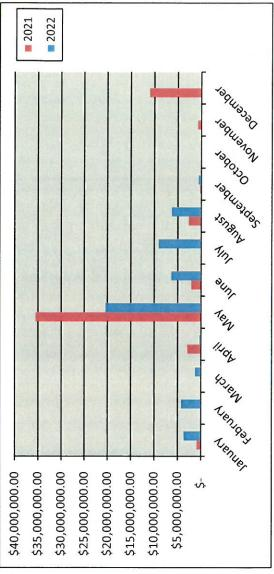
July

February

March

April

fanuary



# New Commercial Value

51,831,000.00

<del>\$</del>

56,051,200.00

**€** 

Totals

750,000.00

November

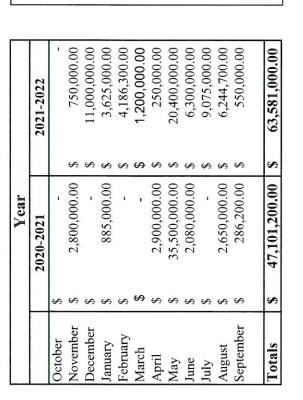
October

December

September

August

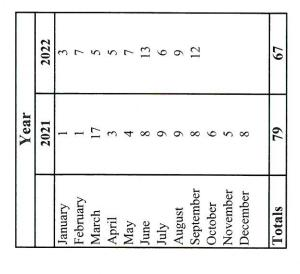
11,000,000.00

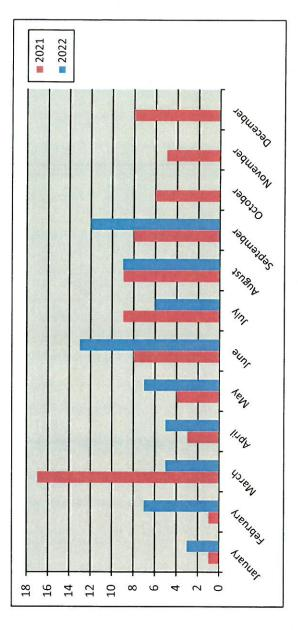


\$40,000,000.00			
- \$35 000 000 00		2020-2021	
00:000000000		2021-2002	
- \$30,000,000,000			
\$25,000,000.00			
\$20,000,000,00		940	
\$15,000,000.00			
\$10,000,000.00			
\$5,000,000.00			-0000
\$			
,	Topic son the sun see who so the tell soft soft soft		
Vo	The state of the sale of the s		

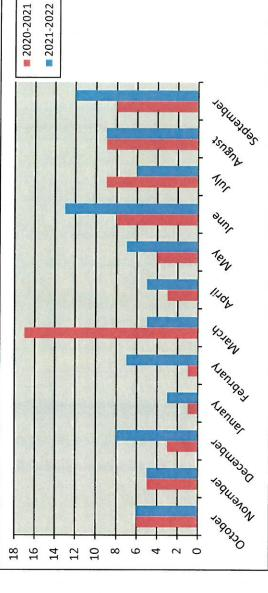
# **Commercial Remodel Permits**

## Calendar Year





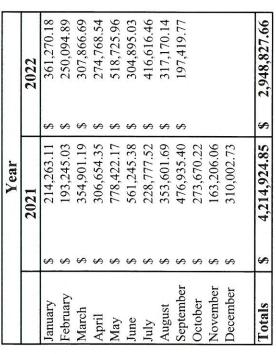
# Commercial Remodel Permits

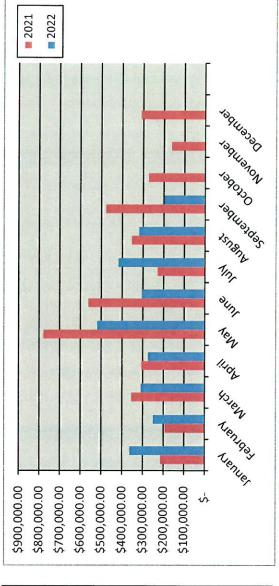


	Year	
	2020-2021	2021-2022
October	9	9
November	5	5
December	3	∞
anuary	-	3
February	-	7
March	17	5
April	3	5
May	4	7
lune	8	13
ſuly	6	9
August	6	6
September	∞	12
Fotals	74	98

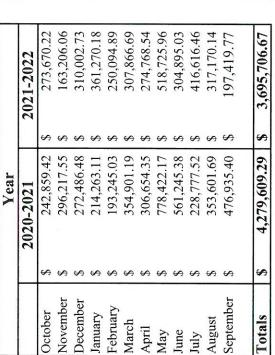
# Total Fees Collected

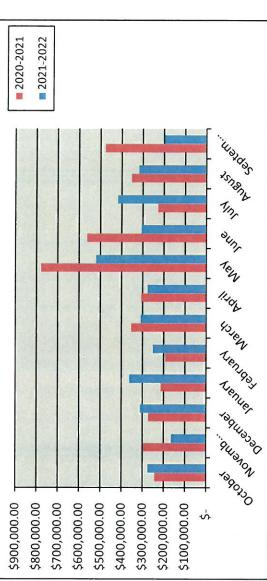
	7
	169
*	>
	2
	5
	7
	PIN
•	C
7	





# Total Fees Collected





City of Rockwall

5:09:37PM

### PERMITS ISSUED

### For the Period 9/1/2022 to 9/30/2022

Permit Number Application Date Issue Date	Permit Type Subtype Status of Permit	Site Address Parcel Number Subdivision Name Plan Number	Valuation	Total Fees Total SQFT	Fees Paid
COM2021-3127 06/21/2021 09/09/2022	Commercial Building Permit Certificate of Occupancy ISSUED	2922 S GOLIAD ST, ROCKWALL, TX 75032		\$76.50 107,000	\$76.50 .oc
Contact Type	Contact Name Business Phone	Contact Address			
Business Owner	RUBEN LUNA/LUIS LAYZA 469-571-4836	2922 S. GOLIAD ST.	Rockwall	TX	75032
Property Owner	RUBEN LUNA	2922 S. GOLIAD ST.	Rockwall	TX	75032
Contractors					
COM2021-3901	Commercial Building Permit			<b>670.50</b>	<b>\$70.50</b>
07/22/2021	Temporary Certificate of Occ	cupancy 1023 E INTERSTATE 30,		\$76.50	\$76.50
09/21/2022	ISSUED	ROCKWALL, 75087		4,800.00	
Contact Type	Contact Name Business Phone	Contact Address			
Business Owner	Spirit Halloween 609-645-3300	6826 Black Horse Pike	Egg Harbor	TowNJ	08234
Property Owner	ShopCore Properties	233 S. Wicker Dr. #4700	Chicago	IL	60606
Manager	Wayne Martin	1023 E Interstate 30	Rockwall	TX	75032
Contractors					
COM2022-1262	Commercial Building Permit				
03/16/2022	Certificate of Occupancy	1541 E INTERSTATE 30,		\$76.50 \$76.5 1,300.00	
09/28/2022	ISSUED	SUITE 140 ROCKWALL, 75087			
Contact Type	Contact Name Business Phone	Contact Address			
Business Owner	Charles Smith 214-212-2307	1541 E INTERSTATE 30, SUITE 1	40 ROCKWALL	TX	75087
Property Owner	DYNACAP HOLDINGS LIMITED, LLC	1541 E. INTERSTATE 30 SUITE 1	40 ROCKWALL	. TX	75087
Contractors					
COM2022-1560	Commercial Building Permit				
03/29/2022	Certificate of Occupancy	5737 HORIZON RD,		\$76.50	\$76.50
09/08/2022	ISSUED	ROCKWALL, TX 75032		1,100.00	55

5:09:37PM

### PERMITS ISSUED

### For the Period 9/1/2022 to 9/30/2022

Permit Number Application Date Issue Date Contact Type	Permit Type Subtype Status of Permit Contact Name	Site Address  Parcel Number  Subdivision Name  Plan Number  Contact Address	Valuation	Total Fees Total SQFT	Fees Paid
	Business Phone				
Business Owner	HEATHER DAWSON 903-456-1189	5737 HORIZON RD.	Rockwall	TX	75032
Property Owner	RIDGE POINTE PROPERTIES	102 S. GOLIAD ST., SUITE 200	Rockwall	TX	75087
Contractors					
COM2022-3980	Commercial Building Permit			276.5 (100)	
06/27/2022	Certificate of Occupancy	3144 HORIZON RD, 220,		\$75.00	\$75.00
09/08/2022	ISSUED	ROCKWALL, TX, 75032		7,028.00	
Contact Type	Contact Name Business Phone	Contact Address			
Business Owner	Texas Health Resources 214-801-9966	612 E Lamar Blvd	Arlington	TX	76011
Property Owner	ROCKWALL REGIONAL HOSPITAL LLP	612 E LAMAR BLVD, S. 100	ARLINGTON	I TX	76011
Contractors					
COM2022-4201	Commercial Building Permit				
07/06/2022	Certificate of Occupancy	2135 RIDGE RD, SUITE		\$76.50	\$76.50
09/26/2022	ISSUED	210, ROCKWALL, TX, 75087		5,307.00	
Contact Type	Contact Name Business Phone	Contact Address			
Business Owner	ROCKWALL DANCE 204699/2077	2135 RIDGE RD STE 210	Rockwall	TX	75087
Property Owner	MFR PROPERTIES LLC	28632 ROADSIDE	Agoura Hills	CA	91301
Contractors					
COM2022-4249	Commercial Building Permit				- 10 - 111
07/07/2022	Temporary Certificate of Occ	upancy 1023 E INTERSTATE 30		\$376.50	\$76.50
09/21/2022	ISSUED			4,800.00	
Contact Type	Contact Name Business Phone	Contact Address			
Business Owner	Janet Mlynski 214-287-2595	6826 Black Horse Pike	Egg Harbor T	Ow <b>iN</b> J	08234
Property Owner	ShopCore Properties	1065 E Southlake	Southlake	тх <b>15</b>	76092 <b>56</b>

City of Rockwall

Page 3

5:09:37PM

### PERMITS ISSUED

For the Period 9/1/2022 to 9/30/2022

Permit Number Application Date Issue Date Contractors	Permit Type Subtype Status of Permit	Site Address Parcel Number Subdivision Name Plan Number	Valuation	Total Fees Total SQFT	Fees Paid
COM2022-4884	Commercial Building Permit				AC 1 18 1 1 1 1 1 1 1 1 1 1 1 1 1 1 1 1 1
08/04/2022	Certificate of Occupancy	110 S GOLIAD ST		\$76.50	\$76.50
09/09/2022	ISSUED			1,200.00	)
Contact Type	Contact Name Business Phone	Contact Address			
Business Owner	JEFF MONTONEY 972-974-8606	110 S GOLIAD ST	ROCKWALL	TX	75087
Property Owner	JAMES PRESTON PRUITT	C/O RIDGE POINTE PROPERTY MANAGMENET	Rockwall	TX	75087
Contractors				Sang L.	
COM2022-5079	Commercial Building Permit				
08/12/2022	Certificate of Occupancy	2005 INDUSTRIAL BLVD,		\$75.00	\$75.00
09/15/2022	ISSUED	A, ROCKWALL, TX, 75087		7,500.00	)
Contact Type	Contact Name Business Phone	Contact Address			
Business Owner	Clint Edens 817-915-3608	2005 Industrial Blvd A	Rockwall	TX	75087
Property Owner	Rockwall Steel	PO Box 159	Rockwall	TX	75087
Contractors					
Contractors COM2022-5257	Commercial Building Permit				
	Commercial Building Permit Certificate of Occupancy	2927 Ridge Rd 105,		\$75.00	\$75.00
COM2022-5257	3 <del>.</del>	2927 Ridge Rd 105, Rockwall, TX 75032			
COM2022-5257 08/19/2022	Certificate of Occupancy			\$75.00	
COM2022-5257 08/19/2022 09/16/2022	Certificate of Occupancy ISSUED  Contact Name	Rockwall, TX 75032	CINCINNATI	\$75.00 1,682.00	
COM2022-5257 08/19/2022 09/16/2022 Contact Type	Certificate of Occupancy ISSUED  Contact Name Business Phone	Rockwall, TX 75032	CINCINNATI	\$75.00 1,682.00	
COM2022-5257 08/19/2022 09/16/2022 Contact Type	Certificate of Occupancy ISSUED  Contact Name Business Phone  REGENCY, CENTERS LP	Rockwall, TX 75032  Contact Address		\$75.00 1,682.00 OH	45202

### PERMITS ISSUED

5:09:37PM

11

### For the Period 9/1/2022 to 9/30/2022

Permit Number Application Date Issue Date	Permit Type Subtype Status of Permit	Site Address Parcel Number Subdivision Name Plan Number	Valuation	Total Fees Total SQFT	Fees Paid
COM2022-5515	Commercial Building Permit			2000	
08/31/2022	Certificate of Occupancy	1409 S GOLIAD ST,		\$75.00	\$75.00
09/13/2022	ISSUED	ROCKWALL, TX 75087		450.00	
Contact Type	Contact Name Business Phone	Contact Address			
Business Owner	Alissa Hatcher 469-769-8062	1409 S Goliad	Rockwall	TX	75087
Property Owner	Legacy 316	519 E Interstate 30	Rockwall	TX	75087
Inspection Report	C Mike Hatcher				
Contractors					

**Total Valuation:** 

Total Fees: \$1,135.50

Total Fees Paid: \$835.50

### Rockwall Police Department Monthly Activity Report

September-2022

ACTIVITY	CURRENT MONTH	PREVIOUS MONTH	YTD	YTD	YTD %	
	SEPTEMBER	AUGUST	2022	2021	CHANGE	
PART 1 OFFENSES						
Homicide / Manslaughter	0	0	0	0	0.00%	
Sexual Assault	1	0	11	15	-26.67%	
Robbery	3	2	12	3	300.00%	
Aggravated Assault	2	4	24	24	0.00%	
Burglary	1	2	26	26	0.00%	
Larceny	72	48	531	448	18.53%	
Motor Vehicle Theft	10	5	46	42	9.52%	
TOTAL PART I	89	61	650	558	16.49%	
TOTAL PART II	106	117	1136	1126	0.89%	
TOTAL OFFENSES	195	178	1786	1684	6.06%	
	A	ADDITIONAL S	TATISTICS	ı		
FAMILY VIOLENCE	9	8	71	93	-23.66%	
D.W.I.	7	14	131	150	-12.67%	
		ARRES	TS			
FELONY	23	22	218	200	9.00%	
MISDEMEANOR	46	56	491	425	15.53%	
WARRANT ARREST	5	8	63	75	-16.00%	
JUVENILE	1	4	60	27	122.22%	
TOTAL ARRESTS	75	90	832	727	14.44%	
		DISPAT	ГСН			
CALLS FOR SERVICE	2101	1948	17931	18575	-3.47%	
		ACCIDE	NTS			
INJURY	2	3	33	41	-19.51%	
NON-INJURY	83	72	668	643	3.89%	
FATALITY	0	0	2	1	100.00%	
TOTAL	85	75	703	685	2.63%	
		FALSE AL	ARMS			
RESIDENT ALARMS	51	39	408	386	5.70%	
BUSINESS ALARMS	171	182	1432	1232	16.23%	
TOTAL FALSE ALARMS	222	221	1840	1618	13.72%	
Estimated Lost Hours	146.52	145.86	1214.4	1067.88	13.72%	
<b>Estimated Cost</b>	\$3,485.40	\$3,469.70	\$28,888.00	\$25,402.60	13.72%	

### ROCKWALL NARCOTICS UNIT

Number of Cases	0
Arrests	0
Arrest Warrants	1
Search Warrants	2
	Seized
Methamphetamine	56 grams

### **Rockwall Police Department**

### **Dispatch and Response Times**

September 2022

### **Police Department**

Average Response Time

Priority 1 Number of Calls 159

Call to Dispatch 0:01:07
Call to Arrival 0:13:32
% over 7 minutes 29%

Average Response Time

Priority 2 Number of Calls 740

Call to Dispatch 0:02:39
Call to Arrival 0:10:53
% over 7 minutes 25%

**Average Response Time** 

Priority 3 Number of Calls 61

Call to Dispatch 0:02:07
Call to Arrival 0:09:59
% over 7 minutes 44%

### Average dispatch response time goals are as follows:

Priority 1: 1 Minute

Priority 2: 1 Minute, 30 Seconds

Priority 3: 3 Minutes





## Monthly Report September 2022





## SENIOR HEALTH FAIR 250 ATTENDEES

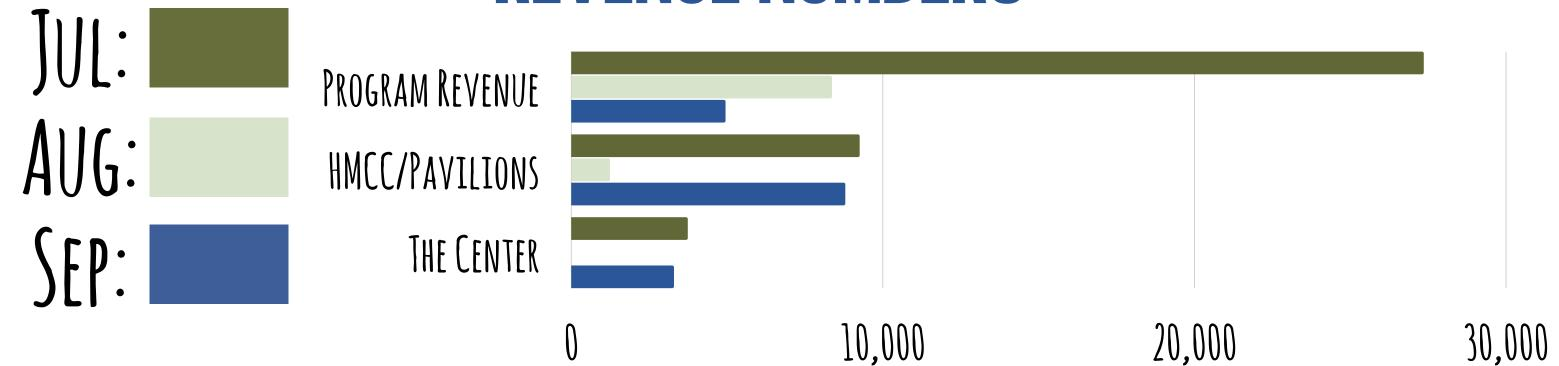




## SENIOR LUNCHEON 60 ATTFNDFFS




### REVENUE NUMBERS




### Upcoming:

Fishing Derby	Nov. 5 - Harry Myers Park
Outdoor Family Campout	Nov. 12-13 - Pettinger Nature Preserve
Christmas Tree Lighting	Dec. 3 - City Hall


### PARKS PROJECT UPDATE-SEPTEMBER 2022




HARRY MYERS PICKLEBALL COURT ARTIFICIAL TURF INSTALLATION



URBAN FORESTRY PROGRAM AT
THE HARBOR



SOD INSTALLATION AT THE PARK AT HICKORY RIDGE



HICKORY RIDGE COMPUTER CONTROLLER INSTALLATION

### Other Projects

AS COLDERS TEMPERATURES APPROACH, CREWS WILL BE CONTINUING WITH OUR CITY WIDE URBAN FORESTRY PROGRAM

### **Sales Tax Collections - Rolling 36 Months**

	<b>General Fund</b>	TIF
	Sales Tax	Sales Tax
Oct-19	1,565,868	24,818
Nov-19	1,730,541	21,787
Dec-19	1,547,746	23,781
Jan-20	1,365,040	26,330
Feb-20	2,273,520	27,472
Mar-20	1,458,193	19,955
Apr-20	1,292,639	15,829
May-20	1,605,986	17,538
Jun-20	1,345,598	5,881
Jul-20	1,376,026	13,529
Aug-20	1,979,539	17,706
Sep-20	1,573,352	12,179
Oct-20	1,558,570	14,888
Nov-20	1,989,955	15,299
Dec-20	1,634,280	14,994
Jan-21	1,718,364	13,341
Feb-21	2,244,778	14,935
Mar-21	1,521,031	12,738
Apr-21	1,952,165	10,954
May-21	2,651,412	18,252
Jun-21	2,080,645	27,773
Jul-21	1,877,982	22,940
Aug-21	1,930,521	24,860
Sep-21	1,882,276	27,803
Oct-21	1,860,016	19,744

2,317,862

1,963,345

2,040,002

2,664,185

1,786,902

1,633,850

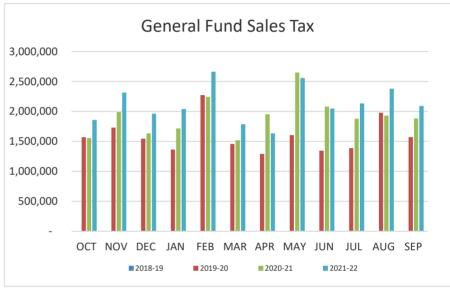
2,559,349

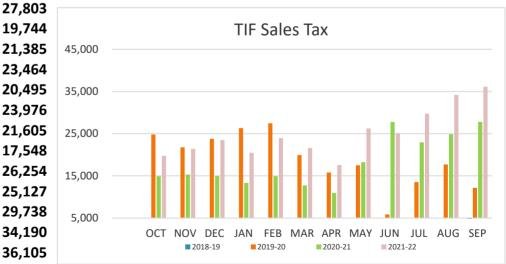
2,050,066

2,135,457

2,381,510

2,092,217





### Notes:

Nov-21

Dec-21

Jan-22

Feb-22

Mar-22

Apr-22

May-22

Jun-22

Jul-22

Aug-22

Aug-22

75% of total sales tax collected is deposited to the General Fund each month

Comptroller tracks sales tax generated in the TIF and reports it monthly

75% of TIF sales tax (city share) is pledged to the TIF

### **Monthly Water Consumption - Rolling 27 Months**

	<b>Total Gallons</b>	<b>Daily Average</b>	<b>Maximum Day</b>
Jul-20	511,667,880	16,505,415	20,073,454
Aug-20	590,693,550	19,054,630	22,031,522
Sep-20	363,112,688	12,103,756	14,870,959
Oct-20	397,801,934	12,832,320	15,751,199
Nov-20	295,091,494	9,836,383	11,452,738
Dec-20	179,571,968	7,371,629	8,653,526
Jan-21	157,800,928	6,718,182	7,179,987
Feb-21	199,821,312	8,288,901	17,044,360
Mar-21	230,130,315	7,423,560	9,739,996
Apr-21	289,545,756	9,651,525	12,683,656
May-21	247,421,005	7,981,324	10,400,411
Jun-21	342,904,230	11,430,141	16,988,604
Jul-21	446,687,809	14,409,284	17,918,524
Aug-21	486,443,590	15,691,730	18,928,160
Sep-21	377,898,464	17,173,544	19,016,086
Oct-21	293,280,384	11,880,576	15,338,545
Nov-21	280,398,508	9,346,618	12,584,820
Dec-21	262,730,021	8,475,163	10,313,293
Jan-22	245,557,172	7,921,199	10,742,941
Feb-22	211,955,941	7,569,855	10,394,759
Mar-22	256,035,618	8,529,214	10,544,988
Apr-22	281,707,217	9,390,241	11,718,730
May-22	356,050,664	11,485,506	15,634,756
Jun-22	496,374,560	16,545,820	21,414,344
Jul-22	679,705,160	21,925,974	24,474,168
Aug-22	534,145,350	17,230,494	23,206,750
Sep-22	434,247,536	14,474,915	17,617,728

Source: SCADA Monthly Reports generated at the Water Pump Stations

